

Environmental Unit Department of Road Transport

## HERITAGE SURVEY OF THE RIVER MURRAY

ŧ

į

ł



HERITAGE INVESTIGATIONS

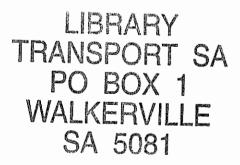
HERITAGE SURVEY OF THE MURRAY RIVER

(REGION 5 - SOUTH AUSTRALIA)

PART TWO

10. C.T. RENMARK

ITEM IDENTIFICATION SHEETS

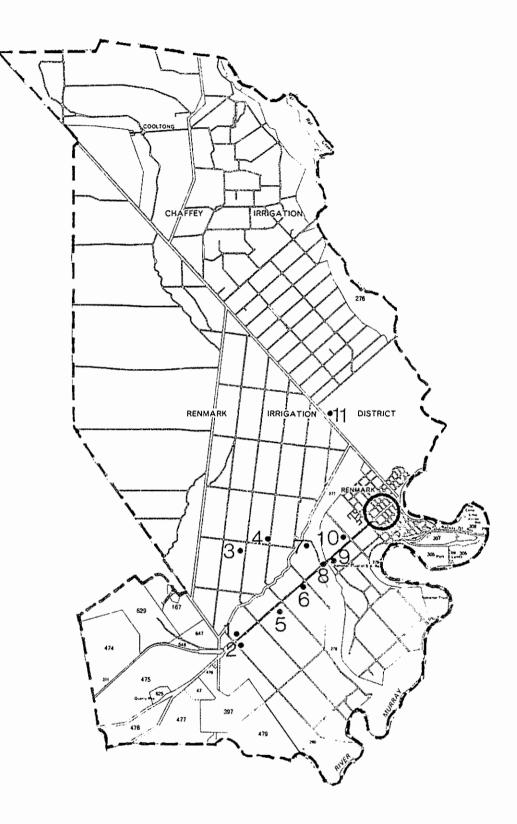


Prepared for the Heritage Conservation Branch of the Department of Environment and Planning by John Dallwitz and Susan Marsden of Heritage Investigations, assisted by Peter Donovan of Donovan and Associates. Adelaide 1984.

Funded under the National Estate Financial Assistance Programme.

## CORPORATION OF THE TOWN OF RENMARK

ITEM NO.	ITEM	SOURCE	58.5	SERIOD	CURRENT STATUS	RECOMMEND- ATION
1	House (Price)	#		1905-40		В
2	"The Cedars"	Ħ		1351-1905		В
3	"The Anchorage"	#	· ·	1881-1905		в
4	Cottage (Hollingdrake)	#	<b>.</b>	1881-1905		A
5	"Bangalore"	#	· · · ·	1331-1905	NT	A
			4 4	a an		
6	House (Hollingdrake)	#		1881-1905		A
7	Angoves Winery	#	÷.3	1926-40		А
8	Road Bridge	#	····	1941-present	IE	А
9	Renmano Winery	#	4.3	1906-40	NT	A
10	"Olivewood"	#		1881-1905	NT,NE SHR	A
11	Former Renmark High School	#	· · · ·	1906-40	NT	В



HERITAGE SURVEY REGION 5	
D.C. boundary Refer to town map Scale 1:100,000 Heritage Investigations 1984	

## CORPORATION OF THE TOWN OF RENMARK

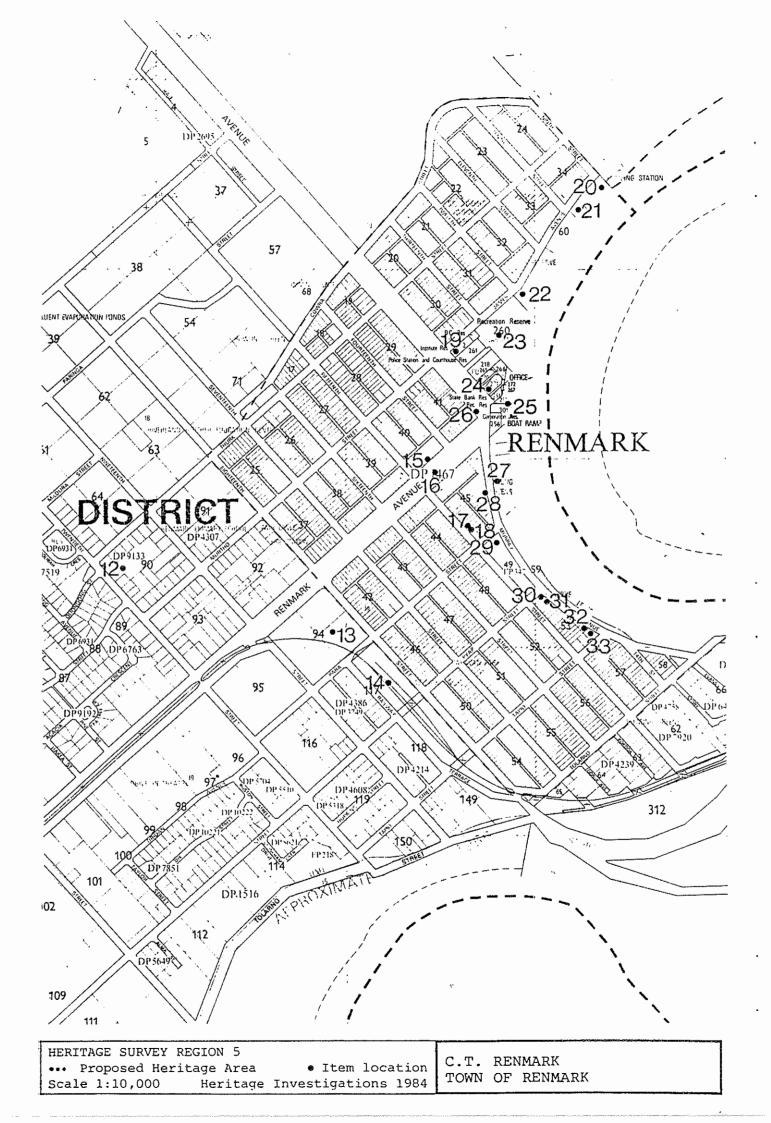
TOWN OF RENMARK

ITEM NO.	ITEM	SOURCE	SUBJECT	PERIOD	CURRENT STATUS	RECOMMEND- ATION
12	Former Hospital	#	2.3	1906-40		В
13	Water Tower	#	4.9	1906-40		В
14	Renmark Railway Station	JH	4.7	1906-40		В
15	House (Kuhlmann)	#	2.2	1906-40		В
16	Wine Press	#	4.3	1906-40	NT	В
17	House (130 Fifteenth St.)	#	2.2	1881-1905		В
18	House (126 Fifteenth St.)	#	2.2	1906-40		В
19	Renmark Soldiers Memorial Hall	#	2.6	1906-40		А
20	Pumping Plant	#	4.9	1906-40	NT	A
21	Town Water Supply Depot	JH	4.9	1906-40		В
22	St. Augustines Anglican Church	#	2.5	1906-40	NT	A
23	Renmark Citizens Bandstand	#	2.7	1906-40		В
24	Renmark Municipal Offices	#	3.3	1941-present	NT	В
25	Wharf Site	#	4.7	1881-1905	NT,IE	В
26	Pepper Trees	JH	1.4	1881-1905		В
27	Renmark Club	JH	2.4	1906-40		В
28	Renmark Irrigation Trust Office and Pump	#	2.1 4.6 4.9 4.10	1881-1905	NE,NT SHR	A
29	Renmark Hotel	#	4.6 2.4	1881-1905 1906-40	NT	A
30	House (73 Murray Ave.)	JH	2.2	1906-40		В
31	House (65 Murray Ave.)	JH	2.2	1906-40		В
32	House (47 Murray Ave.)	#	2.2	1906-40	NT	В
33	House (41 Murray Ave.)	#	2.2	1906-40	NT	В

.


JH : John Hollingdrake

,



South Australian	Australian ITEM IDENTIFICATION SHEET	HERITAGE SURVEY REGION 5 Item Ref. No. 4
Heritage Act 1978-80	ITEM NAME: Cottage (Hollingdrake)	Office Use ITEM No. DOCKET No.
Renmark distri have survived pug and pine, as the more su them (due in p massive 1956 f The house was the landowner) bought by Arth cement rendere depression. T verandah is en	ly known surviving pise cottage in the ct and appears to be one of very few to along the length of the River Murray. Yet pise, wood and iron cottages were as common bstantial stone houses which have outlasted art to the effects of floods such as the	LOCATION Address Kulkyne St. Town Renmark West Postcode Section Hundred County L.G.A. Renmark S.H.P. Region 5 A.M.G. Ref. 7029-IV 54 47350 621750 SUBJECT 2.2 4.10
		PERIOD State Study Area 1881-1905
REFERENCES		TYPE OF ITEM LAND Natural feature Historical site Historical Gdn. BUILDING X STRUCTURE PHYSICAL CONDITION
Verbal Mr Archival photogr PHOTOGRAPH Direction of vie	Film No. 763 Negative No. 11	STATUS Reg. of State Her. Items Reg. Interim L Nominated National Estate Reg. Proposed L National Trust CL RL File Other
		RECOMMENDATION (A) State X (B) Local PREPARED BY HERITAGE INVESTIGATIONS Date: 1983


İ



South Australian	HERITAGE SURVEY ITEM IDENTIFICATION SHEET	HERITAGE SURVEY REGION 5 Item Ref. No. <sup>5</sup>
Heritage Act 1978-80	ITEM NAME: "Bangalore" . Former or other "Walteela"	Office Use ITEM No. DOCKET No.
born, although " Universit from Canada, t glowing tales Colonel C.M.R. one of these. and purchased "Bangalore" (w original secti construction i and built by t afterwards, c. "did a moonlig The pine log s by side. The original woode The additional section were b one was the Co also built abo	inal settlers were predominantly English- drawn from all parts of the Empire y men, teaplanters from India, cosmopolitans he States, Burmah, Africa", drawn by the of the Chaffey's Red Book. Morant, following service in India, was He arrived without his family in 1890 this house then called "Walteela", renamed here the Colonel had been stationed). The on of the house is of native pine log dentical to Charles Chaffey's "Olivewood", he same carpenter, Matulick, immediately 1887. It was built for a Frenchman who	LOCATION Address 26th Stand Renmark Ave., Town Renmark South Postcode Section BL A No. 275 Hundred Renmark County L.G.A. Renmark S.H.P. Region 5 A.M.G. Ref. 7029-IV 54 47380 621560 SUBJECT 1.4 2.1 2.2 4.1 4.10 PERIOD State Study Area 1881-1905
(as corrected	South Australia, vol. 2, p.939 by Miss Morant & Mrs. Loveday) 2670; <u>Register</u> 30/1/06 (SAA 978) (quote)	TYPE OF ITEM LAND Natural feature Historical site Historical Gdn. BUILDING STRUCTURE PHYSICAL CONDITION
	Morant (owner), Mrs. E. Loveday, 1983 aphs <u>Cyclopedia</u> (1909); at "Olivewood"Museum Film No. 763 Negative No. 7 w to SW	STATUS Reg. of State Her. Items Reg. Interim L Nominated National Estate Reg. Proposed L National Trust CL X RL File Other RECOMMENDATION (A) State X (B) Local PREPARED BY HERITAGE INVESTIGATIONS Date: 1983

ł

South	HERITAGE SURVEY	PROJECT HERITAGE SURVEY REGION 5
Australian Heritage	ITEM IDENTIFICATION SHEET	Item Ref. No. 5(a)
Act 1978-80	ITEM NAME: "Bangalore" . Former or other	Office Use ITEM No. DOCKET No.
Indian air. Additional room attached by a w room. The property is 30 acres, run b retains most of irrigation chan household well Johnson pump. Photographs own the 100 acre b it is now, with The Colonel was Trust, 1894-189	TCANCE le building a distinctly colonial Anglo- ms of weatherboard adjacent to the house and walkway were the kitchen and housekeeper's s still an important fruit-growing block of by a grand-daughter of the Colonel. It f its original gardens, the drying green, oper nuels lined with the old olive trees, and the and windmill with its later 1910 Fuller & ned by Miss Morant show panoramic views of lock and the house buried in greenery as h its vine-covered archway and croquet lawns. s first Chairman of the Renmark Irrigation 97. He was joined by two sons, one of whom over the property when the Colonel died in	LOCATION Address Town Postcode Section Hundred County L.G.A. Renmark S.H.P. Region 5 A.M.G. Ref. SUBJECT PERIOD State Study Area
REFERENCES		TYPE OF ITEM LAND Natural feature Historical site Historical Gdn. BUILDING STRUCTURE PHYSICAL CONDITION
Archival photograph PHOTOGRAPH Direction of vie	Film No. 763 Negative No. 2	STATUS Reg. of State Her. Items Reg. Interim L Nominated National Estate Reg. Proposed L National Trust CL RL File Other RECOMMENDATION (A) State (B) Local PREPARED BY



South	HERITAGE SURVEY	HERITAGE SURVEY REGION 5
Australian Heritage	ITEM IDENTIFICATION SHEET	Item Ref. No. 6
Act 1978-80	ITEM NAME: House . Former or other	Office Use ITEM NO. DOCKET NO.
of Renmark (b) Irrigation Set bought the tin in Port Adela: Renmark. Holl while the hous Its appearance house still se	Hollingdrake was one of the pioneer settlers lockers). He arrived soon after the ttlement was established, in 1889. He mber pre-fabricated sections of his house ide and had them transported by river to lingdrake and his family lived in a tent se was assembled on site that same year. e now is that of a typical timber settler's at on its fruit block beside the Sturt other similar houses from that era appear	LOCATION Address Sturt Highway Town Renmark South Postcode Section Hundred County L.G.A. Renmark S.H.P. Region 5 A.M.G. Ref. 7029-IV 54 47430 621620 SUBJECT 2.2
	· ·	4.10
		PERIOD State
		Study Area 1881-1905
REFERENCES	John Hollingdrake (grandson of original	TYPE OF ITEM LAND Natural feature Historical site Historical Gdn. BUILDING X STRUCTURE PHYSICAL CONDITION
Archival photogr PHOTOGRAPH Direction of vie	Film No. 762 Negative No. 14	STATUS Reg. of State Her. Items Reg. Interim L Nominated National Estate Reg. Proposed L National Trust CL RL File Other
		RECOMMENDATION (A) State X (B) Local PREPARED BY HERITAGE INVESTIGATIONS Date: 1983

•

.

	South Australian	HERITAGE SURVEY	HERITAGE SURVEY REGION 5 Item Ref. No. 7
	Heritage Act 1978-80	ITEM NAME: Angove's Winery	Office Use ITEM No. DOCKET No.
established in brothers, who Angove. "A ce commenced in 1 distilling in in South Austr As the settlem regarded in 19 recognised as history of Vit Australia." A		ICANCE llery and processing house at Renmark was 1910 by Thomas Carlyon Angove and two were sons of the founder of Angove's, Dr. W.T llar was built, stills erected and crushing 911. The first venture in winemaking and the irrigation areas along the Murray River alia had begun." ent expanded so did Angove's. "What was 10 as a venture fraught with risk was now the beginning of a new chapter in the iculture, Winemaking and Distilling in fter World War II the establishment at the centre of the Company's operations.	LOCATION Address Bookmark Ave. Town Renmark West Postcode Section Hundred County L.G.A. Renmark S.H.P. Region 5 A.M.G. Ref. 7029-IV 54 47440 621740 SUBJECT 4.3
		LIBRARY TRANSPORT SA PO BOX 1 WALKERVILLE SA 5081	PERIOD State Study Area 1906-1940
	Coleman, <u>Golde</u> Verbal	n Dozen of Wine, 1971", p.5 (quotes) n heritage, pp 39, 41	TYPE OF ITEM LAND Natural feature Historical site Historical Gdn. BUILDING X STRUCTURE X PHYSICAL CONDITION
	Archival photogr PHOTOGRAPH Direction of vie	Film No. Negative No.	STATUS Reg. of State Her. Items Reg. Interim L Nominated National Estate Reg. Proposed L National Trust CL RL File Other
IIS/D4/25.11.81		·	RECOMMENDATION (A) State X (B) Local PREPARED BY HERITAGE INVESTIGATIONS Date: 1983

•

İ

South	HERITAGE SURVEY	PROJECT HERITAGE SURVEY REGION 5
Australian Heritage	ITEM IDENTIFICATION SHEET	Item Ref. No. <sup>8</sup>
Act 1978-80	ITEM NAME: Road Bridge Former or other Renmark Distillery Bridge	Office Use ITEM No. DOCKET No.
This was construct Highways in 1960 106 metr The brick the Renn first t	SIGNIFICANCE as the first prestressed concrete bridge cted in South Australia. It was designed by the s Department in 1958 and built for the Department by A.W. Baulderstone Pty. Ltd. Its dimensions are ces by 7.3 metres with 6 spans of 15 metres. Age crosses Salt Creek on the Sturt Highway near mano Distillery. It is the third on the site, the imber bridge having been replaced in 1933 by a hd timber bridge.	LOCATION Address Renmark Ave. Town Renmark Postcode Section 277 Hundred County Hamley L.G.A. Renmark S.H.P. Region 5 A.M.G. Ref. 7029-IV 54 47490 621690 SUBJECT 4.7 4.10
		PERIOD State Study Area 1941-present
	ghways Dept. 1116 tion of Engineers	TYPE OF ITEM LAND Natural feature Historical site Historical Gdn. BUILDING STRUCTURE PHYSICAL CONDITION
Verbal Archival p	photographs	
PHOTOGRAPH Direction		STATUS Reg. of State Her. Items Reg. Interim L Nominated National Estate Reg. Proposed L National Trust CL RL File Other S.A. Highways Dept. Institution of Engineers
ad/gill		RECOMMENDATION (A) State (B) Local PREPARED BY HERITAGE INVESTIGATIONS Date: 1983

South Australi	.an	HERITAGE SURVEY	HERITAGE SURVEY REGION 5 Item Ref. No. 9
Heritage Act 1978-80		ITEM NAME: Renmano Winery Former or other Chateau Tanunda Distillery Renmark Growers' Distillery	Office Use ITEM No.
and Cha the Mun grapes identia Renmari The his note be Renmari in 1914 Renmari Renmari Winery it was	o distil ateau Ta rray in grown f fied wit k's subs story of ecause i k's grow 4/15 and k Grower k grape in Aust used fo	ICANCE leries established at Renmark by Angove's nunda in 1910 and 1914 were the first along South Australia, pioneering wine-making from rom River Murray irrigation. Both were h the striving of the young settlement and equent prosperity. the Chateau Tanunda distillery is also of t reflected the co-operative efforts of ers. The distillery was built as a winery operated until 1916 when it became the s' Distillery. It was then that 130 growers registered the first co-operative ralia, and bought the distillery. At first r grapes not suitable for dried fruit, but ge wines were being made and by 1925 exported	Section Hundred County L.G.A. Renmark S.H.P. Region 5 A.M.G. Ref. 7029-IV 54 47510 621690 SUBJECT 4.3
distil	lery is	reestone front of the Chateau Tanunda preserved, and the manager's residence, buil (shown in photo).	t PERIOD State Study Area 1906-1940
	al Trust	, 1902 , <u>Golden heritage, a story of Renmark</u> pp 40, 41	TYPE OF ITEM LAND Natural feature Historical site Historical Gdn. BUILDING STRUCTURE PHYSICAL CONDITION
Verbal Archival PHOTOGRA Directio	PH	Film No. 762 Negative No. 12	STATUS Reg. of State Her. Items Reg. Interim L. Nominated National Estate Reg. Proposed L. National Trust CL RL File X Other
IIS/D4/			RECOMMENDATION (A) State X (B) Local PREPARED BY HERITAGE INVESTIGATIONS Date: 1983

South	HERITAGE SURVEY	PROJECT HERITAGE SURVEY REGION 5
Australian Heritage	ITEM IDENTIFICATION SHEET	Item Ref. No. <sup>10</sup>
Act 1978-80	ITEM NAME: "Olivewood" .	Office Use ITEM No.
	Former or other "Olivewood" National Trust Museum	DOCKET NO.
HERITAGE SIGNIF	ICANCE	LOCATION Address Renmark Ave.
form of constr also because o Renmark Irriga founded Austra Murray at Renm Charles, admin "Olivewood" wa 1887, by Matul	a homestead distinctive both because of its uction, which is of native pine logs and f its associations with the founders of the tion Settlement. George and William Chaffey lia's first irrigation settlements on the ark and at Mildura, with a younger brother, istering the Renmark estates. s built the year Renmark was started, in ick, a ship's carpenter who had come out with This was Charles and Mrs. Chaffey's home	Town Renmark Postcode Section Hundred County L.G.A. Renmark S.H.P. Region 5 A.M.G. Ref. 7029-IV 54 47550 621760
until 1900, an	d an estate on which were planted olives (in and palms, many of those trees surviving	SUBJECT 1.4 2.1 4.1 4.10
		PERIOD State
		Study Area 1881-1905
Heritage Conse	1896 1den heritage, pp 15-16 rvation Branch file no. 7029-10281 "Olivewood" Museum	TYPE OF ITEM LAND Natural feature Historical site Historical Gdn. BUILDING X STRUCTURE PHYSICAL CONDITION
Verbal Archival photog		
PHOTOGRAPH Direction of vie	Film No. 761 Negative No. 2 ew to NW	STATUS Reg. of State Her. Items Reg. X Interim L Nominated National Estate Reg. X Proposed L National Trust CL X RL File Other
		RECOMMENDATION (A) State X (B) Local
		PREPARED BY HERITAGE INVESTIGATIONS
Construction of the second second	and the second second second second second second second second second second second second second second second	Date: 1983

	South Australian	Australian ITEM IDENTIFICATION SHEET	HERITAGE SURVEY REGION 5 Item Ref. No. 19
	Heritage Act 1978-80	ITEM NAME: Renmark Soldiers' Memorial Hall Former or other	Office Use ITEM No. DOCKET No.
	<pre>was built in 19 a simple brick along the side Mr. H. Showell relatively few and as the sett prosper the bui was an appropri The foundation laid by General King on 16th Ma Soldiers' Memor who had served supported by th</pre>	Storey section was the Institute, which 08. This was a plain stone building with arch over the front doors, and windows walls. The foundation stone was laid by in 1908. At the time there were still stone buildings in the town of Renmark lement as a whole was just beginning to lding of a substantial stone Institute ate reflection of community aspirations. stone for the front two storey section was Sir W.R. Birdwood A.D.C. General to the rch, 1920. It is a stone and stucco ial commemorating the 600 men and women in World War I. No doubt it was also e 200 new soldier settlers who took up istrict after 1918.	LOCATION Address Ral Ral Ave. Town Renmark Postcode Section Hundred County L.G.A. Renmark S.H.P. Region 5 A.M.G. Ref. 7029-IV 54 47680 621880 SUBJECT 2.6 PERIOD State Study Area 1906-1940
	Coleman, <u>Golden</u>	e; photos (see below) heritage, p. 53	TYPE OF ITEM LAND Natural feature Historical site Historical Gdn. BUILDING X STRUCTURE PHYSICAL CONDITION
T8.LL.C2/PU/SLL	Verbal Archival photogr PHOTOGRAPH Direction of vie		STATUS Reg. of State Her. Items Reg. Interim L Nominated National Estate Reg. Proposed L National Trust CL RL File Other RECOMMENDATION (A) State (A) (B) Local PREPARED BY HERITAGE INVESTIGATIONS Date: 1983

¢

	South Australian	HERITAGE SURVEY	HERITAGE SURVEY REGION 5
	Heritage Act 1978-80	ITEM IDENTIFICATION SHEET ITEM NAME: Pumping Plant . Former or other	Item Ref. No. 20 Office Use ITEM No. DOCKET No.
	HERITAGE SIGNIF	LOCATION Address James Ave.	
	"This pumping plant was one of the first electrically driven units installed by the Renmark Irrigation Trust in 1933 to replace the Chaffey Bros. original steam pumps. It became redundant after the commissioning of the Trust's main pumping station in December, 1972." "Unveiled as an historical monument on 31st August 1973 by Mr. J.M. Pethick a member of the Trust 1933-1948." There are two separate large pieces set in concrete on a reserve by the river. This is no. 1 pump (the present pumping station is situated alongside and the start of the 34 foot pumping channel - now filled in and an embankment -		Town Renmark Postcode Section Hundred County L.G.A. Renmark S.H.P. Region 5 A.M.G. Ref. 7029-I 54 47720 621920 SUBJECT 4.9
	runs inland f	com here.)	4.9
			PERIOD State
			Study Area 1906-1940
	REFERENCES National Trus	TYPE OF ITEM LAND Natural feature Historical site Historical Gdn. BUILDING STRUCTURE X PHYSICAL CONDITION	
	Verbal Archival photog	aphs	
IIS/D4/25.11.81	PHOTOGRAPH Direction of vie	Film No. 762 Negative No. 7	STATUS Reg. of State Her. Items Reg. Interim L Nominated I National Estate Reg. Proposed L National Trust CL RL X File O Other
			RECOMMENDATION (A) State X (B) Local PREPARED BY
			HERITAGE INVESTIGATIONS Date: 1983

South Australian Heritage Act 1978-80	HERITAGE SURVEY ITEM IDENTIFICATION SHEET	HERITAGE SURVEY REGION 5 Item Ref. No. 22
	ITEM NAME: St. Augustine's Anglican ` Former or other Church	Office Use ITEM No. DOCKET No.
HERITAGE SIGNIFT The activities started with t St. Augustine' the firm of En was extended i built in Renma predominantly unfinished app buildings was including the the comment th Congregational	LOCATION Address James Avenue Town Renmark Postcode Section Hundred County L.G.A. Renmark S.H.P. Region 5 A.M.G. Ref. 7029-IV 54 47690 621890 SUBJECT 2.5	
unpretentious offices." The architect for the 1957 extension was B.R. Claridge.		
• .		PERIOD State
		Study Area . 1906-1940
Upper Murray .	lopment in the South Australian	TYPE OF ITEM LAND Natural feature Historical site Historical Gdn. BUILDING STRUCTURE PHYSICAL CONDITION
Verbal Archival photogr		
PHOTOGRAPH Direction of vie	Film No. 762 Negative No. 6	STATUS Reg. of State Her. Items Reg. Interim L Nominated National Estate Reg. Proposed L National Trust CL X RL File Other
		RECOMMENDATION (A) State X (B) Local PREPARED BY
		HERITAGE INVESTIGATIONS Date: <sup>1983</sup>

İ

	South	HERITAGE SURVEY	PROJECT HERITAGE SURVEY REGION 5
~~~	Australian Heritage	ITEM IDENTIFICATION SHEET	Item Ref. No. 28
	Act 1978-80	ITEM NAME: Renmark Irrigation Trust • Office and Pump Former or other	Office Use ITEM No. DOCKET No.
	designed by th founded the Re thus one of th Renmark. The style develope of tropical co When the Chaff bank crash and transferred to created by Act has since admi area (the town An irrigation	office building was constructed for and e Chaffey brothers shortly after they nmark Irrigation Settlement, c.1888. It is e earliest buildings erected in the town of architecture is an excellent example of the d to deal with the hot summers, reminiscent lonial architecture. eys' company failed, due principally to the depression of 1893, their rights were the Renmark Irrigation Trust, which was of Parliament in the same year. The Trust nistered the whole irrigation settlement has a separate corporation) from this office. pump, made by Tangyes of Birmingham to George ifications and installed 1890-92, now stands	4.9 4.10 PERIOD State
Na Co He 70	Coleman, <u>Golde</u> Heritage Conse 7029-10290 Verbal	1895; 1897 (pump) n heritage, pp 15, 19, 21 rvation Branch file no. 7029-10289;	Study Area 1881-1905 TYPE OF ITEM LAND Natural feature Historical site Historical Gdn. BUILDING STRUCTURE PHYSICAL CONDITION
IIS/D4/25.11.81	Archival photogr PHOTOGRAPH Direction of vie	Film No. 761 Negative No. 8	STATUS Reg. of State Her. Items Reg. Interim L Nominated National Estate Reg. Proposed L National Trust CL I RL File Other RECOMMENDATION (A) State (B) Local
			PREPARED BY HERITAGE INVESTIGATIONS Date: <sup>1983</sup>

tem Ref. No. 29
ffice Use TEM No. OCKET No.
OCATION ddress Murray Avenue own Renmark ostcode ection undred ounty .G.A. Renmark .H.P. Region 5 .M.G. Ref. 7029-IV 54 47690 621830 UBJECT 4.6 2.4 ERIOD tate tudy Area 1881-1905; 1906-1940
YPE OF ITEM AND Natural feature Historical site Historical Gdn. UILDING X IRUCTURE HYSICAL CONDITION
IATUS         eg. of State Her. Items         Reg. Interim L         Nominated         ational Estate         Reg. Proposed L         ational Trust         CL       RL         File         X         ther         ECOMMENDATION         ) State       (B) Local         REPARED BY         ERITAGE INVESTIGATIONS         ate:       1983
TO COOUC Et tulya ure a a t E)RE

ĺ

L s

......

	South Australian	HERITAGE SURVEY	PROJECT HERITAGE SURVEY REGION 5 Item Ref. No. 29(a)
	Heritage Act 1978-80	ITEM NAME: Renmark Hotel .	Office Use ITEM No. DOCKET No.
	HERITAGE SIGNIF: be used "for t settlement of science, art o which has enor A second store thorough "mode State centenar appearance is 1950s alterati	LOCATION Address Town Postcode Section Hundred County L.G.A. Renmark S.H.P. Region 5 A.M.G. Ref.	
			SUBJECT
		· · · ·	PERIOD State
			Study Area
	REFERENCES		TYPE OF ITEM LAND Natural feature Historical site Historical Gdn. BUILDING STRUCTURE PHYSICAL CONDITION
	Verbal Archival photogr	aphs	
	PHOTOGRAPH Direction of vie	Film No. Negative No.	STATUS Reg. of State Her. Items Reg. Interim L Nominated National Estate Reg. Proposed L National Trust CL RL File
IIS/D4/25.11.81	TRANS PO WALK	RARY PORT SA BOX 1 ERVILLE 5081	RECOMMENDATION (A) State (B) Local PREPARED BY HERITAGE INVESTIGATIONS Date: