2014 Regional Snapshot

How much of our native vegetation is protected?

South Australia's native vegetation - from small ground covers and native grasses to large trees and water plants - is fundamental to the health of our environment and prosperity of our primary industries.

Development has necessarily impacted our native vegetation. It has been cleared from 14 per cent of South Australia, with extensive clearance in the 6 agricultural NRM regions (75 per cent cleared) and less in the arid NRM regions (SA Arid Lands, Alinytjara Wilurara; 1 per cent cleared).

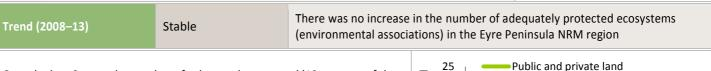
By permanently protecting some areas we build the capacity of our native plants and animals to adapt to climate change and other pressures. South Australian and Australian governments <u>aim</u> to protect at least 10 per cent of the area of all ecosystems, across all ecosystem scales, including broad (<u>bio-regional</u>), medium (<u>sub-regional</u>) and fine (<u>environmental associations</u>).

This report summarises the coverage of our protected areas in the Eyre Peninsula NRM region, and the percentage of environmental associations that are *adequately protected* (10 per cent of the area). This report should be read alongside others on vegetation <u>condition</u>, <u>extent and</u> <u>connectivity</u>.



State target

Increase extent and improve condition of native vegetation



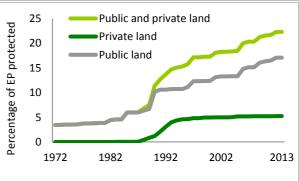
Evre Peninsula

NRM Region

Over the last 6 years the number of *adequately protected* (10 per cent of the area) environmental associations in Eyre Peninsula NRM region remained stable (map above).

Public protected areas now cover 17 per cent of the Eyre Peninsula NRM region and private areas cover 5 per cent (graph on right).

Public protected areas are National, Conservation and Recreation Parks, Regional and Conservation Reserves and Wilderness Protection Areas. Private areas comprise Heritage Agreements and Indigenous Protected Areas.

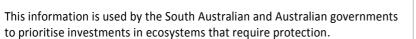


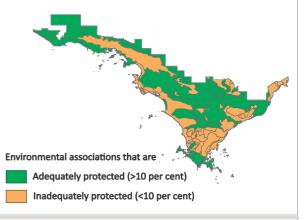
Where we are at (2013)FairThe Eyre Peninsula NRM region is dominated by agricultural industries. Almost
half of its ecosystems (environmental associations) are adequately protected.

At the end of 2013, 45 per cent of the 71 environmental associations in the Eyre Peninsula NRM region were classified as *adequately protected* (map on right). The third highest percentage among NRM regions in South Australia.

Large additions to protected areas in the 1990s include Yellabinna Regional Reserve, Pureba Conservation Park and additions to Yumbarra Conservation Park.

Across the Eyre Peninsula NRM region, 14 per cent of environmental associations did not have any areas that were protected.





Reliability of information

Further information: Technical information for this report, DEWNR native vegetation, Strategies for establishing protected areas in South Australia and Australia

Very Good

This report is a work in progress. As resource monitoring improves, so too will our ability to describe trends in condition. Licensed under <u>Creative Commons Attribution 3.0 Australia</u>. © Crown in right of the State of South Australia.





Terrestrial

native vegetation

Getting better

Getting worse

Stable

Unknown Not applicable