SUMMARY OF STATE HERITAGE PLACE

REGISTER ENTRY

Entry in the South Australian Heritage Register in accordance with the Heritage Places Act 1993

NAME: Stud Sheep Pavilion, Adelaide Showground PLACE NO.: 26489

ADDRESS: Kaurna Country

68 Goodwood Road, Wayville, SA 5034 CT 6083/257 A506 D86063 Adelaide



Figure 1. Stud Sheep Pavilion, Eastern Façade

Source: Heritage South Australia, 2017

STATEMENT OF HERITAGE SIGNIFICANCE

The Stud Sheep Pavilion is associated with the Royal Agricultural and Horticultural Society of South Australia (Society) and illustrates their ambition to support farmers and improve the quality of agricultural and horticultural production in South Australia by 'staging events' and 'rewarding excellence'. The Stud Sheep Pavilion, completed in 1917, was the second building constructed by the Society at Wayville after their relocation from the Jubilee Exhibition site on North Terrace.

The Society specifically built the Stud Sheep Pavilion as an exhibition venue for the display and judging of prime livestock – sheep – during the Adelaide Show, with the aim of improving the quality of both meat and wool for local consumption and export markets. The pavilion provides an exceptional opportunity for people living in the city to interact with sheep graziers and view animals and fleeces, and develop an understanding of the vital role that the wool and meat industry plays in South Australia. The building has faithfully fulfilled that function since 1925, apart from during World War Two when the building was requisitioned for war use.

The Stud Sheep Pavilion is an exceptional example of a Showground pavilion. Its built fabric, including external facades, internal framing and the pens and races that were reinstalled in the building during the late-1940s and 1950s, retain a high level of integrity that enables the purpose of the building to be readily and easily understood.

RELEVANT CRITERIA (under section 16 of the Heritage Places Act 1993)

Include only the criteria the place meets.

(a) it demonstrates important aspects of the evolution or pattern of the State's history.

The Stud Sheep Pavilion is associated with the activities of the Agricultural and Horticultural Society of South Australia (the Society), and illustrates their ambition to improve the quality and quantity of agricultural and horticultural production in South Australia. Further aims of the Society include the promotion of agricultural and horticultural practices to keep farmers up-to-date, as well as educating city-based people about where their food comes from and the challenges faced by farmers. The Society also contributes to and promotes the crucial contribution that the agricultural, horticultural and pastoral sectors make to South Australia's economy. One of the pivotal means of achieving those aims is the Society's Spring Show, usually held in September. The Society has held a Show continuously since 1844, with the exception of during each world war.

The Sheep Pavilion, completed in 1917, was the second building constructed by the Society at Wayville after their relocation from the Jubilee Exhibition site on North Terrace. The Society specifically built the Stud Sheep Pavilion as an exhibition venue

for the display and judging of prime livestock – sheep – during the Show, with the aim of improving the quality and quantity of both meat and wool for local consumption and export markets. The pavilion also provides an exceptional opportunity for city folk to interact with sheep graziers and view animals and fleeces, thus developing an understanding of the vital role that the wool and meat industry plays in South Australia.

The Stud Sheep Pavilion is the only permanent venue in South Australia specifically built to showcase sheep and the sheep industry, and with the exception of interruptions to the Show during two world wars, has done so continuously for almost a century. The built fabric of the Stud Sheep Pavilion, including external facades, internal framing and fixtures and fittings, retains a high level of integrity, making the building an exceptional example of a sheep exhibition and judging venue.

(d) it is an outstanding representative of a particular class of places of cultural significance.

The Stud Sheep Pavilion is a member of the class of places built specifically for the exhibition and judging of agricultural and horticultural products at agricultural and/or horticultural shows. This class includes a variety of permanent built structures known as exhibition buildings, pavilions, halls and sheds. These structures are typically components of showgrounds but may also occur as an element of multi-purpose sites that comprise showgrounds, recreation reserves and similar community-oriented facilities. There are a number of showgrounds in South Australia that have grandstands and/or multi-purpose pavilions/exhibition halls. However, unlike those buildings that accommodated many different goods for exhibition, the Stud Sheep Pavilion was constructed specifically for the display and judging of one type of livestock – sheep. The only other pavilions in South Australia designed and constructed to exhibit single types of livestock are also located at the Adelaide Showground, Wayville.

A number of livestock and animal pavilions have been constructed by the Society at the Adelaide Showground over the past century to accommodate specific types of animals including horses, cattle, sheep, pigs, alpaca, pets, birds, poultry and eggs and dogs for exhibition and judging at the annual Show. However, only the 1915 Heavy Horse Pavilion (also known as the Cattle and Dairy Cattle Pavilion) is comparable to the Sheep Pavilion. These were the first two pavilions at the Wayville Showgrounds, and both were designed and constructed specifically for the exhibition of a specific type of livestock. However, while sheep have remained the main animal exhibited in the Sheep Pavilion, the Heavy Horse Pavilion has been used primarily by cattle.

The Stud Sheep Pavilion was a well-designed and well-built structure that was fitted out internally to enable it to be used for the exhibition and judging of prime livestock

(sheep) and wool. The external fabric and internal structure and fittings of the Stud Sheep Pavilion retain a high degree of integrity that enables the purpose of the building to be readily and easily understood, not only by the graziers who use the building but also by the visiting public. Consequently, the Stud Sheep Pavilion is a notable example of a livestock pavilion built for the exhibition and judging of livestock at an agricultural and/or horticultural show, and more specifically the premier event – the Adelaide Show.

SITE PLAN

Stud Sheep Pavilion, Adelaide Showground Kaurna Country 68 Wayville Road, Goodwood, SA, 5034



PLACE NO: 26489



Stud Sheep Pavilion

DETAIL SITE PLAN

Stud Sheep Pavilion, Adelaide Showground Kaurna Country 68 Wayville Road, Goodwood, SA, 5034



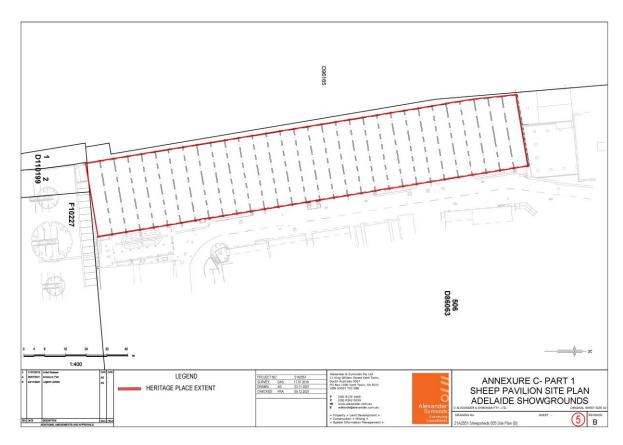




Stud Sheep Pavilion

DETAIL SITE PLAN

Stud Sheep Pavilion, Adelaide Showground Kaurna Country 68 Wayville Road, Goodwood, SA, 5034 PLACE NO: 26489




Stud Sheep Pavilion, Adelaide Showground, 68 Goodwood Road, Wayville, SA, CT 6083/257 A506 D86063 Hundred of Adelaide, showing the extent of listing.

Extent of State Heritage Place

DETAIL SITE PLAN

Stud Sheep Pavilion, Adelaide Showground Kaurna Country 68 Wayville Road, Goodwood, SA, 5034 PLACE NO: 26489



Stud Sheep Pavilion, Adelaide Showground, 68 Goodwood Road, Wayville, SA, CT 6083/257 A506 D86063 Hundred of Adelaide, showing the extent of listing.

Extent of State Heritage Place – roof line

COMMENTARY ON THE LISTING

Description and notes with respect to a place entered in the South Australian Heritage Register in accordance with the Heritage Places Act 1993

Physical Description

The Stud Sheep Pavilion is a red-brick building with a sawtooth roof that exhibits characteristics of the federation warehouse style. The corrugated-galvanised-iron-clad sawtooth roof is oriented east-west and has south-facing glazing. The building's eastern elevation faces West Boulevard, while the western elevation located on the site boundary faces the adjacent railway line. Goods and livestock were originally directly loaded and unloaded from the train on the railway side of the building, with visitors entering from the showgrounds. Consequently, the eastern elevation is the more elaborate of the two.

The eastern elevation is comprised of a red-brick wall, laid in English bond and symmetrically divided by red-brick pilasters that correspond with the roof "teeth". It has a scalloped parapet wall capped with red tiles and a decorative red-brick cornice with red-brick dentils beneath the parapet wall. The base of the wall is slightly expressed and features curved red-brick detailing. The wall is punctuated at intervals with double door openings. Each opening features curved bricks, a painted-cement-rendered lintel and painted-timber double doors. A series of fenced ramps and stairs are aligned with the doors and provide access to the building for both people and livestock (the sheep are no longer transported by rail but rather are loaded directly into waiting trucks and/or trailers on West Boulevard). Painted, folded metal rain-heads are attached to each pilaster and are aligned with the valley gutters from the roof.

In comparison to the eastern elevation, the western elevation in very simply treated and is comprised of a long red-brick wall evenly divided by pilasters and punctuated at regular intervals with large double-door openings. There is a brick string course above the openings, and a capped, red-brick fill on the end face of the sawtooth roof. The majority of the wall has been painted.

The southern and northern elevations are also more simply designed and are comprised of red brick walls, symmetrically divided by red-brick pilasters; most of the southern elevation is painted. Access to the building is provided by large double doorways located in the middle of the wall and supported by a painted cement-rendered lintel. A large metal-framed, Colorbond®-roofed shade structure is located on the eastern side of the building and adjacent to the Showground's southern boundary. The shade structure's metal roof joists are bolted to the eastern façade of the Stud Sheep Pavilion.

The structural framing is a prominent feature of the building. The roof is supported by slender-cast-iron, Doric posts arranged in three rows and aligned with each of the roof bays. Four fins evenly spaced around the capital as well as two metal braces provide additional support for the timber beams and joists. The windows in the sawtooth roof are predominantly panes of fixed glass, however there are also typically eight panes that are louvered in each tooth (Figure 2).



Figure 2. Stud Sheep Pavilion, interior showing the roof framing, 2017



Figure 3. Stud Sheep Pavilion showing partial extent of pens and timber-slat floor, 2017

Source: Heritage South Australia

Source: Heritage South Australia

The floor level is raised and comprises jarrah floor boards in the walkways and timber slats under the animal pens. Sheets of manufactured particle-board are nailed over sections of the jarrah floor boards, while the slats and raised floor provide increased natural ventilation for the animals. In the northern addition there is a cellar which runs under the floor. The pens are created from formed round metal pipes and cyclone wire fencing bolted to the floor (Figure 3). Temporary races are set up as needed to enable the easy movement of sheep from the pens to waiting vehicles and vice versa. An office has also been constructed inside the pavilion and is located approximately half way along the western wall.

Elements of Significance:

The elements with heritage significance include:

- internal and external walls of the 1915-1917 building, 1933 and 1939 additions,
- glazed saw-tooth roof and windows,
- external detailing including rain-heads/downpipes & doors
- basement and cellar runs underneath the 1915-1917 building, 1933 and 1939 additions (design feature to promote natural ventilation for the livestock)
- internal structure including cast-iron posts and timber-roof framing,
- flooring including floor-boards and timber-slat flooring,
- sheep pens

The elements excluded from heritage listing include:

- shade structure attached to the eastern façade of the 1939 addition,
- external stairs and ramps attached to the eastern façade of the 1915-1917 building, 1933 and 1939 additions.

History of the Place

Royal Agricultural and Horticultural Society of South Australia

The South Australian Agricultural Society was formed on 28 October 1839 to further the agricultural potential of the new colony and was modelled on the Highland Agricultural Society of Scotland. A few years later, in early 1842 a permanent agricultural and horticultural society was proposed and on 24 January 1842 became the South Australian Agricultural and Horticultural Society. While the two organisations ran concurrently for a few years they had merged by February 1846. However as Linn argues, the Agricultural and Horticultural Society of South Australia believed that the merger had taken place prior to 1844.²

Initially the Agricultural Society struggled, however, through the dedication of early members such as Charles Berkeley and David McLaren (manager of the South Australian Company), the fledgling Society was revitalised and began to flourish. The first display or exhibition of agricultural produce took place during a Society dinner at Fordham's Hotel, Grenfell Street on 8 December 1840. Further exhibitions or displays continued in a similar format until 18 February 1842, when the two Societies held the first Agricultural and Horticultural Show (Show) in the large school room on North Terrace.³ Mary Thomas, one of South Australia's original colonists from 1836, listed in her diary the wide range of grains, vegetables, fruit and dairy products displayed, and commented that the room 'was crowded, even too much so for my comfort.'4

Further Shows were held in various locations around the city until 1844, when Botanic Park became the Show's first official home. In its early years, the exhibits were accommodated in large tents and marquees, until 1860 when the 'Exhibition Building' opened (Figure 4). This purpose-built pavilion was designed by Colonial Architect Edward Angus Hamilton and constructed over the summer of 1859 and 1860 ready for the Show held in March that year, and was located near Frome Road behind the Adelaide Hospital.⁵



Figure 4. Exhibition Building near Frome Road, 1867

Source: SLSA B8006

In January 1888, the Society began negotiating with the South Australian Government to take over the 'management and use' of the Jubilee Exhibition Building and grounds located on North Terrace between the University of Adelaide and Frome Road. However, it wasn't until August 1894 that permission was officially granted. The Society moved swiftly and the Autumn Show held there in March 1895 was touted a great success (figure 5).⁷



Figure 5. Spring Show held at the Jubilee Exhibition Building and grounds, 1901

Source: SLSA B9090

By the early 1900s, the Society became increasingly aware of the tenuous nature of their lease arrangement with the Government for the Jubilee Exhibition site. The University of Adelaide, located on the western boundary, had begun negotiating with the Government to take over the Exhibition building and grounds on North Terrace to alleviate its chronic lack of space. At a meeting between Premier Verran and the Society's president William Rounsevell in December 1910, Rounsevell advised the Premier that the Society would consider moving to another location if it was necessary to do so for 'State reasons', and fair compensation was received for the improvements made to the Jubilee Exhibition site. The Society heard little more about the situation until the September 1911 Show, when Premier Verran announced in his toast at the Show's official luncheon that the Government had purchased 50 acres in Wayville with the intent of moving the Society there. The Government offered the Society a 99-year peppercorn lease as well as contributing up to £30,000 for relocation costs and a loan of £40,000 to assist with relocation and buildings. The Society signed the lease on 26 November 1913.8

Adelaide Showground (Wayville)

The development of the Adelaide Showground at Wayville began with an architectural competition. Twenty-six entries were received from England, New Zealand and every Australian State. First place was won by Melbourne-based architect Charles Heath, who received £500 for his efforts. Although Health's plan has been modified over time, it still partly underpins the site layout.9

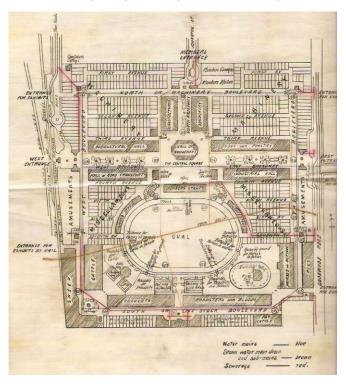


Figure 6. Plan showing Heath's Layout for the Wayville Showground

Source: RAHSSA Archive

Heath estimated the cost of developing the Wayville site at £180,000. Site works commenced in 1914 and included relocating Keswick Creek (that ran diagonally across the site) into an underground drain, and earthworks to level the main arena and provide mounds for spectators. The declaration of war in August 1914 and the ensuing years of warfare slowed the development of the Wayville Showground. In 1915, Adelaide-based architectural firm English and Soward was appointed as site architects and engineers, and by the end of the year ongoing earthworks and the construction of the exterior of the Heavy Horse Pavilion (now Cattle Pavilion/Dairy Cattle Pavilion) was completed. The exterior of the Stud Sheep Pavilion was also finished in 1917 just before a complete halt on all works at the site due to the First World War. Prior to the recommencement of work on site in 1920, the two pavilions were used firstly as stores for wheat and wool, and then as a location for the vocational training of returned soldiers.¹⁰

While development of the site recommenced in 1920, the Society's limited funds curtailed the extent of works they could undertake, especially given the costs of preparing the site to hold a Show were estimated at £100,000. As a result, the Society considered abandoning Wayville and staying at the Jubilee Exhibition site on North Terrace a prospect the Government and University of Adelaide were greatly concerned by. It was only after negotiations with the Government and an additional grant of £30,000 that the Society committed fully to the Wayville site, and a period of intense building followed.¹¹ Between 1922 and 1925 the Secretary's Office, Members' Grandstand, Department of Agriculture, Lever Brothers, Cattle, Pig, Dog and Poultry Pavilions, Hall of Industries and Motor Hall were built. During the same period, some of the light-weight structures from the Jubilee Exhibition site were also moved to Wayville.¹²

The first Show at Wayville opened on 8 September 1925 and was a huge success with record numbers of exhibits. The range of exhibits provided the public with an engaging and practical demonstration of the importance of primary industry to the State's economy. At the time, agriculture and grazing was worth around £10 million of the State's total £13.5 million in exports. Indeed, primary production (excluding mining) between 1840 and 1939 accounted for between 20 and 30 percent of South Australia's gross domestic product.

In the following year, the 1926 Spring Show achieved record visitor numbers of over 200,000 people, and inspired the following comments in the Society's Annual report regarding the enduring significance of the Show to South Australia:

To the farmer the Show means an admirable opportunity to meet old friends and to make new, but it means much more. It is his chance to see the best in all lines, it enables him to establish a standard of competition...

To the city dweller the Show brings an opportunity to appreciate the part which the rural areas play in the well-being and prosperity of the State. It forces onto them a realisation that beyond the smoke haze of the city lies an industry productive of wealth, health and happiness in greater measure than any other.

From the point of view of the businessman – be he machinery merchant, motor salesman, manure distributor or land agent – the Show provides a means for him to bring his wares before his prospective purchases.¹⁵

The record numbers of exhibitors and visitors also highlighted the urgent need for additional facilities, including a second grandstand, extensions to the Hall of Industries and Secretary's Office, and several new pavilions and buildings.

In October 1925, the Society's longstanding Secretary JA Riley resigned. Riley had been instrumental in the Society's smooth relocation from North Terrace to Wayville as well as initial site development. His replacement, Harrold Jack Finnis, was appointed first permanent Secretary and heralded a new period of development at Wayville. This began in 1926 with the construction of a number of new buildings and site improvements, including: a new public grandstand that also provided retail space, refreshment rooms and facilities for the press and first aid staff as well; the wine kiosk; a bandstand; and a branch of the Commonwealth Bank. At the same time, the Motor pavilion and horse stables were extended, and landscaping improvements included the planting of lawns and trees. Wayville also became a venue for a variety of events such as trotting and speedway racing, and the home ground for the West Adelaide Football Club (1927 and 1939).¹⁶

A number of further additions and improvements followed in ensuing years until development was halted by the Second World War. The works undertaken up until the end of 1939 included upgrades and extension of the roadways and drainage system, power and lighting, public telephones, and the addition of a President's Room in the Members' Grandstand; extensions to the Industrial Hall, Stud Sheep Pavilion and the Secretary's Office; the construction of Side Show facilities, pavilion (now known as David Roche Pavilion 1928), pavilion (now known as Technology Centre Pavilion 1929), Home Industries Hall, Dairy Foods Hall (c1931), Beef Cattle Pavilion (1932), Centennial Hall (1936), Dairy Cattle Shed, Elder Smith's Ram Sales Buildings (now known as Old Ram Shed 1933), Derby Stand, Savings Bank of SA, and Elder Pavilion (now known as the Archives 1936). In addition, the clock in the Secretary's Office was donated by Robert Melrose, and a drinking fountain by the Roche families' Adelaide Development Company. Three sets of decorative entrance gates were installed during this period and included the Bonython Gate (1927), Ridley Gate (1933) and Kidman Gate (1937), respectively donated by Sir Langdon Bonython, Ridley Foundation and the Kidman family – the Society also contributed to the cost of the last two (figure 7).17



Figure 7. Aerial of the Wayville Showground, 1936.

Source: RAHSSA Archive

Shortly after the 1939 Show, the Australian Imperial Force (AIF) occupied the Showground and turned the site into a military base. As a consequence, no Shows were held between 1940 and 1946. The number of military personnel billeted at Wayville was initially 4,000, but as other sites became operational the number dropped to around 3,000 for the duration of the war. Collectively, over one million military personnel passed through the Wayville base.

The Showground was primarily used as a Recruit Reception Depot and provided basic training to new army recruits. A number of overseas units were formed there, including the 2/10^{th,} 2/27th, 2/43rd and 2/48th Infantry Battalions, 2/3rd Machine Gun Battalion and 2/8th Field Ambulance. In addition, Wayville was also used as a Leave and Transit Depot and for evacuees from the Darwin bombings. During the Army's occupation of the site, the pavilions and other buildings were used for accommodation, communications, detention barracks, hospital, records and pay offices, ordnance store, mechanical engineers workshop, transport section and guard room.¹⁸

After the Army left in 1947, the Society began the slow process of repairing the damage done to the buildings – a process that was hindered by post-war building restrictions due to a lack of building materials. However, despite these obstacles the Society decided to run the Show in 1947. It was a huge success with the 'show hungry' public, and a new attendance record was set, with over half a million people passing through the turnstiles.²⁰

In the decades after the war the South Australian Government, under the leadership of Premier Tomas Playford, pursued an industrialisation agenda that transformed the State's economy.²¹ Agricultural and horticultural production continued to grow, however, the way it operated changed profoundly. Mechanisation and agricultural science replaced labour in a 'silent revolution'²². Farmers found they needed to become businessmen and to adopt new management and business practices to make a viable living.

By the end of the 1960s, these changes had also transformed where South Australian's lived. Prior to the Second World War about half of the population was based outside of Adelaide – by the end of the 1960s about two thirds of South Australians lived in metropolitan Adelaide, and only a sixth in rural areas.²³ The Society, and in particular the Show, remained a vital connection that linked the city and country. The strength of the connection provided by the Show was demonstrated by the ever increasing numbers of exhibitors and visitors to it each year.

To meet the needs of exhibitors and attendees, the Society continued to improve existing facilities as well as to construct a number of new pavilions and buildings. These included: Stirling Hall (1954); Rothmans Theatrette (1964 – now known as the Royal Show Theatre); CWA Café (1966); Angas Pavilion (1967); refurbishment of the Hall of Industries and its renaming as Hamilton Hall (1973, demolished 2001); Animal Nursery (1981); Jubilee Pavilion (1987); replacement of the Pig Pavilion with the Leader Pavilion (1988); and the construction of the Woodcutting Stand (1988). In 1974, several Showground pavilions were used by various Government Departments, the Salvation Army and Red Cross as a distribution centre for food and clothing sent to evacuees from Cyclone Tracey.²⁴

Redevelopment of Wayville during the 1990s included the construction of the atrium over the Kingsway (1992), Venue and Management Offices and Workshops (1994), Ridley Pavilion (1995), Dog/Basketball Pavilion (1998) and Goat and Alpaca Pavilion (1999). In 1998, the Society's 99-year lease, due to expire in 2012, was also extended until 2062. In the early years of the twenty-first century the Kingsway was redeveloped again. However, the biggest change was the demolition of Centennial Hall due to concrete cancer, and the subsequent demolition of Duncan Hall and the International Pavilion to make way for the new Goyder Pavilion and Duncan Gallery that opened in 2008. As it has since 1915, the Showground with its many buildings and spaces continues to provide accommodation for numerous events and activities that happen throughout the year ranging from the weekly Sunday Farmers Market to annual events such as university examinations, craft fairs and home shows.²⁵

Over the years, many different types of events and entertainments have come and gone, including the 140 children Scottish Dancing on top of horse back, and the Flying Devils brought over from Europe for the Show circuit around Australia. Similarly, the rides in sideshow alley have been modernised and provide thrill seekers with seemingly ever more death-defying experiences. The show bags that once offered the public free samples in a bid to entice them to buy a company's wares are now sold and contain a myriad of foodstuffs, toys and other goods. Yet despite these changes, the Show remains a vital point of contact between the city and country and a means to educate the public about the importance of rural industries and the people who make their livelihood from them.²⁶

The Stud Sheep Pavilion

The Stud Sheep Pavilion, also known at different times as the Wool Pavilion and Sheep Pavilion, was designed by prominent Adelaide architectural firm English and Soward in 1915.²⁷ Construction of the building began soon afterwards, and although hindered by the First World War, the exterior was completed in 1917. At the time of construction, *The Advertiser* noted that rather than filling under the building, the floor would instead be raised above ground level and the sheep exhibited on a grate floor so as to improve building ventilation.²⁸

Soon after its completion in 1919, the building was leased by the British Government for a time as a wool store. In 1920, forty students from the School of Mines and Industries Wool Classing course were based in the Stud Sheep Pavilion, an ideal venue for teaching the practical aspects of wool classing.²⁹

A number of improvements to the interior fit-out occurred during the second half of the 1920s, including new pens in 1925, 1926 and 1927; the installation of lockers in 1926; and, judging rings in 1927. The introduction of the 'Sheep to be Shorn' as a class of exhibit resulted in the construction of special pens and races, as well as a shearing plant on the existing platform in the Pavilion in 1930.³⁰

By the 1930s, it became apparent that the Stud Sheep Pavilion was too small to meet the needs of exhibitors, and in 1933 the building was extended to the north by 88ft. The extension was designed by Adelaide architect E Caradoc Ashton in the same style as the earlier building, and constructed by Cheary Bros. Ashton included a 6ft deep pit under the addition to accommodate unspecified plant. The addition meant that a further 200 sheep could be exhibited. The Stud Sheep Pavilion was extended again in 1939 by a further 102ft, this time to the south. The later addition cost approximately £3,366 and accommodated an additional 200 sheep, enabling 1,000 animals to be exhibited in the building at a time.³¹

The Army's occupation of the Showgrounds during the Second World War led to a complete interior refit of the Stud Sheep Pavilion. Local newspaper, *The News* suggested that the Stud Sheep Pavilion had machinery and tool-making equipment

installed in it, however, the building may also have been used as an ordnance store. The Army continued to occupy the Stud Sheep Pavilion after the end of the war and finally vacated the building by 31 January 1947. In the intervening months between the Army leaving the site and the Show held that September, the Society reinstalled the pens in the building.³²

In the years after World War Two, the wool industry experienced a resurgence and Australia was considered to be once again riding upon the sheep's back. In 1950, the Stud Sheep Pavilion was described in the Advertiser as a 'magnificent' and 'handsome' building that was the 'envy' of interstate visitors. The Society was commended on having the foresight to build the Stud Sheep Pavilion when it first moved to the Wayville site. The paper noted that the decision to do so was due, in large part, to then pastoral and wool committee member Mr HN Thomas who suggested the south-west corner of the site was a suitable location for the Stud Sheep Pavilion.³³

During the 1950s, changes to the interior of the Stud Sheep Pavilion as well as the introduction of 'open evenings' gave the general public greater access to the judging process as well as the sheep being exhibited. Specifically, a judging ring was located at either end of the Pavilion as well as in its centre, and seating was provided so that the public could watch the judging taking place.³⁴ In the 1960s and prior to the construction of the Alpaca and Goat Pavilion in the 1990s, Angora Goats were also exhibited in the Sheep Pavilion. Today, prize-winning sheep and fleece remain a fixture at the Show and continue to be exhibited in the Stud Sheep Pavilion.

Chronology

- 1839 Agricultural Society of South Australia formed and modelled on the Highland Agricultural Society of Scotland.
- The Society's first display of agricultural products at Fordham's Hotel, Grenfell Street.
 - Regular displays follow.
- South Australian Agricultural and Horticultural Society forms.
 - The first Agricultural Show is held in the large school room on North Terrace, Mary Thomas notes that the event was very crowded.
- The two societies merge becoming the Agricultural and Horticultural Society.
 - The Society holds its first Show in Botanic Park and marquees and tents provide shelter for the exhibits.
- The 'Exhibition Building' designed by Colonial Architect Edward Angus Hamilton is completed ready for the Show held in March that year.
- 1888 The Society begin negotiations with the Colonial Government to lease

- the Jubilee Exhibition building and grounds, located on North Terrace between the University of Adelaide and Frome Road, as their Showground.
- Permission is granted by the Government for the Society to use the Jubilee Exhibition Building and grounds.
- The first Show is held at the Jubilee Exhibition site.
- The Society become aware of the tenuous nature of their lease for the Jubilee Exhibition site as the University of Adelaide seeks more space.
- 1910 Society President William Rounsevell advises Premier Verran that the Society would consider relocating to another site if necessary, and the Society is fairly compensated for improvements to the Jubilee Exhibition site.
- Premier Verran announces that the State Government have purchased 50 acres at Wayville with the intention that the Society move there.
- 1913 The Society signs a 99-year peppercorn lease for the Wayville site.
- Design competition for the layout of the Wayville Showground is won by Melbourne-based architect Charles Heath.
- 1915 Adelaide firm English and Soward are appointed as architects and engineers for the development of the Wayville site.
- 1915 Heavy Horse Pavilion (now the Brick Cattle/Dairy Cattle Pavilion) is built.
- 1915- First World War and aftermath prevents the development of the
- 1920 Showground at Wayville with the exception of the already started Sheep Pavilion.
- 1915- The Stud Sheep Pavilion is constructed, and the building is used to store bales of wool and bags of wheat.
- 1919 Cattle and Sheep Pavilions are used t
- 1919 Cattle and Sheep Pavilions are used to support vocational training for returned soldiers.
- 1920 Redevelopment of the Showground at Wayville recommences. Forty students from the School of Mines and Industries are based in the Stud Sheep Pavilion for the Wool Classing course.
- The Society considers abandoning the Wayville site and staying on at the Jubilee Exhibition site. The Government offers additional funding to assist with the move to Wayville.
- 1922- Secretary's Office; Members' Grandstand; Department of Agriculture,
- Lever Brothers, Pig Dog, Poultry and Stock Sales Pavilions; Hall of Industries and Motor Hall are constructed. Some light-weight structures are also moved from North Terrace to Wayville.
- 1925 The first Show is held at the Adelaide Showground, Wayville and is a

	huge success with record numbers of exhibits.
1925- 1927	New pens are installed in the Stud Sheep Pavilion each year, lockers in 1926 and judging rings in 1927.
1925	The Society's longstanding secretary JA Riley resigns and is replaced by the Society's first permanent secretary Harold Jack Finnis. Finnis heralds a new era of development for the Showground.
1926	Public Grandstand, Wine Kiosk and Horse Stables built.
1927	Bonython Gates built at the northern entrance of the Showground.
1928	David Roche Centre built, Hall of Industries extended.
1929	Technology Centre built.
1930	Home Industries Hall built.
1930	'Sheep to be Shorn' is added as a class of exhibit, and special pens and
	races as well as shearing plant are constructed on the platform in the Sheep Pavilion.
c1931	Dairy Foods Hall built.
1932	Beef Cattle Pavilion built.
1933	Stud Sheep Pavilion is extended by 88ft and includes a 6ft cellar beneath the addition.
1933	Ridley Gates at the eastern entrance of the Showground and Elder Smith Ram Sales building constructed.
1934	Secretary's office extended including the addition of a second storey.
1936	Centennial Hall, corrugated iron Dairy Cattle shed, Derby Stand, Savings Bank of South Australia and Elder Pavilion constructed.
1937	Kidman Gates built fronting of Centennial Hall on Goodwood Road.
1939	The Stud Sheep Pavilion is extended by 102ft, increasing the number of sheep that can be exhibited to 1,000.
1939-	Last Show held (1939) before the AIF occupies the Showground. The Stud
1947	Sheep Pavilion is used either as an ordnance store and/or had tool-making equipment installed in it.
1947	First Show held since 1939. Pens reinstalled in the Stud Sheep Pavilion between the Army leaving in January and the Show held in September.
1950s	Judging rings installed in the centre and at either end of the Stud Sheep

Summary of State Heritage Place: 26489

pavilion is built in 1999.

Stirling Hall built.

place.

1954

1998

1960s-

Angora Goats also exhibited in the Stud Sheep Pavilion until their own

Present	The Stud Sheep Pavilion continues to be used at each Show for exhibiting and judging prize-winning sheep and fleece.
2009	Kidman Gates moved to Rose Terrace.
2008	Goyder Pavilion and Duncan Gallery constructed.
2007	Centennial Hall and Department of Agriculture Pavilion demolished.
2005	Kingsway developed including the construction of the atrium.
2002	Hamilton Boulevard developed and Jubilee Pavilion is extended.
2001	Hamilton Hall demolished.
1999	Goat and Alpaca Pavilion constructed.
1998	The State Government extends the Society's lease until 2062. The Dog/Basketball Pavilion is built.
1995	Ridley Pavilion constructed.
1994	Venue Management Offices and Workshops built.
1992	Atrium constructed.
1989	Bonython entrance demolished
1988	Woodcutters Stand and Leader Pavilion constructed.
1987	Jubilee Pavilion constructed.
1982	Hamilton Hall is damaged by fire and rebuilt
1981	Animal Nursery constructed.
1980	Wayville Pavilion built.
1973	Hall of industries refurbished and renamed Hamilton Hall.
1967	Angus Pavilion constructed.
1966	CWA café built.
1964	Heavy Horse Memorial and Rothman's Theatrette built.

References

Books and Book Chapters

Hugo, Graeme (1996), 'Playford's people Population Change in South Australia', in Bernard O'Neil, Judith Raftery and Kerrie Round, eds., *Playford's South Australia Essays on the history of South Australia*, (Adelaide: Assoc. Professional Historians), pp.29-46.

Kerr, Colin and Kerr, Margaret (1983), Royal Show, (Adelaide: Stock Journal).

Klenke, Andrew (2016), 'Diminution and Demolition' in Christine Garnaut, Julie Collins and Bridget Jolly eds., Adelaide's Jubilee International Exhibition 1887-1888, (Sydney: Crossing Press), pp.336-350.

Linn, Rob (2014), Sharing the Good Earth, (Adelaide: Royal Agricultural and Horticultural Society of South Australia).

Rich, David C (1996), 'Tom's Vision? Playford and Restructuring' in Bernard O'Neil, Judith Raftery and Kerrie Round, eds., *Playford's South Australia Essays on the history of South Australia*, (Adelaide: Assoc. Professional Historians), pp.91-116.

Newspapers

'South Australian Agricultural and Horticultural Show', Southern Australian 18 February 1842, p.3.

'South Australian Agricultural and Horticultural Society's Fifth Periodical Show', Observer 22 February 1845, p.5.

'The New Showground', The Register 27 November 1913, p.6.

'The New Show Ground', *The Advertiser* 2 October 1915, p.17. 'New Show Grounds' *The Observer* 3 May 1919, p.29. 'New Wool Instructor', *The Register* 14 May 1920, p.7.

'New Show Grounds', Observer 3 May 1919, p.29.

'White City of Wayville', The News 8 September 1925, p.14.

'New Showgrounds A Visit of Inspection', The Register 31 August 1926, p.13.

'The Spring Show', The Advertiser 8 September 1927, p.17.

'Record Sheep Display', The Register 12 September 1928, p.18.

'Accommodation Taxed By Record Royal Show Entries', *The Observer* 4 September 1930, p.7.

'Work Begins on Sheep Pavilion', The News 19 June 1933, p.7.

'Extension to Sheep Pavilion at Showgrounds', The Advertiser 7 June 1939, p.12.

'Planning for Show Wayville Changes', The Mail 8 July 1939, p.2.

'Plans for Big Camp at Showground', News 4 March 1940, p.5.

The Advertiser 2 April 1940, p.20.

'Improvisation on Large Scale How Wayville Works as a Hospital', Advertiser 2 October 1941, p.6.

'Royal Show May Last Ten Days', News 9 December 1946, p.5.

'Getting Ready for Show', The News 14 July 1947, p.3.

Vox, 'Out Among the People', The Advertiser 12 September 1950, p.4.

'Greatest Show in Town', The News 3 September 1953, p.18.

Reports

Grieve Gillett Anderson (2016) DRAFT 'Royal Adelaide Showground Conservation Management Plan'.

Danvers, Ron (2012), 'Adelaide Showground Proposed State Heritage Listing'.

Archival Collections

English and Soward (1915), 'Sheep Pavilion New Show Grounds Wayville' architectural drawing RAHSSA Archive collection.

Websites

Royal Agricultural and Horticultural Society of South Australia Inc 'Charter' http://rahs.com.au/about-us/constitution-charter/ [accessed 26 October 2017].

SITE DETAILS

Stud Sheep Pavilion, Adelaide Showground 68 Goodwood Road, Wayville, SA, 5034

FORMER NAME: Sheep Pavilion, Wool Pavilion, Sheep and

Wool Pavilion

DESCRIPTION OF PLACE: A red-brick, sawtooth-roofed, federation

warehouse-style building with a scalloped

parapet wall.

DATE OF COMPLETION: 1917

SA HERITAGE REGISTER STATUS: Description: SA Heritage Council

nomination based on recommendation from Twentieth Century Heritage

PLACE NO: 26489

Survey (2008)

Date: 30 August 2017

CURRENT USE: Description: Showground pavilion (1925-

present)

PREVIOUS USE(S): Description: Wool store and class room for

wool classing course at the School of Mines and Industries (1917-1925), Army store (1940-

1947).

ARCHITECT: Name: English and Soward (1915),

northern addition E Caradoc

Ashton (1933), southern addition unknown (1939).

BUILDER: Name: Cheary Bros for the 1933

northern addition.

LOCAL GOVERNMENT AREA: Description: Unley

LOCATION: Street Name: 68 Goodwood Road


Town/Suburb: Wayville **Post Code:** 5034

LAND DESCRIPTION: Title Details: CT/6083/257 A506 D86063

Hundred: Adelaide

PHOTOS

Stud Sheep Pavilion, Adelaide Showground 68 Goodwood Road, Wayville, SA, 5034



Stud Sheep Pavilion, northern addition, eastern façade showing detailing, ramp and cellar

Source: Heritage South Australia, 2015




Stud Sheep Pavilion southern addition, eastern façade and attached shade structure

Source: Heritage South Australia, 2015

PLACE NO: 26489

PHOTOS

Stud Sheep Pavilion, Adelaide Showground 68 Goodwood Road, Wayville, SA, 5034



Stud Sheep Pavilion showing a detail of the cast iron posts

Source: Heritage South Australia, 2017



Stud Sheep Pavilion showing louvered windows and fixed glass as well as the sheep pens, slat flooring and office

Source: Heritage South Australia, 2017

PLACE NO: 26489

¹ Royal Agricultural and Horticultural Society of South Australia Inc 'Charter' http://rahs.com.au/about-us/constitution-charter/ [accessed 26 October 2017].

- ² Rob Linn (2014), Sharing the Good Earth, (Adelaide: Royal Agricultural and Horticultural Society of South Australia), pp.2-22.
- ³ Linn, pp.2-22. Colin Kerr and Margaret Kerr (1983), Royal Show, (Adelaide: Stock Journal), pp.9-16.
- ⁴ Mary Thomas quotes in Kerr, p.15.
- ⁵ 'South Australian Agricultural and Horticultural Show', *Southern Australian* 18 February 1842, p.3. 'South Australian Agricultural and Horticultural Society's Fifth Periodical Show', *Observer* 22 February 1845, p.5. Linn, pp.2-21, 47.
- ⁶ Linn, p.78
- ⁷ Linn, p.80.
- ⁸ Linn, p106-109. 'The New Showground', The Register 27 November 1913, p.6.
- ⁹ Kerr, p.69.
- ¹⁰ Kerr, p.69. 'New Show Grounds', Observer 3 May 1919, p.29. Grieve Gillett Anderson (2016) DRAFT 'Royal Adelaide Showground Conservation Management Plan', pp.13-15.
- ¹¹ Andrew Klenke (2016), 'Diminution and Demolition' in Christine Garnaut, Julie Collins and Bridget Jolly eds., Adelaide's Jubilee International Exhibition 1887-1888, (Sydney: Crossing Press), pp.338-339. 'New Show Grounds A Startling Suggestion Society May Abandon Them', *The Chronicle* 19 March 1921, p.37. ¹² Grieve Gillett Anderson, pp15-16.
- ¹³ Linn, p.120. Kerr, p.79.
- ¹⁴ GC Sims ed. (1986), South Australian Year Book, (Adelaide, Australian Bureau of Statistics), pp. 68-69.
- 15 Quoted in Kerr, p.82.
- ¹⁶ Linn, p.123-125. Grieve Gillett Anderson, p.17.
- ¹⁷ Linn, pp.124-126. Grieve Gillett Anderson, pp.20-23.
- ¹⁸ Linn, pp.143-145. Kerr, p.85. Plans for Big Camp at Showground', News 4 March 1940, p.5. 'Improvisation on Large Scale How Wayville Works as a Hospital', Advertiser 2 October 1941, p.6. 'Royal Show May Last Ten Days', News 9 December 1946, p.5.
- ¹⁹ Linn, p.151.
- ²⁰ Kerr, p.86
- ²¹ David C Rich (1996), 'Tom's Vision? Playford and Restructuring' in Bernard O'Neil, Judith Raftery and Kerrie Round, eds., *Playford's South Australia Essays on the history of South Australia*, (Adelaide: Assoc. Professional Historians), p.111.
- ²² Michael Williams quoted in Graeme Hugo (1996), 'Playford's people Population Change in South Australia', in Bernard O'Neil, Judith Raftery and Kerrie Round, eds., *Playford's South Australia Essays on the history of South Australia*, (Adelaide: Assoc. Professional Historians), p.43.
- ²³ Hugo, pp.42-43. Kerr, p102.
- ²⁴ Grieve Gillett Anderson, p.27. Kerr, p.122.
- ²⁵ Linn, pp.207-209, 211, Grieve Gillett Anderson, p.27.
- ²⁶ Linn, p.211 Kerr, p.95.
- ²⁷ English and Soward (1915), 'Sheep Pavilion New Show Grounds Wayville' architectural drawing RAHSSA Archive collection.
- ²⁸ 'The New Show Ground', The Advertiser 2 October 1915, p.17.
- ²⁹ 'The New Show Ground', *The Advertiser* 2 October 1915, p.17. 'New Show Grounds' *The Observer* 3 May 1919, p.29. 'New Wool Instructor', *The Register* 14 May 1920, p.7.
- ³⁰ 'White City of Wayville', *The News* 8 September 1925, p.14. 'New Showgrounds A Visit of Inspection', *The Register* 31 August 1926, p.13. 'The Spring Show', *The Advertiser* 8 September 1927, p.17. 'Record Sheep Display', *The Register* 12 September 1928, p.18. 'Accommodation Taxed By Record Royal Show Entries', *The Observer* 4 September 1930, p.7.
- ³¹ 'Work Begins on Sheep Pavilion', *The News* 19 June 1933, p.7. 'Extension to Sheep Pavilion at Showgrounds', *The Advertiser* 7 June1939, p.12. 'Planning for Show Wayville Changes', *The Mail* 8 July 1939, p.2.
- ³² 'Plans for Big Camp at Wayville', *The News 4* March 1940, p.5. *The Advertiser* 2 April 1940, p.20. 'Royal Show May Last 10 Days', *The News* 9 December 1946, p.5. 'Getting Ready for Show', *The News* 14 July 1947, p.3.
- ³³ Vox, 'Out Among the People', The Advertiser 12 September 1950, p.4.
- ³⁴ 'Greatest Show in Town', *The News* 3 September 1953, p.18.