

HERITAGE SURVEY OF THE LOWER NORTH



Department of Environment and Planning

HERITAGE INVESTIGATIONS

HERITAGE SURVEY OF THE LOWER NORTH

(REGION 8 - SOUTH AUSTRALIA)

PART TWO

1. D.C. ANGASTON

ITEM IDENTIFICATION SHEETS

Prepared for the Heritage Conservation Branch of the Department of Environment and Planning by John Dallwitz and Susan Marsden of Heritage Investigations, assisted by Penny Baker, Pam Carlton and Paul Stark.

Adelaide, 1983.

Funded by the South Australian Heritage Committee and the Australian Heritage Commission (National Estate Programme, 1981/2).

HERITAGE SURVEY ITEM IDENTIFICATION SHEET

DATION SHEET

ITEM NAME:

Farm Complex

Former or other Lange Farm

PROJECT
HERITAGE SURVEY REGION 8

Item Ref. No.

Office Use ITEM No. DOCKET No.

HERITAGE SIGNIFICANCE

This early complex contains several timber framed and mud buildings in almost original condition and is an outstanding example of an early German style farm. Land near Nuriootpa was held by Matthias Lange in 1846 and J.F. Lange in 1850 and the present farm is believed to date from this very early period of development of the Nuriootpa area.

LOCATION Address

Town Nuriootpa Postcode Section 137

Hundred County

L.G.A. Angaston S.H.P. Region 8 A.M.G. Ref. 6629-II 54 31470 618250

Nuriootpa

SUBJECT

2.2;

4.1;

4.10

PERIOD State

Study Area

1837-54

RE	FE	REI	ICES	

PHOTOGRAPH

Angaston and Nuriootpa Centenary Souvenir

TYPE OF ITEM

LAND Natural feature
Historical site
Historical Gdn.

BUILDING STRUCTURE

PHYSICAL CONDITION

Verbal Roger Teusner, 1982

Archival photographs

Direction of view

Film No.

Negative No.

STATUS

Reg. of State Her. Items
Reg. Interim L

Nominated

National Estate

Reg. Proposed L

National Trust

CL RL File

Other

S.A. Highways Dept. Instit. of Engineers

RECOMMENDATION

(A) State x (B) Local

PREPARED BY

HERITAGE INVESTIGATIONS

Date: 1982

South
Australian
Heritage
Act
1978-80

HERITAGE SI
1850-51
Success:

HERITAGE SURVEY ITEM IDENTIFICATION SHEET

PROJECT
HERITAGE SURVEY REGION 8

3

ITEM NAME: Farm Complex

Former or other Hahn Homestead

Office Use ITEM No. DOCKET No.

Item Ref. No.

HERITAGE SIGNIFICANCE This early farm complex was built in 1850-51 by Johann Christian Hahn.

Successive generations of the Hahn family have lived in this homestead since it was first built.

Outside walls are stone, inside are brick. There are no nails in the roof, which is of redgum beams.

LOCATION Address

Town Nuriootpa Postcode Section 71 Hundred Moorooroo

County
L.G.A. Angaston

S.H.P. Region 8 A.M.G. Ref. 6629-II

SUBJECT

2.2;

4.10

PERIOD State

Study Area 1837-54

REFERENCES

National Trust 2894

TYPE OF ITEM

LAND Natural feature | Historical site | Historical Gdn.

BUILDING STRUCTURE

PHYSICAL CONDITION

Verbal

Archival photographs

PHOTOGRAPH Direction of view Film No.

Negative No.

STATUS

Reg. of State Her. Items
Reg. Interim L

Nominated

National Estate

Reg. Proposed L

National Trust

CL RL File X

Other

er

Other

S.A. Highways Dept. Instit. of Engineers

RECOMMENDATION

(A) State (B) Local X

PREPARED BY

HERITAGE INVESTIGATIONS

HERITAGE SURVEY ITEM IDENTIFICATION SHEET

PROJECT
HERITAGE SURVEY REGION 8

Item Ref. No.

.

ITEM NAME: Penfolds Winery Complex

Office Use ITEM No. DOCKET No.

Former or other

HERITAGE SIGNIFICANCE

Penfolds established their large winery at Nuriootpa in 1911, under an agreement with local growers, guaranteeing a minimum price in return for a certain tonnage of grapes each year. Winery was completed in 1912, and distillery in 1913.

The winery heralded a departure in design, as it was more factory-like in appearance than any before. It was designed for a large volume of production and covered a large area, and most buildings were on one level "... to do away with the old-fashioned method of building the wine cellars on the hill ..." Further expansion has been in similar style.

LOCATION Address

Town Nuriootpa
Postcode

Section 136

Hundred Nuriootpa

County

L.G.A. Angaston S.H.P. Region 8

A.M.G. Ref. 6629-II 54 31550 618260

SUBJECT

4.3

PERIOD State

Study Area 1905-28

REFERENCES

McDougall, Winery buildings ..., p. 39

TYPE OF ITEM

LAND Natural feature
Historical site
Historical Gdn.

BUILDING STRUCTURE

PHYSICAL CONDITION

Verbal

Archival photographs

PHOTOGRAPH Direction of view Film No.

Negative No.

STATUS

Reg. Interim L

Nominated |

National Estate

Reg. Proposed L National Trust

CL RL File

Other

S.A. Highways Dept.

Instit. of Engineers

RECOMMENDATION

(A) State 🔼 (B) Local 🔲

PREPARED BY

HERITAGE INVESTIGATIONS

Date: 1982

HERITAGE SURVEY ITEM IDENTIFICATION SHEET

Former or other Angas Park Distillery

PROJECT

HERITAGE SURVEY REGION 8

Item Ref. No.

ITEM NAME: T.S.T. Winery Chimney

Office Use ITEM No. DOCKET No.

HERITAGE SIGNIFICANCE

Built c.1894: Tolley, Scott and Tolley moved into the Barossa in the 1890s' boom, and set up Angas Park Distillery in 1894. They added S. and W. Sage's Winery (across the road) in 1898. Apart from the chimney (which appears in a 1903 view) the buildings were of corrugated iron.

The chimney was once part of the process of wine and spirit-making and is in good repair. It is square, 20 metres high, with T.S.T. in contrasting brick with an arched opening at its base.

LOCATION Address

Town Nuriootpa. Postcode Section 136

Hundred Nuriootpa

County

L.G.A. Angaston S.H.P. Region 8

A.M.G. Ref. 6629-II 54 31550 618280

SUBJECT

4.3

PERIOD State

Study Area 1885-1904

REFERENCES

McDougall, Winery buildings ... pp. 32-34; Institution of Engineers 561

TYPE OF ITEM LAND Natural feature

Historical site Historical Gdn.

BUILDING STRUCTURE

PHYSICAL CONDITION

Verbal

PHOTOGRAPH

Archival photographs

Direction of view

Film No. 289 to the west

Negative No.

STATUS

Reg. of State Her. Items

Reg. Interim L Nominated

National Estate

Reg. Proposed L

National Trust

CL RL File

Other

S.A. Highways Dept. Instit. of Engineers 🔼

RECOMMENDATION

(A) State X (B) Local

PREPARED BY

HERITAGE INVESTIGATIONS

Date:

1982

PROJECT HERITAGE SURVEY HERITAGE SURVEY REGION 8 South Australian **IDENTIFICATION** ITEM SHEET Item Ref. No. Heritage Act Nuriootpa Post Office Office Use ITEM NAME: 1978-80 ITEM No. Former or other DOCKET No. LOCATION HERITAGE SIGNIFICANCE Address Cnr Gawler & Built c.1875 (first postal services 1866) and "modern" Murray Sts. Town front section added in 1925. Postcode Section 141 Hundred Nuriootpa County L.G.A. Angaston S.H.P. Region 8 A.M.G. Ref. 6629-II SUBJECT 4.8 PERIOD State Study Area 1869-84 TYPE OF ITEM REFERENCES LAND Natural feature Wallman Planning Consultants P/L Ref. No. N5; Historical site Angaston and Nuriootpa Centenary Souvenir 1936 Historical Gdn. BUILDING STRUCTURE PHYSICAL CONDITION Verbal Archival photographs PHOTOGRAPH Film No. Negative No. STATUS Reg. of State Her. Items Direction of view Reg. Interim L Nominated ___ National Estate Reg. Proposed L National Trust CL RL File Other S.A. Highways Dept. Instit. of Engineers RECOMMENDATION (A) State (B) Local X PREPARED BY HERITAGE INVESTIGATIONS Date: 1982

HERITAGE SURVEY IDENTIFICATION ITEM SHEET

HERITAGE SURVEY REGION 8

PROJECT

Item Ref. No.

ITEM NAME: Former Public School

Former or other Nuriootpa Primary School Office Use ITEM NO. DOCKET No.

HERITAGE SIGNIFICANCE

Opened 6 June 1855, the school room was at the same time . used as a place of worship.

On 17 June 1857 a teacher's residence was completed, built by Mr. Coulthard's builder for ₹200/-/-.

In 1911 this was partly demolished, and new rooms added.

LOCATION Address

Town Nuriootpa Postcode Section Hundred Nuriootpa

County L.G.A. Angaston

S.H.P. Region 8

A.M.G. Ref. 6629-II

SUBJECT

2.6

PERIOD State

Study Area 1855-68

REFERENCES

National Trust, 2468

S.A. Public Buildings Department S.105

TYPE OF ITEM

LAND Natural feature Historical site Historical Gdn.

BUILDING

STRUCTURE

PHYSICAL CONDITION

Verbal

Archival photographs

PHOTOGRAPH Direction of view Film No.

Negative No.

STATUS

Reg. of State Her. Items Reg. Interim L

Nominated ___

National Estate

Reg. Proposed L

National Trust

CL RL File X

Other

S.A. Highways Dept.

Instit. of Engineers

RECOMMENDATION

(A) State 🔲 (B) Local 🔀

PREPARED BY

HERITAGE INVESTIGATIONS

Date:

1982

HERITAGE SURVEY **IDENTIFICATION** ITEM SHEET

St. Petri Lutheran Church Tower

PROJECT HERITAGE SURVEY REGION 8

Item Ref. No.

Office Use ITEM No. DOCKET No.

HERITAGE	SIGNIFICANCE
----------	--------------

ITEM NAME:

Former or other

The original church, built in 1867, was demolished to make way for the new church (1961). The tower, built in 1927, was retained. Incorporated in the tower are the foundation stones from the old church; parts of the original Hundred stained glass windows are set in the windows on the southern side of the new building.

LOCATION

Address First St.

Town Nuriootpa Postcode

Section 141

Nuriootpa

County

L.G.A. Angaston

S.H.P. Region 8

A.M.G. Ref. 6629-II

SUBJECT

2.5

PERIOD State

Study Area 1905-28

REFERENCES

Angaston and Nuriootpa 1936; Barossa Valley Heritage Study files National Trust, 1561;

Teusner, Churches ..., p. 16-17

TYPE OF ITEM

LAND Natural feature Historical site Historical Gdn.

BUILDING

STRUCTURE

PHYSICAL CONDITION

Verbal

Archival photographs

PHOTOGRAPH Direction of view Film No.

Negative No.

STATUS

Reg. of State Her. Items Reg. Interim L

Nominated ___

National Estate

Reg. Proposed L

National Trust

CL RL X File

Other

Instit. of Engineers

S.A. Highways Dept.

RECOMMENDATION

(A) State (B) Local X

PREPARED BY

HERITAGE INVESTIGATIONS

1982 Date:

PROJECT HERITAGE SURVEY HERITAGE SURVEY REGION 8 South Australian ITEM IDENTIFICATION SHEET Item Ref. No. 9 Heritage Act ITEM NAME: Office Use Former House 1978-80 ITEM No. Former or other Schaedel House DOCKET No. LOCATION HERITAGE SIGNIFICANCE Address Murray Street This two storey house is presently occupied as a shop Town Nuriootpa and is a prominent landmark in Nuriootpa's main street. Postcode It was built by the Schaedel family and is one of the Section 156 few surviving early buildings of the township of Hundred Nuriootpa Nuriootpa. It is well maintained and of typical German County style with a semi underground lower storey which has L.G.A. Angaston been used as a tea room. S.H.P. Region 8 A.M.G. Ref.6629-II 54 31590 618370 SUBJECT 2.2; 4.10 PERIOD State Study Area 1855-68 TYPE OF ITEM REFERENCES LAND Natural feature Historical site Barossa Historical Bulletin, 1972 Historical Gdn. BUILDING STRUCTURE PHYSICAL CONDITION Verbal Archival photographs PHOTOGRAPH Film No. Negative No. Direction of view Reg. of State Her. Items Reg. Interim L Nominated ___ National Estate Reg. Proposed L National Trust CL RL File Other S.A. Highways Dept. Instit. of Engineers RECOMMENDATION (A) State X (B) Local PREPARED BY HERITAGE INVESTIGATIONS

Date:

1983

HERITAGE SURVEY ITEM IDENTIFICATION SHEET

HERITAGE SURVEY REGION 8 Item Ref. No.

PROJECT

Office Use

House & Former Bootmakers Shop ITEM NAME: Former or other Riedel Bootmaker.

ITEM No. DOCKET No.

HERITAGE SIGNIFICANCE

August Riedel, a bootmaker, at Nuriootpa, was one of the town's earliest residents and tradesmen. The trade was carried on into the twentieth century by his son, Gustav. The Riedel family settled in Nuriootpa in 1863, building the house and shop at that time.

It is one of the few surviving early buildings of Nuriootpa and its curious design with massive columns and turrets, probably added later make it a landmark in the main street.

LOCATION

Address Murray St.

Town Nuriootpa Postcode

Section 156 Hundred Nuriootpa

County L.G.A. Angaston

S.H.P. Region 8 A.M.G. Ref. 6629-II 54 31590 618380

SUBJECT

2.2; 4.5

PERIOD State

Study Area 1855-68

TYPE OF ITEM

REFERENCES

Barossa Historical Bulletin 1972; Cyclopedia of S.A., p.309; Angaston and Nuriootpa Centenary Souvenir LAND Natural feature Historical site Historical Gdn.

BUILDING STRUCTURE

PHYSICAL CONDITION

Verbal

Archival photographs

PHOTOGRAPH Direction of view Film No.

Negative No.

STATUS

Reg. of State Her. Items Reg. Interim L

Nominated ___

National Estate

Reg. Proposed L National Trust

CL RL File

Other

S.A. Highways Dept.

Instit. of Engineers

RECOMMENDATION

(A) State X (B) Local

PREPARED BY

HERITAGE INVESTIGATIONS

PROJECT HERITAGE SURVEY HERITAGE SURVEY REGION 8 South Australian **IDENTIFICATION** ITEM SHEET Item Ref. No. Heritage Act Seventh Day Adventist Church ITEM NAME: Office Use 1978-80 ITEM No. Former or other DOCKET No. LOCATION HERITAGE SIGNIFICANCE Address Old Kapunda Road This church was built and dedicated 1915. The Town Nuriootpa congregation had only been formed in 1914, as a Postcode result of mission work. A new church has been Section erected alongside in c.1973. Hundred Nuriootpa County L.G.A. Angaston S.H.P. Region 8 A.M.G. Ref. 6629-II SUBJECT 2.5 PERIOD State Study Area 1905-28 TYPE OF ITEM REFERENCES LAND Natural feature Historical site National Trust, 1565; Historical Gdn. Teusner, Churches, p. 19 BUILDING STRUCTURE PHYSICAL CONDITION Verbal Archival photographs PHOTOGRAPH Film No. Negative No. STATUS Direction of view Reg. of State Her. Items Reg. Interim L Nominated ___ National Estate Reg. Proposed L National Trust CL RL File X Other S.A. Highways Dept. Instit. of Engineers RECOMMENDATION (A) State (B) Local X PREPARED BY HERITAGE INVESTIGATIONS

Date:

1982

HERITAGE SURVEY IDENTIFICATION SHEET ITEM

PROJECT

HERITAGE SURVEY REGION 8

Item Ref. No. 12

Krieg Brickworks and Chimney

Office Use ITEM No. DOCKET No.

HERITAGE SIGNIFICANCE

Gustav Krieg who came from Silesia, established the Nuriootpa Brickyard (later known as Krieg's Brickyard) in 1881. As the suitable clay at the site was only about a foot thick, after its use he replaced the overburden and established a vineyard. This production of wine as well as bricks has been described as "one of the rarest combinations ever likely to be encountered in Australian industry". A vineyard now completely occupies the pug hole site.

ITEM NAME:

Former or other

The brickmaking business rapidly grew as there was a considerable local demand, in particular from the wineries at Angaston Seppeltsfield and Tanunda.

The circular chimney stack with spiralling polychrome bricks appears to date from the early period of the brickyard's devel opment. The chimney has long been a landmark in Nuriootpa. The steel bracing dates from 1954, when the chimney cracked during the earthquake. The domed down-draught kilns replaced the original square kilns. Both domed kilns and chimney appear in a 1911 photograph.

The brickworks is still owned by the Krieg family and has continued to meet the constant local demand for clay building products.

LOCATION

Address Krieg St.

Town Nuriootpa

Postcode

Section 159

Hundred Nuriootpa

County

L.G.A. Angaston S.H.P. Region 8

A.M.G. Ref. 6629-II 54 31620 618450

SUBJECT

4.4

PERIOD State

Study Area 1869-84

REFERENCES

Moore, Brickmakers in South Australia ..., pp 87, 151-155; Institution of Engineers, 560; Cyclopedia of S.A., p. 309

TYPE OF ITEM

LAND Natural feature Historical site Historical Gdn.

BUILDING STRUCTURE

PHYSICAL CONDITION

Verbal

Archival photographs Cyclopedia ..., p. 309 (1909)

PHOTOGRAPH

Film No. 289

Negative No. 7

Direction of view to SW



STATUS

Reg. of State Her. Items Reg. Interim L

Nominated ___ National Estate

Reg. Proposed L

National Trust CL RL File

Other

S.A. Highways Dept. Instit. of Engineers X



RECOMMENDATION

(A) State X (B) Local

PREPARED BY

HERITAGE INVESTIGATIONS

PROJECT HERITAGE SURVEY HERITAGE SURVEY REGION 8 South Australian ITEM IDENTIFICATION SHEET 13 Item Ref. No. Heritage Act Office Use ITEM NAME: Coulthard House 1978-80 ITEM No. Former or other DOCKET No. LOCATION HERITAGE SIGNIFICANCE Address 66-70 Murray Rd. The two storeyed house was built in 1855 by William Town Nuriootpa Coulthard. Postcode 5355 The building is now a Community Centre and museum. Section 155 Coulthard was granted land in the Hundred of Nuriootpa Hundred Moorooroo in 1850. He subdivided it to create the township of County Nuriootpa. He conducted Nuriootpa's Red Lion Inn from 1850. L.G.A. Angaston D.C. S.H.P. Region 8 Coulthard is buried in Pernatta Station, not at A.M.G. Ref. 6629-II Coulthard House, having died while exploring Lake Torrens in 1858. SUBJECT 2.1 PERIOD State Study Area 1855-68 TYPE OF ITEM REFERENCES LAND Natural feature Historical site National Trust, 1650 Historical Gdn. BUILDING STRUCTURE PHYSICAL CONDITION Verbal Archival photographs H.C.B. Film 100 PHOTOGRAPH Film No. Negative No. Reg. of State Her. Items Direction of view Reg. X Interim L Nominated ___ National Estate Reg. X Proposed L National Trust CL X RL File Other S.A. Highways Dept. Instit. of Engineers RECOMMENDATION (A) State X (B) Local PREPARED BY

HERITAGE INVESTIGATIONS

HERITAGE SURVEY **IDENTIFICATION** SHEET ITEM

PROJECT HERITAGE SURVEY REGION 8

Item Ref. No.

Coulthard Memorial Church ITEM NAME: Office Use ITEM No. Former or other Uniting Church . DOCKET No.

White marble base and sand stone; with stained glass and lead light; the building is in good condition and in current use.

The congregation dates from 1854 at least, though the first building was not erected until 1901.

This church was opened on 1st November, 1936.

LOCATION

Address Cnr Memorial Ave

& Murray St. Town Nuriootpa

Postcode

Section 155

Hundred Moorooroo

County

L.G.A. Angaston

S.H.P. Region 8

A.M.G. Ref. 6629-II

SUBJECT

2.5

PERIOD State

Study Area

1929-present

REFERENCES

Barossa Valley Heritage Study file; National Trust, 1570

Teusner, Churches ..., p. 19;

Angaston and Nuriootpa Centenary Souvenir 1936

TYPE OF ITEM

LAND Natural feature Historical site Historical Gdn.

BUILDING

STRUCTURE

PHYSICAL CONDITION

Verbal

Archival photographs BVHS file

PHOTOGRAPH Direction of view Film No.

Negative No.

STATUS

Reg. of State Her. Items

Req. Interim L. Nominated ___

National Estate

Reg. Proposed L

National Trust

CL RL File X

Other

S.A. Highways Dept.

Instit. of Engineers

RECOMMENDATION

(A) State 🔲 (B) Local 🗓

PREPARED BY

HERITAGE INVESTIGATIONS

HERITAGE SURVEY IDENTIFICATION SHEET ITEM

PROJECT HERITAGE SURVEY REGION 8

Item Ref. No. 15

ITEM NAME:	Nuriootpa Sol	diers Memorial	Hall (Office Use
Former or oth	ner Nuriootpa	Institute	1	ITEM No. DOCKET No.

HERITAGE SIGNIFICANCE

Built 1924 and opened 1925 as a Memorial Hall, replacing the old Institute next door. The contractor was A. Liebich and the total cost \$27,000. It has been described (in 1932) as the largest hall (apart from that at Port Pirie) outside Adelaide.

LOCATION

46 Murray St. Address

Nuriootpa Town

Postcode 155 Section

Moorooroo Hundred

County

L.G.A. Angaston

S.H.P. Region 8

A.M.G. Ref. 6629-II

SUBJECT 2.6

PERIOD State

Study Area 1905-28

REFERENCES

Barossa Valley Heritage Study; Chronicle, August 4, 1932; Angaston and Nuriootpa Centenary Souvenir TYPE OF ITEM

LAND Natural feature Historical site Historical Gdn.

BUILDING

STRUCTURE

PHYSICAL CONDITION

Verbal

Archival photographs Centenary Souvenir (1936)

PHOTOGRAPH Direction of view Film No.

Negative No.

STATUS

Reg. of State Her. Items Reg. Interim L

Nominated [

National Estate Reg. Proposed L

National Trust

CL RL File

Other

S.A. Highways Dept.

Instit. of Engineers

RECOMMENDATION

(A) State 🔲 (B) Local 🔀

PREPARED BY

HERITAGE INVESTIGATIONS

PROJECT HERITAGE SURVEY HERITAGE SURVEY REGION 8 South Australian IDENTIFICATION SHEET 16 ITEM Item Ref. No. Heritage Act St. Boniface Anglican Church Office Use ITEM NAME: 1978-80 ITEM No. Former or other DOCKET No. LOCATION HERITAGE SIGNIFICANCE Address Murray St. This church was built in 1904 of grey stone which was Town Nuriootpa quarried at Bethany. Postcode Section 155 The extensions of porch and baptistry were built in the Hundred same stone in 1936. Moorooroo County L.G.A. Angaston S.H.P. Region 8 A.M.G. Ref. 6629-II SUBJECT 2.5 PERIOD State Study Area 1885-1904 TYPE OF ITEM REFERENCES LAND Natural feature Historical site Barossa Valley Heritage Study files; Historical Gdn. Teusner, Churches p. 16 BUILDING STRUCTURE PHYSICAL CONDITION Verbal Archival photographs PHOTOGRAPH Film No. Negative No. STATUS Reg. of State Her. Items Direction of view Reg. Interim L Nominated ___ National Estate Reg. Proposed L National Trust CL RL File Other S.A. Highways Dept. Instit. of Engineers RECOMMENDATION (A) State (B) Local X

PREPARED BY

Date:

HERITAGE INVESTIGATIONS

1982

South
Australian
Heritage
Act
1978-80

HERITAGE SI
This eard
cellar and

HERITAGE SURVEY ITEM IDENTIFICATION SHEET

PROJECT
HERITAGE SURVEY REGION 8

Item Ref. No. 17

TTEM NAME: House Office Use ITEM No. DOCKET No.

HERITAGE SIGNIFICANCE

This early farm house includes a typical "black kitchen", cellar and large fireplaces. It is a very good example of the German farm buildings of the district.

LOCATION

Address Research Rd.

Town Light Pass

Postcode Section 162

Hundred Moorooroo

County

L.G.A. Angaston

S.H.P. Region 8

A.M.G. Ref. 6729-III

54 31720 618380

SUBJECT

2.2;

4.10

PERIOD State

Study Area

REFERENCES

Young, Barossa Survey, pp 3, 124-6,184-6

TYPE OF ITEM

LAND Natural feature | Historical site | Historical Gdn.

BUILDING

STRUCTURE

PHYSICAL CONDITION

Verbal

Archival photographs

PHOTOGRAPH Direction of view Film No.

Negative No.

STATUS

Reg. of State Her. Items

Reg. Interim L Nominated

National Estate

Reg. Proposed L

National Trust

CL RL File

Other

S.A. Highways Dept.

Instit. of Engineers

RECOMMENDATION

(A) State X (B) Local

PREPARED BY

HERITAGE INVESTIGATIONS

Date: 1982

HERITAGE SURVEY ITEM IDENTIFICATION SHEET

PROJECT

HERITAGE SURVEY REGION 8

Item Ref. No. 18

ITEM NAME:

"The Willows"

Former or other Willows Private Hospital

Office Use ITEM No. DOCKET No.

HERITAGE SIGNIFICANCE

The pug cottage was built by the Scholz family in 1844-5 and added to later in stone and brick. However, the period of major building (incorporating the cottage) was in 1883 when Wilhelm Scholz, a physician and surgeon established the hospital known as "Willows Private Hospital." This he maintained at his own expense, with no outside funding for "pauper patients". The hospital could accommodate 30 patients and probably also housed the permanently employed nurses. It was well-known in S.A. and elsewhere for its successes, based largely on massage.

The surrounding land was farmed by the doctor and his family - the house now again is used as a farmhouse. It is still owned by the Scholz family.

LOCATION

Address Light Pass Rd.

Town Light Pass

Postcode

Section 175,176

Hundred Moorooroo

County

L.G.A. Angaston

S.H.P. Region 8

A.M.G. Ref. 6729-III

54 31820 618480

)	U	В	J	E	C	T	

2.1;

2.2;

2.3

PERIOD State

Study Area 1837-54; 1869-84

REFERENCES

PHOTOGRAPH

Direction of view

Barossa Valley Heritage Study file; Aldine History ..., p. 697; Cyclopedia of S.A., pp 307-308

Verbal
Archival photographs Aldine History, p.696 (1890)
Cyclopedia ... p. 308

Film No.

Negative No.

TYPE OF ITEM

LAND Natural feature Historical site Historical Gdn.

BUILDING

STRUCTURE PHYSICAL CONDITION

STATUS

Reg. of State Her. Items
Reg. Interim L

Nominated

National Estate

Reg. Proposed L

National Trust

CL RL File

Other

S.A. Highways Dept. Instit. of Engineers

RECOMMENDATION

(A) State X (B) Local

PREPARED BY

HERITAGE INVESTIGATIONS

Date: 1981

PROJECT HERITAGE SURVEY HERITAGE SURVEY REGION 8 South Australian IDENTIFICATION SHEET 19 ITEM Item Ref. No. Heritage Act ITEM NAME: Office Use Strait Gate Lutheran School 1978-80 Former or other Church Tower ITEM No. DOCKET No. LOCATION HERITAGE SIGNIFICANCE Address The original church was built in 1861 and the tower in Light Pass Town 1877. In the 1960s the church was replaced but the tower Postcode retained. 163 Section Moorooroo Hundred The first school belonging to this Congregation was County dedicated 2 May 1865; the present school, built 1914, Angaston L.G.A. served Strait Gate Lutheran Church congregation. S.H.P. Region 8 A.M.G. Ref.6729-III SUBJECT 2.5 2.6 PERIOD State Study Area 1869-84 1905-28 TYPE OF ITEM REFERENCES LAND Natural feature Historical site National Trust, 1662, 1569 Historical Gdn. Barossa Valley Heritage Study file BUILDING Teusner, Churches p. 26-27 STRUCTURE PHYSICAL CONDITION Verbal Archival photographs STATUS PHOTOGRAPH Negative No. Film No. Direction of view Reg. of State Her. Items Reg. Interim L Nominated ___ National Estate Reg. Proposed L National Trust CL RL X File X Other S.A. Highways Dept. Instit. of Engineers RECOMMENDATION (A) State (B) Local X PREPARED BY

HERITAGE INVESTIGATIONS

HERITAGE SURVEY IDENTIFICATION ITEM SHEET

PROJECT HERITAGE SURVEY REGION 8

ITEM NAME:

Farm Complex

Former or other Polst Farm

Office Use ITEM No. DOCKET No.

Item Ref. No. 20

HERITAGE SIGNIFICANCE

This farm group is of high technological interest containing very good examples of the German styled local vernacular buildings in timber, pug and stone. The whole complex is largely complete, dating from the early period of development of the Light Pass district.

LOCATION

Address Light Pass Rd.

Town Light Pass

Postcode

Section 164

Hundred Moorooroo

County

L.G.A. Angaston

S.H.P. Region 8

A.M.G. Ref. 6729-III

54 31840 618350

SUBJECT

2.2

4.10

PERIOD

State

Study Area

1855-68

REFERENCES

Young, Barossa Survey, pp. 3, 117-18, 162-3

TYPE OF ITEM

LAND Natural feature Historical site

Historical Gdn. BUILDING

STRUCTURE

PHYSICAL CONDITION

Verbal Archival photographs

Direction of view

PHOTOGRAPH

Film No.

Negative No.

STATUS

Reg. of State Her. Items

Reg. Interim L

Nominated ___

National Estate

Reg. Proposed L

National Trust

CL RL File

Other

S.A. Highways Dept.

Instit. of Engineers

RECOMMENDATION

(A) State X (B) Local

PREPARED BY

HERITAGE INVESTIGATIONS

South
Australian
Heritage
Act
1978-80
HERITAGE SI

HERITAGE SURVEY ITEM IDENTIFICATION SHEET

PROJECT
HERITAGE SURVEY REGION 8

Item Ref. No. 21

ITEM NAME: Immanuel Lutheran Church

Office Use ITEM No. DOCKET No.

HERITAGE SIGNIFICANCE

George Fife Angas donated 10 acres of land to the congregation for the first church which was built c.1850. The present church was built in 1886 and the bell tower added in 1930. The building was restored in 1950 and is a well known Barossa Valley landmark.

Former or other

LOCATION Address

Town Light Pass

Postcode

Section 169 Hundred Moorooroo

County

L.G.A. Angaston

S.H.P. Region 8

A.M.G. Ref. 6729-III 54 31860 618370

SUBJECT

2.5

PERIOD State

Study Area 1885-1904

REFERENCES

National Trust, 1568; Teusner, Churches p. 26 TYPE OF ITEM

LAND Natural feature
Historical site
Historical Gdn.

BUILDING

STRUCTURE

PHYSICAL CONDITION

Verbal Archival photographs

Direction of view

PHOTOGRAPH

Film No.

Negative No.

STATUS

Reg. of State Her. Items.
Reg. Interim L

Nominated

National Estate

Reg. Proposed L

National Trust

CL RL X File

Other

S.A. Highways Dept.

Instit. of Engineers

RECOMMENDATION

(A) State X (B) Local

PREPARED BY

HERITAGE INVESTIGATIONS

	South Australian Heritage	HERITAGE SURVEY ITEM IDENTIFICATION SHEET	PROJECT HERITAGE SURVEY REGION 8 Item Ref. No. 22
	Act 1978-80	ITEM NAME: Cottage Former or other	Office Use ITEM No. DOCKET No.
	condition, is	ICANCE ber pug cottage, although in derelict of technological interest as an example of tyle of the early Light Pass settlement.	LOCATION Address Willows Rd. Town Light Pass Postcode Section 182 Hundred Moorooroo
	,		County L.G.A. Angaston S.H.P. Region 8 A.M.G. Ref. 6729-III
			SUBJECT 2.2
	*		PERIOD State Study Area 1837-54
	REFERENCES Young, Barossa	Survey, 145, 161	TYPE OF ITEM LAND Natural feature Historical site Historical Gdn. BUILDING STRUCTURE PHYSICAL CONDITION
	Verbal Archival photogr	aphs	
	PHOTOGRAPH Direction of vie	Film No. Negative No.	STATUS Reg. of State Her. Items Reg. Interim L. Nominated National Estate Reg. Proposed L. National Trust CL RL File Other S.A. Highways Dept.
1/25.11.81			Instit. of Engineers
IIS/D4/25			RECOMMENDATION (A) State (B) Local (B) PREPARED BY HERITAGE INVESTIGATIONS Date: 1982

HERITAGE SURVEY ITEM IDENTIFICATION SHEET

Farm Complex

Former or other Sporn Farm

ITEM NAME:

HERITAGE SURVEY REGION 8

Item Ref. No. 23

Office Use ITEM No. DOCKET No.

HERITAGE SIGN	NIFICANCE
---------------	-----------

This early building group contains a number of buildings of high technological interest, constructed of timber, stone and pug and including an early blacksmith shop.

Johann Sporn, a farmer and blacksmith, arrived here in 1846, took up land and carried on with his trade. "He turned out at his shop the first reaping machine in the district, and also various other agricultural implements."

The extensions to the buildings reflect his growing affluence as a farmer (mixed) and his standing as local Councillor for many years.

LOCATION

PROJECT

Address Willow Rd.

Light Pass Town Postcode

Section 182

Hundred Moorooroo

County

L.G.A. Angaston

S.H.P. Region 8

A.M.G. Ref. 6729-III

54 31940 618510

SUBJECT

2.2;

4.1;

PERIOD State

Study Area 1837-54

REFERENCES

Young, Barossa Survey, pp. 3, 155-60;

Aldine History ..., p. 696

TYPE OF ITEM

LAND Natural feature Historical site Historical Gdn.

BUILDING

STRUCTURE

PHYSICAL CONDITION

Verbal

Archival photographs

PHOTOGRAPH Direction of view Film No.

Negative No.

STATUS

Reg. of State Her. Items Reg. Interim L

Nominated ____

National Estate

Reg. Proposed L

National Trust

CL RL File

Other

S.A. Highways Dept.

Instit. of Engineers

RECOMMENDATION

(A) State X (B) Local

PREPARED BY

HERITAGE INVESTIGATIONS

HERITAGE SURVEY **IDENTIFICATION** ITEM SHEET

PROJECT HERITAGE SURVEY REGION 8

Item Ref. No.

24

ITEM NAME:

"Mamre Brook" Homestead

Former or other

Saltram Winery.

Office Use ITEM No. DOCKET No.

HERITAGE SIGNIFICANCE

William Salter came to S.A. in 1839 and purchased this land, naming it "Mamre Brook" (Book of Genesis: Mamre) in 1844. Property was at first stocked with cattle, then sheep. First vines were planted in 1859, when Salter and his son Edward founded W. Salter and Son Pty. Ltd., with their first vintage in 1862.

Construction of the original cottage incorporated within the present homestead was 1847 (National Trust). The original homestead was a 6 roomed cottage made from local marble. The chimney of its large baking oven is one feature still intact.

LOCATION Address

Town

Postcode

678 Section

Hundred Moorooroo

County

L.G.A. Angaston

S.H.P. Region 8

A.M.G. Ref. 6729-III

54 31940 618100

SUBJECT

2.2

4.3

PERIOD State

Study Area

1837-54

REFERENCES

Barossa Valley Heritage Study; Salter, W. & Son, The Saltram Vineyard 1859-1959 (1959); McDougall, Winery Buildings; pp. 129-132

National Trust, 2324

TYPE OF ITEM

LAND Natural feature Historical site Historical Gdn.

BUILDING

STRUCTURE

PHYSICAL CONDITION

Verbal

Archival photographs

PHOTOGRAPH

Direction of view

Film No.

Negative No.

STATUS

Reg. of State Her. Items Reg. Interim L

Nominated ___

National Estate

Reg. Proposed L

National Trust

CL RL X File

Other

S.A. Highways Dept.

Instit. of Engineers

RECOMMENDATION

(A) State X (B) Local

PREPARED BY

HERITAGE INVESTIGATIONS

HERITAGE SURVEY ITEM IDENTIFICATION SHEET

HERITAGE SURVEY REGION 8

Item Ref. No.

25

ITEM NAME:

Angaston Marble Quarries

Former or other Sibley's Quarries.

Office Use ITEM No. DOCKET No.

PROJECT

HERITAGE SIGNIFICANCE

These scattered small quarries still contain relics of early lifting gear and a ruined outbuilding.

James Sibley, an orchadist, discovered the marble on his property in the 1870s. A company, formed to quarry the marble dissolved in 1880 and Sibley, then his son, William, carried on the work themselves. The quarries are noted as the source of marble for many of the monuments "to heroes of the Great War", and earlier, for thousands of gravestones. The stairway of Australia House in London was Angaston marble, which was also used in the West Australian Houses of Parliament and the South Australian War Memorial.

LOCATION Address

Town

Postcode

Section Hundred

County

L.G.A. Angaston

S.H.P. Region 8

A.M.G. Ref. 6728-IV

54 32020 617820

SUBJECT

4.2

PERIOD State

Study Area 1869-84

REFERENCES

Ziegler, Vines and orchards ..., p. 101; Angaston and Nuriootpa Centenary Souvenir 1936 TYPE OF ITEM

LAND Natural feature Historical site Historical Gdn.

BUILDING

STRUCTURE

PHYSICAL CONDITION

PHOTOGRAPH

Direction of view to SW

David Young, 1982

Archival photographs Centenary Souvenir (1936)

Negative No. 8

Reg. of State Her. Items

Reg. Interim L Nominated

National Estate

Reg. Proposed L

National Trust

CL RL File

Other

STATUS

S.A. Highways Dept. Instit. of Engineers

IIS/D4/25.11.81

Film No. 289

RECOMMENDATION

(A) State X (B) Local

PREPARED BY

HERITAGE INVESTIGATIONS

HERITAGE SURVEY ITEM IDENTIFICATION SHEET

PROJECT HERITAGE SURVEY REGION 8

Item Ref. No.

ITEM NAME: Golden Gate Mine Site

Office Use ITEM No. DOCKET No.

HERITAGE SIGNIFICANCE

The gold mine was discovered by B. Butler and S. Crisp; established in 1904; in 1907 440 tons were treated. The mine went into liquidation in 1907, but the machinery was bought by the owner of the freehold. The company which worked this area after 1907 became the Kalgoorlie Golden Gate Co. in 1908; alluvial and reef gold.

Former or other

It was flooded in 1911, in 1931 re-opened, closed in 1936. During this period a puddler was erected and a small pump installed at the 40ft. level, the upper workings being repaired.

LOCATION

Address 8kn S of

Angaston Town

Postcode

Section 810

Hundred Moorooroo

County

L.G.A. Angaston

S.H.P. Region 8

A.M.G. Ref. 6728-IV

SUBJECT

4.2

PERIOD State

Study Area

1885-1904

REFERENCES

Barossa Valley Heritage Study files; Record of Mines (attached to BVHS);

Mining Review Vols. 6, 8, 15, 52, 54;

H.Y.L. Brown, Record of the Mines of South Australia (1908)

p. 218

TYPE OF ITEM

LAND Natural feature Historical site Historical Gdn.

BUILDING

STRUCTURE

PHYSICAL CONDITION

Verbal

Archival photographs

Direction of view

PHOTOGRAPH

Film No.

Negative No.

STATUS

Reg. of State Her. Items

Reg. Interim L Nominated

National Estate

Reg. Proposed L

National Trust

CL RL File

Other

S.A. Highways Dept.

Instit. of Engineers

RECOMMENDATION

(A) State (B) Local X

PREPARED BY

HERITAGE INVESTIGATIONS

1982 Date:

HERITAGE SURVEY **IDENTIFICATION** ITEM SHEET

St. Thomas Lutheran Church

Former or other

PROJECT HERITAGE SURVEY REGION 8

Item Ref. No. 27

Office Use ITEM No. DOCKET No.

HERITAGE	SIGNIFICANCE

The Lutheran congregation originally worshipped in the school building (1856). This new church was built in 1904. The tower and bell was added in 1929.

ITEM NAME:

The pipe organ was installed and enlarged in 1929 by J.E. Dodd. It came from the Lutheran Church at Bethany and probably originates from Germany circa 1840.

The church with its prominent tower is a well known Barossa Valley landmark.

LOCATION

Cnr Duck Ponds Address

& Stockwell Rds. Stockwell

Postcode

Town

Section Pt. 209

Hundred Moorooroo

County

L.G.A. Angaston

S.H.P. Region 8

A.M.G. Ref. 6729-III 54 32090 618780

SUBJECT

2.5

PERIOD State

Study Area 1885-1904

REFERENCES

Naylor, S.A. Pipe Organs, p. 18;

Barossa Survey, 33;

National Trust 1571;

Teusner Churches ..., p. 25

TYPE OF ITEM

LAND Natural feature Historical site Historical Gdn.

BUILDING

STRUCTURE

PHYSICAL CONDITION

Verbal

Archival photographs

PHOTOGRAPH ` Direction of view Film No.

Negative No.

STATUS

Reg. of State Her. Items

Reg. Interim L Nominated ___

National Estate

Reg. Proposed L

National Trust

CL RL X File

Other

S.A. Highways Dept.

Instit. of Engineers

RECOMMENDATION

(A) State X (B) Local ...

PREPARED BY

HERITAGE INVESTIGATIONS

Date: 1982

PROJECT HERITAGE SURVEY HERITAGE SURVEY REGION 8 South Australian **IDENTIFICATION** SHEET ITEM Item Ref. No. 28 Heritage Act Office Use ITEM NAME: Former Stockwell Primary School 1978-80 ITEM No. Former or other Stockwell Public School DOCKET No. LOCATION HERITAGE SIGNIFICANCE Address The Architect was the Colonial Arch. Dept. and Builder: Stockwell Town Tim Burnett. The school was built in 1880 and opened in Postcode 1881. The cost of erection was $\frac{2}{3}$ 941/10/0. 207 Section Hundred Moorooroo County L.G.A. Angaston S.H.P. Region 8 A.M.G. Ref.6729-III SUBJECT 2.6 PERIOD State Study Area 1869-84 TYPE OF ITEM REFERENCES LAND Natural feature National Trust 318; Historical site (P.B.D. S.128; SAA, GRG 38); Historical Gdn. D. Tscharke, "Stockwell ... ", BUILDING Barossa Historic Bulletin (1974), p.3 STRUCTURE PHYSICAL CONDITION Verbal Archival photographs PHOTOGRAPH Negative No. STATUS Film No. Direction of view Reg. of State Her. Items Reg. Interim L Nominated ___ National Estate Reg. Proposed L National Trust CL RL File X Other S.A. Highways Dept. Instit. of Engineers RECOMMENDATION (A) State 🔲 (B) Local 🗓

PREPARED BY

HERITAGE INVESTIGATIONS

PROJECT HERITAGE SURVEY HERITAGE SURVEY REGION 8 South Australian ITEM IDENTIFICATION SHEET Item Ref. No. Heritage Act Office Use ITEM NAME: Stockwell Hotel 1978-80 ITEM No. Former or other DOCKET No. LOCATION HERITAGE SIGNIFICANCE Address The hotel was started in 1865, near the overland stock Town Stockwell route and main road to Blanchetown. It was completed Postcode in 1867 and its appearance is virtually unchanged. The Section 208 large stables catered for interstate teams. Also Cobb Hundred Moorooroo and Co., later Rounsevell's Coaches changed their horses County here, on the way to Truro and beyond. L.G.A. Angaston S.H.P. Region 8 The reception room was used for most social functions until A.M.G. Ref. 6729-III the Institute was built in 1911. Part of the hotel was 54 32120 618770 also used as a "cooler" for prisoners. SUBJECT 4.6 PERIOD State Study Area 1855-68 TYPE OF ITEM REFERENCES LAND Natural feature Historical site D. Tscharke, "Stockwell...", Barossa Historic Bulletin Historical Gdn. (1974) pp 5-6; BUILDING National Trust, 1667 STRUCTURE PHYSICAL CONDITION Verbal Archival photographs "Stockwell" (above ref.) p.6 (1890) PHOTOGRAPH Film No. Negative No. STATUS Direction of view Reg. of State Her. Items Reg. Interim L Nominated ___ National Estate Reg. Proposed L National Trust CL RL File X Other S.A. Highways Dept. Instit. of Engineers RECOMMENDATION

ts/D4/25.11.81

(A) State X (B) Local PREPARED BY

HERITAGE INVESTIGATIONS

ENTINGE INVESTIGATION

HERITAGE SURVEY IDENTIFICATION ITEM SHEET

PROJECT HERITAGE SURVEY REGION 8

Item Ref. No. 32

ITEM NAME:

Stockwell Flour Mill

Former or other

Office Use ITEM NO. DOCKET No.

HERITAGE SIGNIFICANCE

The flour mill has connections with the beginnings of the town of Stockwell. Samuel Stockwell owned the land and subdivided and sold the township allotments in 1854. In 1853 he had purchased another part of the same section with the intention of building a steam flour mill. It was possibly built on the site of a water-powered mill dating from about 1844. The site was chosen for the ready water supply from Stockwell Creek. The mill was completed in 1854, built by J. Kunoth and Edward Clements. Clements was also miller for many years and he bought the mill in 1872.

The wheat was ground by large mill stones, the mill being remodelled in 1890 to the Roller system. It was fuelled by charcoal.

Laucke and Sons purchased the mill in 1951 and have worked it continuously since. This firm has branches from the Barossa to Strathalbyn.

LOCATION

Address Duck Ponds Rd.,

Town

Stockwell

Postcode

208 Section

Moorooroo Hundred

County

L.G.A. Angaston

S.H.P. Region 8

A.M.G. Ref. 6729-III

54 32130 618770

SUBJECT

4.3

PERIOD State

Study Area 1837-54

TYPE OF ITEM

REFERENCES

Barossa Valley Heritage Study file; D. Tscharke, "Stockwell...," Barossa Historic Bulletin, (1974), pp 2-3

BUILDING STRUCTURE

PHYSICAL CONDITION

LAND Natural feature Historical site

Historical Gdn.

Aldine History ... p. 586 (1890) Archival photographs Tscharke (ref. above) cover; p.2 (1904)

PHOTOGRAPH Direction of view Film No.

Negative No.

STATUS

Reg. of State Her. Items Reg. Interim L

Nominated ____ National Estate

Reg. Proposed L

National Trust

CL RL X File

Other

S.A. Highways Dept.

Instit. of Engineers [

RECOMMENDATION

(A) State 🖾 (B) Local 🗀

PREPARED BY

HERITAGE INVESTIGATIONS

PROUDCI HERITAGE SURVEY HERITAGE SURVEY REGION 8 South Australian IDENTIFICATION SHEET 34 ITEM Item Ref. No. Heritage Act Office Use ITEM NAME: Former "Gawler Park" Winery 1978-80 ITEM No. Former or other Gawler River Vineyard DOCKET No. LOCATION HERITAGE SIGNIFICANCE Address The first mention of vines grown on the Gawler Park Town nr Angaston property was in 1862 established by William Green, the Postcode occupier. The stone buildings may have been built c.1863. Section 421 In 1873 there is the following description in the South Hundred Moorooroo Australian Register: County L.G.A. "...His two cellars are substantial stone buildings, Angaston S.H.P. Region 8 60 feet by 30 each, and capable of storing separately A.M.G. Ref. 6729-III 600 hogsheads..." Wine-making on the property was continued by Samuel and Walter Sage (who also had a winery in Nuriootpa), then by SUBJECT Charles Salter. Salter sold Gawler Park in 1906 and the vineyard was converted to currents by 1910. Two five-4.3 roomed cottages were there by 1902. Gawler Park has continued as a fruit-growing and pastoral concern, the cellars used for storing equipment. In 1929 PERIOD it was described as one of the show properties of the State district, as created by H.L. Hancock and the new owner, A. Thorn. Study Area 1855-68 TYPE OF ITEM REFERENCES LAND Natural feature Historical site McDougall, Winery buildings ... pp 16, 112, 133-135; Historical Gdn. Ziegler, Vines and orchards ... (1929) pp 94-95. BUILDING STRUCTURE PHYSICAL CONDITION Verbal Archival photographs STATUS PHOTOGRAPH Film No. Negative No. Reg. of State Her. Items Direction of view Reg. Interim L Nominated L National Estate Reg. Proposed L National Trust CL RL File Other S.A. Highways Dept. Instit. of Engineers

S/D4/25.11.81

RECOMMENDATION

(A) State (B) Local X

PREPARED BY
HERITAGE INVESTIGATIONS

Date: 1982

PROJECT HERITAGE SURVEY HERITAGE SURVEY REGION 8 South Australian IDENTIFICATION ITEM Item Ref. No. 35 Heritage Act Office Use ITEM NAME: "Lindsay Park" Homestead 1978-80 ITEM No. Former or other DOCKET No. LOCATION HERITAGE SIGNIFICANCE Address c.1850; c.1900 additions. Town Angaston The architect was Henry Evans with main additions by Postcode G.K. Soward. Once owned by George Fife Angas who bought Section 416 it in 1851 already built. The homestead was built for Hundred Moorooroo Henry Evans, son-in-law of George Fife Angas. Angas County was renowned as one of the founders and chief benefactors L.G.A. Angaston of South Australia. Lindsay Park, widely regarded as one S.H.P. Region 8 of South Australia's "stately homes" became Angas' A.M.G. Ref.6729-III principal residence when he arrived in the Colony in 1851 54 32260 617800 (the Evans moving to live at Evandale). SUBJECT The Angas family sold the property in 1965. 2.1; Lindsay Park is now a well-known horse stud, owned by 4.1 a syndicate and run by a manager. PERIOD State Study Area 1837-54 TYPE OF ITEM REFERENCES LAND Natural feature Historical site P. Cox & W. Stacey, The Australian Homestead, pp. 140-6; Historical Gdn. National Trust 43 BUILDING STRUCTURE PHYSICAL CONDITION Verbal Archival photographs STATUS PHOTOGRAPH Negative No. Film No. Reg. of State Her. Items Direction of view Reg. Interim L Nominated _ National Estate Reg. Proposed L National Trust CL RL File Other S.A. Highways Dept. Instit. of Engineers RECOMMENDATION

(A) State X (B) Local

HERITAGE INVESTIGATIONS

PREPARED BY

Date: 1982

HERITAGE SURVEY ITEM IDENTIFICATION SHEET

PROJECT'
HERITAGE SURVEY REGION 8

Itom Dof No

Item Ref. No. 36

ITEM NAME: "Collingrove" Homestead Complex
Former or other

Office Use ITEM No. DOCKET No.

HERITAGE SIGNIFICANCE

Built c.1856, the homestead complex, a "glorified villa" (Cyclopedia) consists of 22 rooms, stables, office and garage. It was designed by Henry Evans of Evandale, who also designed "Lindsay Park". It became renowned as the home of John Howard Angas and his family, the original dwelling being much added to. The builder is not known. It is made of "roughly squared micaceous slate quarried on the property, with quoins, sills and chimneys in soapstone". (National Trust)

LOCATION Address

Town Angaston
Postcode 5353
Section 410
Hundred Moorooroo
County Light
L.G.A. Angaston
S.H.P. Region 8
A.M.G. Ref. 6728-IV
-54 32330 617580

SUBJECT

2.1; 4.1

PERIOD State

Study Area 1855-1868

REFERENCES

National Trust, 616; Cyclopedia of S.A., pp 329-330; Historic Homesteads, pp 206-213 TYPE OF ITEM

LAND Natural feature |
Historical site |
Historical Gdn. |
BUILDING

STRUCTURE PHYSICAL CONDITION

Verbal

Archival photographs

PHOTOGRAPH

Direction of view

Film No.

Negative No.

STATUS

Reg. State Her. Items
Reg. Interim L
Nominated
National Estate

Reg. X Proposed L National Trust
CL X RL File

Other

S.A. Highways Dept. [Instit. of Engineers [

RECOMMENDATION

(A) State X (B) Local 🔲

PREPARED BY

HERITAGE INVESTIGATIONS

Date: 1982

PROJECT HERITAGE SURVEY HERITAGE SURVEY REGION 8 South Australian IDENTIFICATION ITEM SHEET Item Ref. No. Heritage Act Office Use ITEM NAME: St. Faith's Chapel 1978-80 ITEM NO. Former or other Angas Family Chapel; DOCKET No. Congregational Church LOCATION HERITAGE SIGNIFICANCE Address Eden Valley Rd. Built in 1874 by J.H. Angas for the use of the Angas Family and employees on his estate "Collingrove". Town Angaston Congregational services were held there. J.H. Angas Postcode died in 1904 and his wife donated the apse in 1906. Section 410 In 1911 it became an Anglican church and in 1940 regular Hundred Moorooroo services discontinued, but is still used by the Angas County L.G.A. Family on special occasions. Angaston S.H.P. Region 8 The building is bluestone, with timber window and door A.M.G. Ref. 6728-IV 54 32360 617570 surrounds. SUBJECT 2.1; 2.5 PERIOD State Study Area 1869-84 TYPE OF ITEM REFERENCES LAND Natural feature Historical site Teusner, Churches ..., pp 32-33; Barossa Valley Heritage Study files Historical Gdn. BUILDING STRUCTURE PHYSICAL CONDITION Archival photographs BVHS; Cyclopedia of S.A., p.329 (1909) PHOTOGRAPH STATUS Film No. Negative No. Direction of view Reg. of State Her. Items Reg. Interim L Nominated [National Estate Reg. Proposed L National Trust CL RL File Other S.A. Highways Dept. Instit. of Engineers

IIS/D4/25.11.81

(A) State X (B) Local PREPARED BY
HERITAGE INVESTIGATIONS

RECOMMENDATION

HERITAGE SURVEY IDENTIFICATION ITEM SHEET

HERITAGE SURVEY REGION 8

Item Ref. No. 38

ITEM NAME: "Tarrawatta" Woolshed Office Use ITEM No. DOCKET No.

PROJECT

HERITAGE SIGNIFICANCE

This impressive woolshed was built in 1840 on land acquired by Flaxman for the Angas family, antidating the homestead. Tarrawatta was the original head station on Angas' Barossa estate; J.H. Angas was the first Angas to live there. Tarrawatta was soon overshadowed by Lindsay Park (1851 onwards) and Collingrove (1855 onwards); it is now used as the wool room (see separate sheets for "Collingrove" and Lindsay Park").

Former or other

The original woolshed was brick and stone, with blue gum trunks cut into hexagons as a floor. This building has been extended on all sides and the roof space converted to a loft.

LOCATION

Address Angaston-Mt.

McKenzie Rd. nr Angaston

Postcode

410 Section

Moorooroo Hundred

County

Angaston L.G.A.

S.H.P. Region 8

A.M.G. Ref. 6728-IV 54 32370 617550

SUBJECT

4.1

PERIOD State

Study Area 1837-54

REFERENCES

Barossa Valley Heritage Study; National Trust, 43, 616; Sowden, Australian Woolshed pp 210-211; Chinner, Angaston Sketchbook; Australian Council of National Trusts, Historic Homesteads of Australia, Vol. 1, p. 206.

TYPE OF ITEM

LAND Natural feature Historical site Historical Gdn.

BUILDING STRUCTURE

PHYSICAL CONDITION

Verbal

Archival photographs BVHS

PHOTOGRAPH Direction of view Film No.

Negative No.

STATUS

Reg. of State Her. Items Reg. X Interim L

Nominated [

National Estate

Req. Proposed L

National Trust

CL RL File

Other

S.A. Highways Dept. Instit. of Engineers

RECOMMENDATION

(A) State 🔼 (B) Local

PREPARED BY

HERITAGE INVESTIGATIONS

HERITAGE SURVEY **IDENTIFICATION** ITEM

School

Holy Cross Lutheran Church and

PROJECT HERITAGE SURVEY REGION 8

Item Ref. No. 40

Office Use ITEM No. DOCKET No.

HERITAGE SIGNIFICANCE

Gruenberg was settled in 1853 by Germans from Hahndorf, who built the church in 1864 for \$\frac{1}{2}\$ 446. The church has typical saddle back spire. It has 2 stones, dated 1864 and 1914.

ITEM NAME:

Former or other

The 1914 87ft. high tower was erected to honour the 50th jubilee. It houses a bell. The altar is made of Angaston marble. This congregation has retained the custom of using the "Totenbahr" or bier at burials.

Of particular interest is the D.H. Lemke organ which was installed c.1869-1875. This is one of the few Lemke organs in its original site.

The small school (and first church) building (rendered) has typical German external loft entrance. It dates from 1855, when it served as church and school, until 1864.

LOCATION

Address Gruenberg

Town Moculta Postcode

Section 103

Hundred Moorooroo

County

L.G.A. Angaston

S.H.P. Region 8

A.M.G. Ref.6729-III 54 32550 618310

SUBJECT

2.5

2.6

PERIOD State

Study Area 1855-68

REFERENCES

Teusner, Churches ... p. 37; National Trust, 1507; Naylor S.A. Pipe Organs p. iv, 16; Zion Lutheran Church, Gnadenberg, 1860-1960, p.22; Angaston and Nuriootpa Centenary Souvenir 1936.

TYPE OF ITEM

LAND Natural feature Historical site Historical Gdn.

BUILDING

STRUCTURE

PHYSICAL CONDITION

Verbal


Archival photographs

PHOTOGRAPH

Film No. 289

Negative No. 10

Direction of view to SW



STATUS

Reg. of State Her. Items Reg. Interim L Nominated L

National Estate

Reg. Proposed L

National Trust

CL RL X File

Other

S.A. Highways Dept. Instit. of Engineers

RECOMMENDATION

(A) State X (B) Local ___

PREPARED BY

HERITAGE INVESTIGATIONS

1982 Date:

IIS/D4/25.11

HERITAGE SURVEY IDENTIFICATION ITEM

SHEET

ITEM NAME:

Farm Complex

Former or other

Henschke Farm

Office Use ITEM No. DOCKET No.

Item Ref. No.

HERITAGE SIGNIFICANCE

This interesting farm group is situated in an attractive valley in the old Gruenberg district. The farm was established by the Schilling family, early German settlers to the area. The long, steep roofed farmhouse was built in two stages, the first dating from the late 1850s and the second (western end) incorporating a date stone of 1877 above the kitchen door.

LOCATION

PRUJECT

Address Gnadenberg Rd.

nr Moculta

HERITAGE SURVEY REGION 8

41

Town

Postcode

Section 319

Hundred Moorooroo

County

L.G.A. Angaston

S.H.P. Region 8

A.M.G. Ref.6729-III

54 32570 618180

SUBJECT

2.2

4.1

PERIOD State

Study Area 1855-68

TYPE OF ITEM

BUILDING STRUCTURE

LAND Natural feature Historical site Historical Gdn.

PHYSICAL CONDITION

REFERENCES

Reg Munchenberg, 1982

Archival photographs

Direction of view to NW

PHOTOGRAPH

Verbal

Film No.

581

Negative No.

STATUS

Reg. of State Her. Items Reg. Interim L.

Nominated ___

National Estate

Reg. Proposed L

National Trust

CL RL File

Other

S.A. Highways Dept.

Instit. of Engineers

RECOMMENDATION

(A) State X (B) Local

PREPARED BY

HERITAGE INVESTIGATIONS

Date: 1983

IIS/D4/25.11.81

EVOOPET HERITAGE SURVEY South HERITAGE SURVEY REGION 8 Australian IDENTIFICATION ITEM SHEET 46 Item Ref. No. Heritage Act ITEM NAME: Cottage Office Use 1978-80 ITEM No. Former or other DOCKET No. LOCATION HERITAGE SIGNIFICANCE Address Lot 102 Main Rd. Moculta This Moculta town allotment was first purchased in 1866 by Town Alexander Kauffman and sold to Andreas Wuttke in 1867. The Postcode present cottage appears to date from this time. It is Section 284 of interest as part of the historical character of Moculta's Hundred Moorooroo main street and one of the oldest surviving cottages in the County town subdivision. L.G.A. Angaston S.H.P. Region 8 A.M.G. Ref.6729-III SUBJECT 2.2 PERIOD State Study Area 1855-68 TYPE OF ITEM REFERENCES Munchenberg, Valley of Smithys LAND Natural feature Schools and Spires, p. 29 Historical site Historical Gdn. BUILDING STRUCTURE PHYSICAL CONDITION Verbal Archival photographs 581 PHOTOGRAPH Film No. Negative No. STATUS Direction of view to S Reg. of State Her. Items Reg. Interim L. Nominated ___ National Estate Reg. Proposed L National Trust CL RL File Other S.A. Highways Dept. Instit. of Engineers

IS/D4/25.11.81

RECOMMENDATION

(A) State (B) Local (Control of the control of the

HERITAGE SURVEY HERITAGE SURVEY REGION 8 South Australian ITEM IDENTIFICATION 47 SHEET Item Ref. No. Heritage Act ITEM NAME: Cottage Office Use 1978-80 ITEM No. Jaehne Store Former or other DOCKET No. LOCATION HERITAGE SIGNIFICANCE Lot 104 Address Main Road This house was built by Traugott Jaehne in c.1866 and is Town Moculta one of the oldest surviving cottages in Moculta's main Postcode street subdivision. Section 284 Jaehne was a wheelwright and opened a retail store in Hundred Moorooroo County the house. This would have been one room of the house. Angaston The store also became a Post Office and for a short time L.G.A. S.H.P. Region 8 a school. A.M.G. Ref. 6729-III SUBJECT 2.2 PERIOD State Study Area 1855-68 TYPE OF ITEM REFERENCES LAND Natural feature Historical site Munchenberg, Valley of Smithys Schools and Spires, Historical Gdn. pp 30, 111-112 BUILDING STRUCTURE PHYSICAL CONDITION Verbal Reg Munchenberg, 1982 Archival photographs PHOTOGRAPH Film No. 581 Negative No. STATUS Direction of view Reg. of State Her. Items to E Reg. Interim L Nominated ___ National Estate Reg. Proposed L National Trust CL RL File Other S.A. Highways Dept. Instit. of Engineers

IIS/D4/25.11.81

RECOMMENDATION (A) State (B) Local 🛛 PREPARED BY HERITAGE INVESTIGATIONS Date: 1983

PRUJECT HERITAGE SURVEY HERITAGE SURVEY REGION 8 South Australian IDENTIFICATION 48 SHEET ITEM Item Ref. No. Heritage Act Office Use ITEM NAME: Former Blacksmith Shop 1978-80 ITEM No. Former or other DOCKET No. LOCATION HERITAGE SIGNIFICANCE Address Lot 105 This small blacksmith shop and residence was built by Main Road Town Ferdinand Benjamin Kraft, Moculta's first blacksmith, in Moculta Postcode 1867. In 1868 the ownership of the property reverted to Section 284 the original landowner Abraham Shannon who then leased it Hundred Moorooroo to an English blacksmith Eduard Cowland. Cowland County conducted a blacksmith business there from 1870 to 1872. L.G.A. Angaston The building is particularly interesting for its local S.H.P. Region 8 vernacular construction techniques, including mud brick. A.M.G. Ref. 6729-III SUBJECT 4.5 4.10. PERIOD State Study Area 1855-68 TYPE OF ITEM REFERENCES LAND Natural feature Historical site Munchenberg, Valley of Smithys Schools and Spires, Historical Gdn. pp 29-30, 123 BUILDING STRUCTURE PHYSICAL CONDITION Reg Munchenberg, 1983 Verbal Archival photographs 581 STATUS PHOTOGRAPH Negative No. Film No. to SE Reg. of State Her. Items Direction of view Reg. Interim L Nominated L National Estate Reg. Proposed L National Trust CL RL File Other S.A. Highways Dept. Instit. of Engineers

IS/D4/25.11.81

RECOMMENDATION

(A) State (B) Local (X)

PREPARED BY
HERITAGE INVESTIGATIONS

Date: 1983

HERITAGE SIGNIFICANCE

local vernacular building style.

HERITAGE SURVEY IDENTIFICATION SHEET ITEM

ITEM NAME:

House

Former or other

This house is the oldest in Moculta township. It was built

of Moculta. The land was subsequently purchased by Altmann

by August Altmann in 1858 as a farm (on land owned by G.F. Angas) prior to the establishment of the township

in 1861. It is a picturesque, well kept example of the

Altmann House

PROUECT HERITAGE SURVEY REGION 8

19 Item Ref. No.

ITEM No.

Office Use

DOCKET No.

LOCATION

Address Lot 202 Main Road

Town Moculta Postcode

Section 283

Hundred Moorooroo

County

L.G.A. Angaston

S.H.P. Region 8

A.M.G. Ref. 6729-III 54 32710 618410

SUBJECT

2.2

PERIOD State

Study Area

1855-68

REFERENCES

Munchenberg, Valley of Smithys Schools and Spires, pp 30,31

TYPE OF ITEM

LAND Natural feature Historical site Historical Gdn.

BUILDING

STRUCTURE

PHYSICAL CONDITION

Verbal

Archival photographs

Munchenberg, p. 30

PHOTOGRAPH

Film No.

581

Negative No. 9

STATUS

Reg. of State Her. Items Reg. Interim L

Nominated L

National Estate

Reg. Proposed L

National Trust

CL RL File

Other

S.A. Highways Dept.

Instit. of Engineers

RECOMMENDATION

(A) State X (B) Local

PREPARED BY

HERITAGE INVESTIGATIONS

Date:

1983



PROUDCI HERITAGE SURVEY HERITAGE SURVEY REGION 8 South Australian IDENTIFICATION ITEM SHEET Item Ref. No.50 Heritage Act ITEM NAME: Former Post Office & Store Office Use 1978-80 ITEM No. Former or other Hentschke Store DOCKET No. LOCATION HERITAGE SIGNIFICANCE Address Lot A Main St. This typical country store was built c.1880 by Ernst Town Moculta Hentschke. The Hentschke family was associated with Postcode the store for fifty nine years. Section 283 Hundred Moorooroo The building is well maintained, and a significant part of County Moculta's main street. Angaston L.G.A. S.H.P. Region 8 A.M.G. Ref. 6729-III SUBJECT 4.6 4.8 PERIOD State Study Area 1869-84 TYPE OF ITEM REFERENCES LAND Natural feature Historical site Munchenberg, Valley of Smithys Schools and Spires, p. 112 Historical Gdn. BUILDING STRUCTURE PHYSICAL CONDITION Verbal Reg Munchenberg, 1982 Archival photographs PHOTOGRAPH STATUS Film No. Negative No. 581 10 Direction of view Reg. of State Her. Items to SW Reg. Interim L. Nominated ___ National Estate Reg. Proposed L National Trust CL RL File Other IIS/D4/25.11.81 RECOMMENDATION (A) State (B) Local X PREPARED BY

> HERITAGE INVESTIGATIONS 1983

Date:

HERITAGE SURVEY IDENTIFICATION ITEM SHEET

Zion Gnadenberg Church

Former or other

ITEM NAME:

HERITAGE SURVEY REGION 8

52 Item Ref. No.

Office Use ITEM No. DOCKET No.

HERITAGE SIGNIFICANCE

By 1856 German families had settled about Parrot Hill, calling the congregation the Zion Lutheran Church and the locality, Gnadenberg (Mount Grace). The present Gothic-style bluestone church was built largely by voluntary labour in 1860, with red-gum roof beams and originally a thatched roof (replaced by galvanised iron in the 1870s.) The carpenter was E. Graetz, masons were H. Rohrlach and G. Hettner and the work was supervised by A. Binder. Pastor Heinrich Meyer was the first Pastor.

The tower was added in 1904 with a bell cast in the foundry at Apolda, Thueringen (Germany).

The Church was renovated and redecorated in 1920 and in 1953.

LOCATION

Address cnr Gnadenberg & Parrot Hill Rd.

588

Town

Postcode

Section

Hundred Moorooroo

County

L.G.A. Angaston

S.H.P. Region 8

A.M.G. Ref. 6729-III 54 32740 618120

SUBJECT

2.5

PERIOD State

Study Area 1855-68

REFERENCES

Barossa Valley Heritage Study file; Teusner, Churches ... p. 36; Zion Lutheran Church, Gnadenberg, 1860-1960 TYPE OF ITEM

LAND Natural feature Historical site Historical Gdn.

BUILDING STRUCTURE

PHYSICAL CONDITION

Verbal

Archival photographs BVHS

PHOTOGRAPH

Film No. to NE

581

Negative No.

STATUS

Reg. of State Her. Items Reg. Interim L Nominated __

National Estate

Reg. Proposed L

National Trust

CL RL File

Other

S.A. Highways Dept. Instit. of Engineers


RECOMMENDATION

(A) State X (B) Local

PREPARED BY

HERITAGE INVESTIGATIONS

Date: 1983



IIS/D4/25.11.81

HERITAGE SURVEY IDENTIFICATION ITEM

SHEET

ITEM NAME: Moculta House Ruin

Former or other "Teeneeningla"

PKUNECI HERITAGE SURVEY REGION 8

Item Ref. No.

Office Use ITEM No. DOCKET No.

HERITAGE SIGNIFICANCE

This ruinous building was described as "quite the wonder of the district.. " in its time. William and Mary Shannon started farming in the area in 1843. Joined by a son, Abraham, in 1853, they extended to 3,000 acres and Abraham built the present house as a substantial twostoried home. He called it "Teeneeningla" but the property became so identified with the district over the years it was long known as Moculta House, its walls dominating the skyline to the north east of the town of Moculta (established by Abraham Shannon in 1865).

Like other major properties this was the focus for extensive plantings and experiments with various types of fruit trees, vines and stock.

The property also included a private school (site only) and the family mausoleum (see separate sheet).

LOCATION Address

Town nr Moculta Postcode Section 271

Hundred Moorooroo

County

L.G.A. Angaston

S.H.P. Region 8

A.M.G. Ref. 6729-III 54 32810 618420

SUBJECT

2.1;

2.2;

4.1

PERIOD State

Study Area 1837-54

REFERENCES

Joy Barritt, historical notes on Shannon family and mausoleum in R. Munchenberg's possession; Manuscript history by R. Munchenberg (1982); Observer 17th May, 1862 (description of farm).

Verbal Reg Munchenberg, 1982 Archival photographs Munchenberg (1950s: house & outbuildings still in use)

PHOTOGRAPH

Film No. 581 Negative No.

Direction of view to W

TYPE OF ITEM

LAND Natural feature Historical site Historical Gdn.

BUILDING

STRUCTURE

PHYSICAL CONDITION

STATUS

Reg. of State Her. Items Reg. Interim L

Nominated [

National Estate

Reg. Proposed L

National Trust

CL RL File

Other

S.A. Highways Dept. Instit. of Engineers [

RECOMMENDATION

(A) State X (B) Local

PREPARED BY

HERITAGE INVESTIGATIONS

Date: 1982



HERITAGE SURVEY ITEM IDENTIFICATION SHEET

Shannon Mausoleum

Former or other

ITEM NAME:

HERITAGE SURVEY REGION 8

Item Ref. No. 54

DOCKET No.

Office Use

HERITAGE SIGNIFICANCE

The Shannon family started farming in this area in 1843 and became major landholders, also responsible for surveying and selling the township of Moculta. Abraham Shannon, who died in 1875, had intended to build a family mausoleum, having sent to Italy for plans. The polyhedron, a twenty-sided structure, was constructed of cut sandstone with Mintaro slate in 1877. It was built by Eliza Shannon as a memorial for her husband, Abraham, and he was re-buried there, as was his father, William, the original settler (died 1866). Twenty two other family members were also entombed there, from Edwin Shannon (died 1860) to Fannie Fairweather (died 1962). It was built to hold 80. The dome roof was added in the 1930s. The mausoleum is an unusual and finely detailed structure, and is - apart from the ruins of Moculta House - a memorial to the Shannon family.

LOCATION

ITEM No.

Address Shannon Rd.

Town nr Moculta

Postcode

Section 270

Hundred Moorooroo

County

L.G.A. Angaston

S.H.P. Region 8

A.M.G. Ref. 6729-III 54 32840 618430

SUBJECT

2.1

PERIOD State

Study Area 1869-84

REFERENCES

Joy Barritt, historical notes on Shannon family and mausoleum, in R. Munchenberg's possession; manuscript history (1982) by R. Munchenberg; Barossa Valley Heritage Study, files

TYPE OF ITEM

LAND Natural feature
Historical site
Historical Gdn.

BUILDING

STRUCTURE

PHYSICAL CONDITION

Good

Verbal Reg Munchenberg, 1982 Archival photographs

PHOTOGRAPH

Film No.

581

Negative No.

STATUS

Reg. of State Her. Items
Reg. Interim L

Nominated [

National Estate

Reg. Proposed L.

National Trust

CL RL File

Other

S.A. Highways Dept. Instit. of Engineers

RECOMMENDATION

(A) State 🗓 (B) Local 🗌

PREPARED BY

HERITAGE INVESTIGATIONS

Date: 1982



IIS/D4/25.11.81

HERITAGE SURVEY ITEM IDENTIFICATION SHEET

Apiary

Former or other Rosenzweig Apiary.

HERITAGE SURVEY REGION 8

Item Ref. No. 58

DOCKET NO.

Office Use

HERITAGE SIGNIFICANCE

"Apiarists have been operating in the district on a small scale for many years, many of the farmers having a few hives. The honey is predominantly from flowering gums and Salvation Jane.

ITEM NAME:

"Ted Rosenzweig's apiary is claimed to be the oldest known apiary still in operation.

"The hives, which originated in Germany, are known as Berlepsch-Dzierzon and the apiary is the only one of its type in operation in Australia. There are approximately 100 hives in this apiary which have been operated by the Rosenzweig family for over a century.

"The hives, most over 100 years old, are all under cover...

They nest on wooden bearer's supported from the roof timbers."

This stops attack by ants from the ground while cans of sump oil on each bearer prevents entry from above.

"These unique boxes have a door at the back with the frames suspended vertically." The hives are a permanent fixture, and were built into their present site c.1900, in an open galvanised iron roofed shed. A stone room at one end served as a separating and processing area.

LOCATION Address

Town nr Moculta

Postcode Section 822

Hundred Moorooroo

County

L.G.A. Angaston S.H.P. Region 8 A.M.G. Ref. 6729-III

SUBJECT

4.1

PERIOD

State

Study Area

1885-1904

REFERENCES

Munchenberg, Valley of Smithys, Schools and Spires, p. 18

TYPE OF ITEM
LAND Natural feature
Historical site
Historical Gdn.
BUILDING

BUILDING STRUCTURE

PHYSICAL CONDITION


Verbal Ted Rosenzweig (owner), 1983 Archival photographs

PHOTOGRAPH

Film No.

581 Negative No. 14

Direction of view to E



STATUS

Reg. of State Her. Items
Reg. Interim L.
Nominated

National Estate

Reg. Proposed L

National Trust

CL RL File

Other

S.A. Highways Dept. Instit. of Engineers

RECOMMENDATION


(A) State X (B) Local

PREPARED BY

HERITAGE INVESTIGATIONS

Date: 1983

[IS/D4/25.11.81



PROJECT
HERITAGE SURVEY REGION 8
Item Ref. No. 58a

L.G.A.

Angaston

Film No. 581
Negative No. 12
Direction of view to W



Interior view with Ted Rosenzweig

Film No. 581
Negative No. 11
Direction of view to N



Interior view showing hanging wooden bearers

Film No. 581
Negative No. 13
Direction of view to W