

HERITAGE SURVEY OF THE LOWER NORTH



Department of Environment and Planning

HERITAGE INVESTIGATIONS

HERITAGE SURVEY OF THE LOWER NORTH

(REGION 8 - SOUTH AUSTRALIA)

PART TWO

8. D.C. KAPUNDA

ITEM IDENTIFICATION SHEETS

Prepared for the Heritage Conservation Branch of the Department of Environment and Planning by John Dallwitz and Susan Marsden of Heritage Investigations, assisted by Penny Baker, Pam Carlton and Paul Stark.

Adelaide, 1983.

Funded by the South Australian Heritage Committee and the Australian Heritage Commission (National Estate Programme, 1981/2).

HERITAGE SIGNIFICANCE

HERITAGE SURVEY **IDENTIFICATION** ITEM

SHEET

Steinthal Cemetery

Former or other

During 1856 and 1857 Pastor Christoph Schondorf with 180

members of the Moravian Brethren settled at a spot which

they named Bethel. Steinthal Lutheran School was built

Bethel, owing to the overcrowding of Pastor Schondorf's

on Peter Doecke's property 3 kilometres south east of

school at Bethel. In 1872 the Steinthal School was

extended and a church congregation was formed. The

congregation prospered in the 1880s and 1890s but

amalgamated with the Bethel congregation in 1909. little cemetery where Peter and George Doecke and their wives are buried is the only substantial relic at the

ITEM NAME:

PROJECT HERITAGE SURVEY REGION 8

Item Ref. No.

1

LOCATION Address

ITEM No.

Town

Office Use

DOCKET No.

nr Bethel

Postcode

Section 328 Hundred Light

County

L.G.A. Kapunda S.H.P. Region 8

A.M.G. Ref. 6629-II

SUBJECT

2.2

PERIOD State

Study Area 1855-68

REFERENCES

complex.

National Trust 2599; Charlton, History of Kapunda, p. 19; Doecke, Saxony to South Australia, pp 32-37 TYPE OF ITEM

LAND Natural feature Historical site Historical Gdn.

BUILDING

STRUCTURE

PHYSICAL CONDITION

Verbal

Archival photographs

Direction of view

PHOTOGRAPH

Film No. to W

284

Negative No.

STATUS

Reg. of State Her. Items Reg. Interim L

Nominated ___

National Estate

Reg. Proposed L

National Trust

CL RL File X

Other

S.A. Highways Dept.

Instit. of Engineers

RECOMMENDATION

(A) State (B) Local X

PREPARED BY

HERITAGE INVESTIGATIONS

Date:

1982

HERITAGE SURVEY ITEM IDENTIFICATION

SHEET

ITEM NAME: House ruins and cemetery

Former or other Pastor Schondorf's House

HERITAGE SURVEY REGION 8 Item Ref. No.

Office Use ITEM No. DOCKET No.

PROJECT

HERITAGE SIGNIFICANCE

Bethel was the first settlement established by Moravian Brethren in South Australia, led by Pastor Christoph Schondorf (see also Bethel Lutheran Church - separate sheet) "He was an exceptionally dedicated man to have such a uniting influence on his congregation, that they were prepared to give up their established farms in the Barossa to commence again at Bethel. He organised the church, cemetery and the school. Not only did he look after the spiritual needs of his congregation, but he was their banker, adviser and go-between in many of their daily transactions regarding their farms ... By 1876 he was worn out as a result of his many duties and retired to live in the house he had built for himself $\frac{1}{2}$ mile from the church. The following year a group of parishioners broke away from the Bethel congregation and he became their spiritual leader ... Pastor Schondorf was an outstanding personality in the early history of Bethel, having dedicated his life to establish the community, its unity and survival."

Schondorf's house is now a substantial ruin, with the high pointed gables typical of the larger German houses, and a courtyard bounded on three sides. Schondorf and his family and other members of his congregation are buried in the small cemetery adjacent to the house.

LOCATION Address

nr Bethel Town

Postcode Section 260

Hundred Light County

L.G.A. Kapunda S.H.P. Region 8

A.M.G. Ref. 6629-II 54 30020 619850

SUBJECT

2.1;

2.2

PERIOD State

Study Area 1855-68

TYPE OF ITEM

REFERENCES

Doecke, Saxony to South Australia, pp 32-33

to NE

LAND Natural feature Historical site

Historical Gdn. BUILDING

STRUCTURE PHYSICAL CONDITION

Ruin, in good condition

Verbal. Archival photographs

Direction of view

PHOTOGRAPH

Film No. 284

Negative No.

Reg. of State Her. Items Reg. Interim L

Nominated ___

National Estate

STATUS

Reg. Proposed L

National Trust

CL RL File Other

S.A. Highways Dept. Instit. of Engineers



RECOMMENDATION

(A) State X (B) Local —

PREPARED BY

HERITAGE INVESTIGATIONS

Date: 1982

HERITAGE SURVEY ITEM IDENTIFICATION SHEET

Bethel Lutheran Church Complex

Former or other Moravian Brethren Lutheran Church

PROJECT
HERITAGE SURVEY REGION 8

Item Ref. No.

Office Use ITEM No. DOCKET No.

HERITAGE SIGNIFICANCE

This complex includes the church and the manse of brick and stone and a substantial cemetery.

ITEM NAME:

Between 1848 and 1852 small family groups of Moravian Brethren migrated from Saxony and settled in little groups in the Barossa Valley. In 1854 Pastor Schondorf arrived to "serve their spiritual needs". In 1856 he settled with his 180 Wendish followers at Bethel and built their first church and school.

In 1895 the present church was built by D. Both at a cost of $\not \xi 450$. 300 people attended the opening services in June 1895. In the early 1900s the congregation severed its connections with the Moravian Brethren and joined the Immanuel Synod of the Australian Lutheran Church (see also Steinthal cemetery).

LOCATION Address

Town Postcode

Section 260 Hundred Light

County

L.G.A. Kapunda

S.H.P. Region 8 A.M.G. Ref. 6629-II 54 30050 619880

SUBJECT

2.5

PERIOD State

Study Area 1885-1904

REFERENCES

Charlton, <u>History of Kapunda</u>, pp 81-82; Doecke, <u>Saxony to South Australia</u>, pp 32-35 TYPE OF ITEM

LAND Natural feature | Historical site | Historical Gdn.

BUILDING STRUCTURE

PHYSICAL CONDITION

Verbal

Archival photographs

PHOTOGRAPH Direction of view Film No. to NE

Negative No.

No.

STATUS

Reg. of State Her. Items
Reg. Interim L

Nominated ___

National Estate

Reg. Proposed L

National Trust

CL RL File

Other

S.A. Highways Dept.

Instit. of Engineers

RECOMMENDATION

(A) State X (B) Local

PREPARED BY

HERITAGE INVESTIGATIONS

Date: 1982

HERITAGE SURVEY ITEM IDENTIFICATION SHEET

TIFICATION SHEET

ITEM NAME: Dutton Memorial Church of

Former or other St. Matthew Church of England

Item Ref. No. 8
Office Use

HERITAGE SURVEY REGION 8

HERITAGE SIGNIFICANCE

Henry Dutton of "Anlaby" (see separate sheet) commissioned the church as a memorial to his wife and daughter and his uncle, F.H. Dutton (replacing an 1857 church). The church was designed by F.T. Naish and built in 1896 by Evan James and Co. of Kapunda, its cost \$\frac{1}{2}400\$ (including fittings). Extensions were made in 1907.

Apart from its associations with the Dutton family, the church is of considerable intrinsic significance; its interior is one of the most splendid in the country districts of South Australia, and is highly ornate. Its fittings include intricately carved wooden fretwork, silver altar fittings and marble font.

The church is of stone with brick buttresses and brick string course and imported Marseilles terra cotta tiles.

LOCATION Address

ITEM NO.

DOCKET No.

PROJECT

Caroline St.
Town Hamilton

Postcode 5373 Section 1195

Hundred Waterloo

County

L.G.A. Kapunda

S.H.P. Region 8 A.M.G. Ref. 6629-I

54 30450 621100

SUBJECT

2.1

2.5

4.10

PERIOD State

Study Area 1885-1904

REFERENCES

National Trust, 2221;

Charlton, History of Kapunda;

Ngaiawang Folk Province, pp 205-212;

Rev. L.P.G. Smith, A short history of the Dutton

Memorial Church ...

TYPE OF ITEM

LAND Natural feature | Historical site |

Historical Gdn.

BUILDING

STRUCTURE

PHYSICAL CONDITION

Verbal

Archival photographs Heritage Conservation Branch (files)

PHOTOGRAPH

Direction of view

Film No.

Negative No.

STATUS

Reg. of State Her. Items

Reg. X Interim L Nominated

National Estate

National Estate

Reg. X Proposed L

National Trust

CL 🛛 RL 🔲 File 🔲

Other

S.A. Highways Dept.

Instit. of Engineers

RECOMMENDATION

(A) State X (B) Local I

PREPARED BY

HERITAGE INVESTIGATIONS

Date: 1982

PROJECT HERITAGE SURVEY South HERITAGE SURVEY REGION 8 Australian IDENTIFICATION ITEM SHEET Item Ref. No. 11 Heritage Act Office Use ITEM NAME: Scotty's Grave 1978-80 ITEM No. Former or other DOCKET No. LOCATION HERITAGE SIGNIFICANCE Address This is an interesting relic of the hazards of the small N of Allendale Town pioneers as well as the large, and its subsequent care Postcode is due to the sustained interest of a local community in Section 1587 Hundred Kapunda James Burnett ("Scotty") was hutkeeper on Baker and County Newland's station. He also owned a horse and cart and L.G.A. Kapunda bought and sold and carried goods for the other station S.H.P. Region 8 hands. In August 1846 he was drowned while crossing the A.M.G. Ref. 6629-II flooded River Light in his cart. A tombstone and a fence 54 30620 620410 were provided for his burial place following a subscription among the station hands with whom he had been a "general SUBJECT favourite". Another man, Carroll, who had drowned 2 years 2.1 earlier was also buried there. The present fence and tombstone were erected in 1885 after subscriptions were received following publicity in the Kapunda Herald. Repairs and repainting were also paid for by Kapunda people in subsequent years. PERIOD State Study Area 1837-54; 1885-1904 TYPE OF ITEM REFERENCES LAND Natural feature Historical site Noye, "Chronicle of History", pp. 9-11 Historical Gdn. BUILDING STRUCTURE PHYSICAL CONDITION Verbal Archival photographs STATUS PHOTOGRAPH Negative No. Film No. Reg. of State Her. Items Direction of view Reg. Interim L Nominated ___ National Estate Reg. Proposed L National Trust CL RL File Other S.A. Highways Dept. Instit. of Engineers IIS/D4/25.11.81 RECOMMENDATION (A) State X (B) Local PREPARED BY

HERITAGE INVESTIGATIONS

1982

Date:

HERITAGE SURVEY South Australian ITEM Heritage Act ITEM NAME: . Road Bridge 1978-80 Former or other HERITAGE SIGNIFICANCE This Bridge crosses a tributary over the Ross Ck on the Tarlee-Kapunda Road. The arch of masonry construction is on a skew with regard to the direction of traffic. The skew arch bridge is now on a side track. It was redecked in concrete in 1937.

HERITAGE SURVEY REGION 8 IDENTIFICATION SHEET Item Ref. No. 12 Office Use

LOCATION

ITEM No.

Postcode

DOCKET No.

Address nr Kapunda Town

Section Adj. 101 Hundred Kapunda

Light County Kapunda L.G.A.

S.H.P. Region 8 A.M.G. Ref. 6629-II 54. 30590 619950

SUBJECT

4.7

PERIOD State

Study Area 1869-84

REFERENCES

S.A. Highways Dept. 763

TYPE OF ITEM

LAND Natural feature Historical site Historical Gdn.

BUILDING STRUCTURE

PHYSICAL CONDITION

Verbal

Archival photographs

PHOTOGRAPH Direction of view Film No.

to NE

Negative No. 289

13

STATUS

Reg. of State Her. Items Reg. Interim L

Nominated ___

National Estate
Reg. Proposed L

National Trust

CL RL File Other

S.A. Highways Dept.

Instit. of Engineers

RECOMMENDATION

(A) State (B) Local X

PREPARED BY

HERITAGE INVESTIGATIONS

1982 Date:

EVOOTOT HERITAGE SURVEY HERITAGE SURVEY REGION 8 South Australian 13 IDENTIFICATION ITEM SHEET Item Ref. No. Heritage Act Kapunda Cemetery ITEM NAME: Office Use 1978-80 ITEM No. Former or other DOCKET No. LOCATION HERITAGE SIGNIFICANCE Address Town This interesting cemetery contains the graves of many Postcode locally and state known identities, including that of 1483A Section John Hill, Bosun of the "Buffalo". His gravestone notes Kapunda Hundred that he hoisted the flag at the old gum tree in 1836. County Kapunda L.G.A. S.H.P. Region 8 A.M.G. Ref. 6629-II 54 30650 619920 SUBJECT 1.4 2.1 PERIOD State Study Area TYPE OF ITEM REFERENCES LAND Natural feature Historical site Historical Gdn. BUILDING STRUCTURE PHYSICAL CONDITION Rob Charlton, 1983 Verbal Archival photographs PHOTOGRAPH Film No. Negative No. STATUS Direction of view Reg. of State Her. Items Reg. Interim L Nominated ___ National Estate Reg. Proposed L National Trust CL RL File Other S.A. Highways Dept. Instit. of Engineers RECOMMENDATION (A) State X (B) Local PREPARED BY HERITAGE INVESTIGATIONS 1983 Date:

HERITAGE SURVEY IDENTIFICATION ITEM SHEET

Former or other

ITEM NAME:

Ross Creek Bridge

Road Bridge

Office Use ITEM No. DOCKET No.

HERITAGE SURVEY REGION 8

HERITAGE SIGNIFICANCE

This bridge over Ross Creek is unusual with three arcuated spans - it is constructed of shale rubble with picked sandstone dressings. It would appear complete and in reasonable order. Five tie bolts pass right through the bridge and are attached to large cast iron plates, thus preventing spreading of the walls.

Built c.1869 this is the only triple masonry arch bridge known in South Australia.

LOCATION

Item Ref. No.

Address

2 kms W Town Kapunda

Postcode

Section 1488/1491

Hundred Kapunda Light

County

Kapunda L.G.A.

S.H.P. Region 8

A.M.G. Ref. 6629-II 54 30640 619780

SUBJECT

4.7 4.10

PERIOD State

Study Area 1869-84

REFERENCES

S.A. Highways Dept. 9260; Institution of Engineers 715; National Trust 2239; Highway Dec. 1980; Ngaiawang Folk Province, pp 242, 243

Verbal

Archival photographs


TYPE OF ITEM LAND Natural feature

Historical site Historical Gdn.

BUILDING STRUCTURE

PHYSICAL CONDITION

Good



STATUS

Reg. of State Her. Items Reg. Interim L

Nominated ___

National Estate

Reg. Proposed L National Trust

CL X RL File

S.A. Highways Dept. Instit. of Engineers X

RECOMMENDATION

(A) State X (B) Local

PREPARED BY

HERITAGE INVESTIGATIONS

1982

	South Australian Heritage	HERITAGE SURVEY ITEM IDENTIFICATION SHEET	HERITAGE SURVEY REGION 8
	Act 1978-80	ITEM NAME: Railway Bridge Former or other	Office Use ITEM No. DOCKET No.
	substantial stommost significan It was built in first with a time structure. The	I railway bridge is supported on four ne pylons and has been described as "The trailway bridge in the region" (Ngaiawang) 1859 for the Adelaide to Kapunda railway, at mber arch and rebuilt in 1867 with steel original abutments remain in good condition tructure is a significant early bridge.	LOCATION Address Town Postcode Section 1409 Hundred Kapunda County L.G.A. Kapunda S.H.P. Region 8 A.M.G. Ref. 6629-II 54 30650 619550 SUBJECT 4.7 4.10 PERIOD State Study Area 1855-68
	Railway Plans R	Engineers, 686A and B; oom: 61/271 (1859) 3204/274 (1867); Province, p. 244	TYPE OF ITEM LAND Natural feature Historical site Historical Gdn. BUILDING STRUCTURE PHYSICAL CONDITION Good
11S/D4/25.11.81	PHOTOGRAPH	Ngaiawang Folk Province, p. 243	STATUS Reg. of State Her. Items Reg. Interim L Nominated National Estate Reg. Proposed L National Trust CL RL File Other S.A. Highways Dept. Instit. of Engineers RECOMMENDATION (A) State (B) Local PREPARED BY HERITAGE INVESTIGATIONS Date: 1982

HERITAGE SURVEY IDENTIFICATION SHEET ITEM

Road Bridge

Former or other

ITEM NAME:

HERITAGE SURVEY REGION 8

Item Ref. No. 18

Office Use ITEM No. DOCKET No.

LOCATION HERITAGE SIGNIFICANCE

The bridge was built in 1867 by Braidwood(?) and Wise of Norwood. The steelwork was constructed by Hawke and Co. of Kapunda, possibly somewhat later. It is a triple span steel plate girder structure with masonry abuttments and piers, with roller bearings at expansion joints. It was bypassed in c.1972 (Kapunda to Gawler Road).

Address River Light

nr Kapunda Town

Postcode

Section 1413

Hundred Belvidere

County Light L.G.A.

Kapunda S.H.P. Region 8

A.M.G. Ref. 6629-II 54 30770 619530

SUBJECT

4.7

4.10

PERTOD State

Study Area 1855-68

REFERENCES

Institution of Engineers 717; S.A. Highways Dept. 74; Ngaiawang Folk Province, p. 242 TYPE OF ITEM

LAND Natural feature Historical site Historical Gdn.

BUILDING

STRUCTURE

STATUS

PHYSICAL CONDITION

Verbal

Archival photographs

PHOTOGRAPH Direction of view Film No.

to NE

246

Negative No.

Reg. of State Her. Items Reg. Interim L

Nominated ___

National Estate Reg. Proposed L


National Trust

CL RL File

Other

S.A. Highways Dept.

Instit. of Engineers X



RECOMMENDATION

(A) State X (B) Local

PREPARED BY

HERITAGE INVESTIGATIONS

Date: 1982

South Australian Heritage	HERITAGE SURV	VEY CATION SHEET	HERITAGE SURVEY REGION 8 Item Ref. No. 20
Act 1978-80	ITEM NAME: Form	er School	Office Use ITEM No. DOCKET No.
a combined sch	Sara and Dunstan erectool and residence c.18	80; the schoolroom	LOCATION Address Town Allendale Nth Postcode Section 1560
almost origina	l and well maintained	as a residence.	Hundred Kapunda County L.G.A. Kapunda S.H.P. Region 8 A.M.G. Ref. 6629-II
			SUBJECT 2.6
			PERIOD State
DEFEDENCES N	abianal museb 2220		Study Area 1869-84 TYPE OF ITEM
REFERENCES N	ational Trust, 2228		LAND Natural feature Historical site Historical Gdn. BUILDING STRUCTURE PHYSICAL CONDITION
Verbal Archival photog	graphs	3	
PHOTOGRAPH Direction of v	Film No.	Negative No.	Reg. of State Her. Items Reg. Interim L. Nominated National Estate Reg Proposed L. National Trust CL RL X File Other S.A. Highways Dept
IIS/D4/25.11.81			Instit. of Engineers
/SII			RECOMMENDATION (A) State (B) Local X PREPARED BY HERITAGE INVESTIGATIONS Date: 1981

	South Australian Heritage	HERITAGE SURVEY ITEM IDENTIFICATION SH	HERITAGE SURVEY REGION 8 Item Ref. No. 22
	Act 1978-80	ITEM NAME: Wheatsheaf Hotel Former or other	Office Use ITEM No. DOCKET No.
	built as a hote were various ex 1976. "had a remarkab	CANCE by W. Farrer in 1855, this was original on the main road to Burra Mine. tensions and restoration was carried the record in that it remained in the Robertsons) for a hundred years".	There Postcode d out in Section 1560 Hundred Kapunda County
		•	SUBJECT 4.6
			PERIOD State Study Area 1855-68
	REFERENCES National Trust, Charlton, Histo	2225 ry of Kapunda,pp128, 131 (quote)	TYPE OF ITEM LAND Natural feature Historical site Historical Gdn. BUILDING STRUCTURE PHYSICAL CONDITION
	Verbal Rob Cha Archival photogr		
11S/D4/25.11.81	PHOTOGRAPH Direction of vie	Film No. Negative	Reg. of State Her. Items Reg. Interim L Nominated National Estate Reg. Proposed L National Trust CL RL File X Other S.A. Highways Dept. Instit. of Engineers RECOMMENDATION (A) State X (B) Local PREPARED BY HERITAGE INVESTIGATIONS Date: 1981

	South Australian Heritage Act 1978-80	HERITAGE SURVEY ITEM IDENTIFICATION SHEET	HERITAGE SURVEY REGION 8 Item Ref. No. 23
		ITEM NAME: House Former or other Bienke House	Office Use ITEM No. DOCKET No.
	with a kitchen	red house has two rooms below and four above, wing. It was built c.1860 and is beautifully ng Allen Creek.	LOCATION Address Town Allendale North Postcode Section 1561 Hundred Kapunda County L.G.A. Kapunda S.H.P. Region 8 A.M.G. Ref. 6629-II 54 30820 620270
	v		SUBJECT 2.2
			PERIOD State Study Area 1855-68
	REFERENCES National Trust,		TYPE OF ITEM LAND Natural feature Historical site Historical Gdn. BUILDING STRUCTURE PHYSICAL CONDITION
115/D4/25.11.81	Verbal R Archival photogr PHOTOGRAPH Direction of vie	Film No. Negative No.	STATUS Reg. of State Her. Items Reg. Interim L. Nominated . National Estate Reg. Proposed L. National Trust CL RL File Other S.A. Highways Dept. Instit. of Engineers .
II	2		(A) State X (B) Local PREPARED BY HERITAGE INVESTIGATIONS Date: 1983

HERITAGE SURVEY HERITAGE SURVEY REGION 8 South Australian ITEM IDENTIFICATION SHEET Item Ref. No. Heritage Act Office Use ITEM NAME: . Marble Quarries and Works 1978-80 ITEM No. Relics Former or other DOCKET No. Kapunda Marble Company LOCATION HERITAGE SIGNIFICANCE Address These two quarries are best-known as a source of marble for NE of Kapunda Town the South Australian Houses of Parliament (see also separate sheet - Marble Quarry, Item Ref. No. 38). Quarrying began Postcode in 1870 (used for other buildings) but the major period of Section 11 development was in the 1880s when the Kapunda Marble Hundred Kapunda Company gained the contract for the Houses of Parliament. County The largest quarry (AMG Ref. 1) which was worked later, L.G.A. Kapunda S.H.P. Region 8 contains a timber lifting apparatus (and rubbish). The A.M.G. Ref. 6629-II 1. 54 30950 620220 smaller quarry (AMG Ref. 2) (across the road) is adjacent to the quarry works; these include a circular 54 30950 620180 chimney, engine foundations and other masonry fragments. SUBJECT Part of the draught flue survives. (Two steam-engines were described in 1884). The marble was used as flux by 4.2 B.H.P. in the 1890s, then the quarries closed and the . equipment was sold. PERIOD State Study Area 1869-84 TYPE OF ITEM REFERENCES LAND Natural feature Historical site Ngaiawang Folk Province, pp 236-238; Historical Gdn. Charlton, History of Kapunda, p. 120; BUILDING Jensen, Barossan Foundations, p. 47; STRUCTURE National Trust, 2230 PHYSICAL CONDITION Verbal Archival photographs 291 PHOTOGRAPH STATUS Film No. Negative No. Reg. of State Her. Items Direction of view to SW Reg. Interim L Nominated ___ National Estate Reg. Proposed L National Trust CL RL X File S.A. Highways Dept. Instit. of Engineers

IIS/D4/25.11.81

RECOMMENDATION

(A) State X (B) Local PREPARED BY HERITAGE INVESTIGATIONS

Date: 1982

HERITAGE SURVEY ITEM IDENTIFICATION SHEET

Homestead Complex

Former or other

ITEM NAME:

"Khiyam", "Albavale"

PROJECT
HERITAGE SURVEY REGION 8

Item Ref. No.

27

Office Use
ITEM No.
DOCKET No.

HERITAGE SIGNIFICANCE

This imposing house (then named "Albavale") was the home of James White, Kapunda's first auctioneer and patron of several clubs and societies. He was elected as Member of Parliament and was the subject of stormy political attacks in the local press being described as a "land jobber" and "land robber" and "crusher of the poor man" by his opponents in the 1860s. In the 1880s as landlord of the Baker's Flat area, he was thrown into the River Light and his nephew pelted with rotten eggs by dissenting occupiers during a long period of civil disorder when attempts were made to fence off and evict the Irish families.

LOCATION Address

Town

Postcode

Section

1511 Kapunda

Hundred County L.G.A.

Kapunda

S.H.P. Region 8

A.M.G. Ref. 6629-II

54 31020 619940

SUBJECT

2.1

PERIOD State

Study Area 1869-84

REFERENCES

Charlton, <u>History of Kapunda</u>, pp 43, 95-96, 130, 134, 141

TYPE OF ITEM

LAND Natural feature Historical site Historical Gdn.

BUILDING

STRUCTURE

PHYSICAL CONDITION

Verbal

Archival photographs

Direction of view

PHOTOGRAPH

Film No. to E

580

Negative No.

1 STATUS

Reg. of State Her. Items
Reg. Interim L

Nominated ___

National Estate

Reg. Proposed L

National Trust

CL RL File

Other

S.A. Highways Dept.

Instit. of Engineers

RECOMMENDATION

(A) State 🛛 (B) Local 🔲

PREPARED BY

HERITAGE INVESTIGATIONS

Date:

1983

HERITAGE SIGNIFICANCE

HERITAGE SURVEY IDENTIFICATION SHEET ITEM

Road Bridge

Former or other

This steel bridge on the Kapunda-Truro Road was manufactured

between 1877 and 1879 by P. McLaren and C.S. Baillie. It is

by Hawke and Co. of Kapunda and appears to have been built

one of the several interesting and substantial bridges

ITEM NAME:

surviving in the vicinity of Kapunda.

PRUJECT HERITAGE SURVEY REGION 8

Item Ref. No.

29

LOCATION

Office Use

DOCKET No.

ITEM No.

Address River Light

nr Kapunda Town

Postcode

Section 1456

Hundred Kapunda

Light County

Kapunda L.G.A.

S.H.P. Region 8

6629-II A.M.G. Ref. 54 31140 619680

SUBJECT

4.7

PERIOD State

Study Area 1869-84

REFERENCES

S.A. Highways Dept. 9092;

Ngaiawang Folk Province, p. 242;

Jensen, Colonial Architecture ..., p. 719

(S.A. Register 27/6/1877 and Government Gazette 4/6/77)

TYPE OF ITEM

LAND Natural feature

Historical site

Historical Gdn.

BUILDING STRUCTURE

PHYSICAL CONDITION

Verbal

IIS/D4/25.11.81

Archival photographs

Direction of view

PHOTOGRAPH

Film No.

to S

577

Negative No.

10

STATUS

Reg. State Her. Items

Nominated _

National Estate

Reg. Proposed L

National Trust

CL RL File

Other

S.A. Highways Dept.

Instit. of Engineers

RECOMMENDATION


(A) State X (B) Local

PREPARED BY

HERITAGE INVESTIGATIONS

Date:

1982



HERITAGE SURVEY ITEM IDENTIFICATION SHEET

St. Johns Church & Reformatory
Ruins

Former or other

ITEM NAME:

HERITAGE SURVEY REGION 8

Item Ref. No. 30

Office Use ITEM No. DOCKET No.

HERITAGE SIGNIFICANCE

The original building to house both the priest and the church was begun in 1850, but the gold rush in Victoria delayed completion until 1854. The portion used as a church has been demolished.

In 1863 the Catholic Church built a place of worship in Kapunda, so St. John's became a school. In 1897 it was extended, under the direction of Mother Mary McKillop, and became a girls' reformatory. In 1909 it was abandoned; consequently de-roofed in the 1950s.

The surviving substantial walls and distinctive palm tree are a well known landmark, prominently sited overlooking the later cemetery.

LOCATION

Address

Town St. Johns
via Kapunda

Postcode

Section 1451A

Hundred Belvidere

County

L.G.A. Kapunda

S.H.P. Region 8

A.M.G. Ref. 6629-II 54 31150 619470

SUBJECT

2.5

2.6

PERIOD State

Study Area 1837-54; 1885-1904

REFERENCES

National Trust 2123; Charlton, <u>History of Kapunda</u>, pp. 74-76 Ngaiawang Folk Province pp 186-193

Verbal

TYPE OF ITEM

LAND Natural feature Historical site Historical Gdn.


BUILDING

STRUCTURE

PHYSICAL CONDITION

Archival photographs

PHOTOGRAPH Film No. 577 Negative No.



STATUS

11

Reg. of State Her. Items
Reg. Interim L

Reg. Inte

National Estate

Reg. Proposed L

National Trust

CL RL File

Other

S.A. Highways Dept. Instit. of Engineers

RECOMMENDATION

(A) State 🔼 (B) Local 🗀

PREPARED BY

HERITAGE INVESTIGATIONS

Date: 1982

HERITAGE SURVEY IDENTIFICATION ITEM SHEET

House

Rogers House

PROUDEL HERITAGE SURVEY REGION 8

Item Ref. No.

Office Use ITEM No. DOCKET No.

HERITAGE SIGNIFICANCE

This property was taken up by a Cornish family, the Rogers. It was built in approximately 1856 and occupied by the Rogers family until 1956 when it was sold to the father of one of the present owners Mrs. R. Betterman (nee Schulz). The imposing two storey house is of characteristic Cornish design and built of dressed local stone. The metalwork and nails used in the construction were brought out from England with the family.

ITEM NAME:

Former or other

LOCATION Address

Town Postcode

1445 Section Belvidere Hundred

County

Kapunda L.G.A.

S.H.P. Region 8

6629-II A.M.G. Ref. 54 31100 619400

SUBJECT

2.2

PERIOD State

Study Area 1855-69

REFERENCES

1983, Verbal information obtained by Mrs. R. Betterman Archival photographs Miss Rogers

TYPE OF ITEM

LAND Natural feature Historical site Historical Gdn.

BUILDING STRUCTURE

PHYSICAL CONDITION

PHOTOGRAPH

Verbal

Direction of view

Film No.

to S

577 Negative No.

15

Reg. of State Her. Items Reg. Interim L

Nominated L National Estate

Reg. Proposed L

National Trust

CL RL File

Other

STATUS

S.A. Highways Dept. Instit. of Engineers



RECOMMENDATION

(A) State X (B) Local 🗌

PREPARED BY

HERITAGE INVESTIGATIONS

Date: 1982

HERITAGE SURVEY IDENTIFICATION ITEM SHEET

"Anlaby" homestead group

Former or other

ITEM NAME:

HERITAGE SURVEY REGION 8

Item Ref. No. 33

Office Use ITEM No. DOCKET No.

HERITAGE SIGNIFICANCE

"Anlaby" is a group of buildings unusual in S.A. for their cohesion and village atmosphere. Like other major homesteads Anlaby was added to over a long period of time; the first part being built in 1840, soon after the run was taken up by F.H. Dutton. This formed the nucleus of an enormous run, part leasehold, which Dutton established, as reflected in the complex of buildings about the homestead. Additions to the homestead include the west front (designed by Bagot 1908) and the library (Milne, 1928). Anlaby was the 1st merino and clydesdale stud in S.A. and notable also as staging point for explorers Sturt, then McKinlay.

Most of the complex dates from 1890. It includes about 7 houses, courtyard, woolshed and meat house, large gardens and a folly, and an interesting fruit house with double insulating roof, office and groom's quarters and shearers' quarters.

LOCATION Address

Town

Postcode

1291 & 1275 Section Hundred Waterloo

County

Kapunda L.G.A.

S.H.P. Region 8 A.M.G. Ref. 6629-I 54 31260 621140

SUBJECT

2.1

4.1

PERIOD State

Study Area 1837-54; 1885-1904

REFERENCES

National Trust, 921; Advertiser, 14th December, 1977; Cockburn, Pastoral Pioneers; S.A. Archives, 1324/67

TYPE OF ITEM

LAND Natural feature Historical site Historical Gdn.

BUILDING STRUCTURE

PHYSICAL CONDITION

Verbal

Archival photographs

PHOTOGRAPH Direction of view Film No.

290

Negative No.

STATUS

Other

Reg. of State Her. Items Reg. Interim L Nominated L

National Estate

Reg. Proposed L

National Trust

CL RL File

S.A. Highways Dept.

Instit. of Engineers



RECOMMENDATION

(A) State X (B) Local

PREPARED BY

HERITAGE INVESTIGATIONS

Date:

1982




PROJECT
HERITAGE SURVEY REGION 8
Item Ref. No. 33a

L.G.A.


Stable courtyard

Film No. 290
Negative No. 1
Direction of view



Homestead balcony and folly

Film No. 290
Negative No. 3
Direction of view



Woolshed

Film No. 290
Negative No. 7
Direction of view

	South Australian Heritage	HERITAGE SURVE	Y TION SHEET	HERITAGE SURVEY REGION 8 Item Ref. No. 34
-	Act 1978-80	ITEM NAME: Brewery Former or other	7 Ruins	Office Use ITEM No. DOCKET No.
	brewery at Gawl Brewery was ope of the early So	otheringham's in conjunct er. Later bought by And ened c.1860 and closed c. buth Australian country k archaeological interest.	drew Thomson. The 1900. It is one	LOCATION Address St. Johns Town via Kapunda Postcode Section 1519 Hundred Kapunda County L.G.A. Kapunda S.H.P. Region 8 A.M.G. Ref. 6629-II 54 31170 619830
	,	•	e de la companya de l	SUBJECT 4.3
	· · · · · · · · · · · · · · · · · · ·			PERIOD State Study Area 1855-68
	REFERENCES Charlton, Histo	ory of Kapunda, p. 121; 2231		TYPE OF ITEM LAND Natural feature Historical site Historical Gdn. BUILDING STRUCTURE PHYSICAL CONDITION
	Verbal Archival photogr	aphs		·
IIS/D4/25.11.81	PHOTOGRAPH Direction of vie	Film No.	Negative No.	Reg. of State Her. Items Reg. Interim L. Nominated National Estate Reg. Proposed L. National Trust CL RL File X Other S.A. Highways Dept. Instit. of Engineers
IIS/D		•		RECOMMENDATION (A) State X (B) Local PREPARED BY HERITAGE INVESTIGATIONS
				Date: 1981

HERITAGE SURVEY HERITAGE SURVEY REGION 8 South Australian IDENTIFICATION ITEM SHEET 39 Item Ref. No. Heritage Act ITEM NAME: Kalimna Winery Complex Office Use 1978-80 ITEM No. Former or other DOCKET No. LOCATION HERITAGE SIGNIFICANCE Address Kalimna Road Kalimna Vineyard was developed by D. and J. Fowler, Town wholesale grocers of Adelaide in 1892-3, and "substantial Postcode stone cellars were built on a hillside" in 1895. Constructed Section 70 and 75 on a sloping site, these cellars had one underground drive Hundred Belvidere for maturing wines, and a storage capacity of 120,000 County gallons. This capacity was increased in 1898, and the L.G.A. D.C. Kapunda building developed to accommodate other technological S.H.P. Region 8 refinements. 6629-II A.M.G. Ref. The internal structure of Kalimna has not been much altered. 54 31480 618730 "It is a large and fine example of an 1890s gravity feed winery". Brick and concrete fermenting vats with marble SUBJECT number plates. Stone exterior walls in good condition, though the 1920s office walls have collapsed. 4.1 In 1903 largest single vineyard in S.A. Bought by Penfolds in 1945 and since then used mainly for storage (wine casks, etc.) PERIOD State Study Area 1885-1904 TYPE OF ITEM REFERENCES LAND Natural feature Historical site McDougall, Winery buildings...(1980) pp 35-37 (quote): Historical Gdn. Ziegler, Vines and orchards... (1929) pp 127-130 BUILDING STRUCTURE PHYSICAL CONDITION Good Verbal Archival photographs PHOTOGRAPH Film No. Negative No. STATUS Reg. of State Her. Items Direction of view Reg. Interim L Nominated ___ National Estate Reg. Proposed L National Trust CL RL File Other S.A. Highways Dept. Instit. of Engineers [

IIS/D4/25.11.81

RECOMMENDATION

(A) State (B) Local (PREPARED BY HERITAGE INVESTIGATIONS

Date: 1982

	South Australian Heritage	HERITAGE SURVEY	ION SHEET	HERITAGE SURVEY REGION 8 Item Ref. No. 42
	Act 1978-80	ITEM NAME: Pilgri Former or other	ms' Lutheran Church	Office Use ITEM No. DOCKET No.
	HERITAGE SIGNIF	ICANCE		LOCATION Address
	Evangelical still used a group of founded the The separate 1854 and a vestry 9' x	second-oldest church in Lutheran Church in Austr as a Lutheran Church. about seventy Lutherans of settlement of Ebenezer e e congregation of Neukiro stone church measuring 20 11', roofed with straw w iron roof was constructed	ealia dedicated and of Wendish origin early in 1852. The was formed in o' x 40' with a was built in 1859.	Town Neukirch Postcode Section 342 Hundred Belvidere County L.G.A. Kapunda S.H.P. Region 8 A.M.G. Ref. 6729-III 54 31710 619100
	stone slab	floor replaced with concr the addition of the porch ovations and refurnishing ubstantially complete.	rete.	SUBJECT 2.5
		y significant in the earl urch in Australia.	y history of the	PERIOD State
	(40) 0.0			Study Area 1855-68
	REFERENCES National Tr Pilgrims Ch	ust, 1563 urch, Neukirch 1859-1959,	centenary booklet	TYPE OF ITEM LAND Natural feature Historical site Historical Gdn. BUILDING STRUCTURE PHYSICAL CONDITION
	Verbal Archival photogr	aphs		
IIS/D4/25.11.81	PHOTOGRAPH Direction of vie	Film No.	Negative No.	STATUS Reg. of State Her. Items Reg. Interim L Nominated National Estate Reg. Proposed L National Trust CL RL X File Other S.A. Highways Dept. Instit. of Engineers
IIS/D4,				RECOMMENDATION (A) State (B) Local PREPARED BY HERITAGE INVESTIGATIONS

Date:

1981

FRUUTICA HERITAGE SURVEY HERITAGE SURVEY REGION 8 South Australian ITEM IDENTIFICATION SHEET 38 Item Ref. No. Heritage Act ITEM NAME: Marble Quarry Office Use 1978-80 ITEM No. Former or other DOCKET No. LOCATION HERITAGE SIGNIFICANCE Address Town . SE of Kapunda This quarry is significant as one of those owned by the Postcode Kapunda Marble Company (see also separate sheet - Item no. 25) Section 25 which supplied the distinctive blue-grey marble for the Hundred Belvidere South Australian Houses of Parliament (both the 1880s and the County 1930s sections). The quarry is still being worked. L.G.A. Kapunda S.H.P. Region 8 A.M.G. Ref. 6629-II 54 31430 619170 SUBJECT 4.2 PERIOD State Study Area 1869-84 TYPE OF ITEM REFERENCES LAND Natural feature Charlton, History of Kapunda, p. 120; Historical site Barossa Valley Heritage Study file Historical Gdn. BUILDING STRUCTURE PHYSICAL CONDITION David Young, 1982 Verbal Archival photographs PHOTOGRAPH STATUS Film No. Negative No. 291 5 Direction of view Reg. of State Her. Items to SW Reg. Interim L Nominated ___ National Estate Reg. Proposed L National Trust CL RL File Other S.A. Highways Dept. Instit. of Engineers RECOMMENDATION (A) State 🔼 (B) Local 🔲

PREPARED BY

Date:

HERITAGE INVESTIGATIONS

1982

HERITAGE SURVEY ITEM IDENTIFICATION SHEET

CATION SHEET

ITEM NAME:

"Yatara" Homestead Complex

Former or other

PROJECT
HERITAGE SURVEY REGION 8

Item Ref. No. 43

Office Use ITEM No. DOCKET No.

HERITAGE SIGNIFICANCE

The Shannon brothers owned large areas of land in the northern Barossa Valley and along the River Light. "Yatara" was one of a number of imposing houses built by Shannons (see also Moculta House, D.C. Angaston), having commenced c.1846 by David Shannon. The present house comprises a one-storeyed section (1863) and a two storeyed section (1888) having been enlarged considerably since it was first built, although it was a substantial building even in the beginning.

Also of interest is the stone woolshed, which appears to date from the earlier period.

LOCATION Address

Town

Postcode

Section 344 Hundred Belvidere

County

L.G.A. Kapunda

S.H.P. Region 8

A.M.G. Ref. 6729-III 54 31880 619230

SUBJECT

2.2

4.1

PERIOD State

Study Area 1837-54 1855-68

TYPE OF ITEM

BUILDING STRUCTURE

LAND Natural feature Historical site

PHYSICAL CONDITION

Historical Gdn.

REFERENCES

Graetz, The White Wends of St. Kitts, pp 7, 8, 61

Verbal Reg Munchenberg, 1982 and present owner, 1982 Archival photographs Graetz, p. 8 (1981)

PHOTOGRAPH Direction of view Film No. to NE

576

Negative No.

10

STATUS

Reg.	of	State	Her.	Iter
Re	eg.∣	Iį	nteri	m L

Nominated National Estate

Reg. Proposed L

National Trust

CL RL File

Other

S.A. Highways Dept. Instit. of Engineers



RECOMMENDATION

(A) State X (B) Local

PREPARED BY

HERITAGE INVESTIGATIONS

Date: 1982



HERITAGE SURVEY IDENTIFICATION ITEM

St. John's Lutheran Church and ITEM NAME: Schoolroom Former or other

PROJECT HERITAGE SURVEY REGION 8 11 Item Ref. No.

Office Use ITEM No. DOCKET No.

HERITAGE SIGNIFICANCE

The schoolroom at the western end of the church block seems to have been built as a farmhouse. It was probably built by Andreas Lieschke, a Wendish settler, who owned and farmed the section: he married and lived in the house in 1858.

The present St. John's church was built in 1905 to replace the earlier 1859 church.

It is a neat, typical stone Lutheran Church, wellmaintained, and notable also as it houses one of the four known surviving organs built by Daniel Lemke in 1875.

Between the church and schoolroom an inscribed stone commemorates the departure from a "farmed out" Ebenezer district of eight families, who trekked to Walla Walla in N.S.W. in 1868.

LOCATION Address

Town Ebenezer

Postcode

Section 3005

Hundred Belvidere

County

L.G.A. Kapunda

S.H.P. Region 8

A.M.G. Ref. 6729-III 54 31900 618910

SUBJECT

2.5

2.6

PERIOD State

Study Area 1855-68; 1885-1904

REFERENCES

Graetz, White Wends of St. Kitts..., pp 48, 52; Naylor, Gazetter of ... Pipe Organs, p. iv; 15 Munchenberg, Valley of Smithy's..., p. 121 National Trust, 1562 Teusner, Churches ..., p. 24

TYPE OF ITEM

LAND Natural feature Historical site Historical Gdn.

BUILDING

STRUCTURE

PHYSICAL CONDITION

Verbal


Archival photographs

PHOTOGRAPH Direction of view

Film No. to N

576

Negative No.



STATUS

Reg. of State Her. Items Reg. Interim L Nominated _

National Estate

Reg. Proposed L

National Trust

CL RL X File

Other

S.A. Highways Dept. Instit. of Engineers


RECOMMENDATION

(A) State X (B) Local

PREPARED BY

HERITAGE INVESTIGATIONS

Date: 1982



PROJECT
HERITAGE SURVEY REGION 8
Item Ref. No. 44

L.G.A.

Kapunda

Schoolroom

Film No. 576
Negative No. 9
Direction of view to SW

Film No.
Negative No.
Direction of view

Film No.
Negative No.
Direction of view

HERITAGE SURVEY **IDENTIFICATION** ITEM SHEET

ITEM NAME: House

Former or other

Zwar House

PRUJECT HERITAGE SURVEY REGION 8

45 Item Ref. No.

Office Use ITEM No.

DOCKET No.

HERITAGE SIGNIFICANCE

This property was settled by Wendish settlers, the Zwar family, in the early 1850s. As with most farms in the area the first house on the site was of pug and pine and the present stone and brick house was probably built in 1880, incorporating the earlier cottage. It is a good characteristic example of its type. The property was owned by Paul Zwar until c.1940 when it was purchased by Elmor

The large moreton bay fig is also of note.

LOCATION Address

Town Ebenezer

Postcode

3006 Section

Belvidere Hundred

County

Kapunda L.G.A.

S.H.P. Region 8

A.M.G. Ref. 6729-III

SUBJECT

2.2

PERIOD State

Study Area

1869-84

REFERENCES

TYPE OF ITEM

LAND Natural feature Historical site Historical Gdn.

BUILDING

STRUCTURE

PHYSICAL CONDITION

Verbal

Ed Kleinig, 1982

Archival photographs

Direction of view

PHOTOGRAPH

Film No.

to SE

576

Negative No.

STATUS

Nominated _

National Estate

Req. Proposed L

National Trust

CL RL File

S.A. Highways Dept.

Instit. of Engineers



RECOMMENDATION

(A) State (B) Local X

PREPARED BY

HERITAGE INVESTIGATIONS

Date:

1982

PRODECT HERITAGE SURVEY HERITAGE SURVEY REGION 8 South Australian 46 IDENTIFICATION ITEM SHEET Item Ref. No. Heritage Act Office Use ITEM NAME: House 1978-80 ITEM No. Former or other Kleinig House DOCKET No. LOCATION HERITAGE SIGNIFICANCE Address Ebenezer Town This is a pug and pine house, typical of those built by Postcode Wendish and German farmers in this district during the 3006 Section 1850s and 1860s. Hundred Belvidere County The property was settled by Johann Kleinig in the early L.G.A. Kapunda 1850s and this cottage was probably built c.1860 to S.H.P. Region 8 replace an earlier temporary residence. A.M.G. Ref. 6729-III SUBJECT 4.10 PERIOD State Study Area 1855-68 TYPE OF ITEM REFERENCES LAND Natural feature Historical site Historical Gdn. BUILDING STRUCTURE PHYSICAL CONDITION Verbal Ed Kleinig, 1982 Archival photographs 576 Negative No. STATUS PHOTOGRAPH Film No. Direction of view to SE Nominated ___ National Estate Reg. Proposed L National Trust CL RL File Other S.A. Highways Dept. Instit. of Engineers

IIS/D4/25.11.81

Reg. State Her. Items RECOMMENDATION (A) State (B) Local X PREPARED BY HERITAGE INVESTIGATIONS Date: 1982

HERITAGE SURVEY IDENTIFICATION ITEM SHEET

PROJECT

HERITAGE SURVEY REGION 8

Item Ref. No.

47

"Watunga"

Office Use ITEM No. DOCKET No.

HERITAGE SIGNIFICANCE

This is a single-storeyed stone house with the wide verandahs typical of such substantial homesteads. The original house (now at the rear of the main house) was called "Slievebawn" and was built c.1846 by William Shannon. The Shannon brothers were the major landholders in this district (see also "Yatara" - separate sheet).

ITEM NAME:

Former or other

The large house, like "Yatara" may date from the 1880s.

LOCATION Address

Town

Postcode 129 Section

Belvidere Hundred

County

Kapunda L.G.A.

S.H.P. Region 8 A.M.G. Ref. 6729-III

54 31970 619510

SUBJECT

2.2

4.1

PERIOD State

Study Area 1837-54; 1869-84

BUILDING STRUCTURE

TYPE OF ITEM

LAND Natural feature Historical site Historical Gdn.

PHYSICAL CONDITION

REFERENCES

Reg Munchenberg, 1982

Archival photographs

PHOTOGRAPH

Verbal

Film No.

Negative No. 576

11

STATUS

Reg. of State Her. Items Reg. Interim L Nominated ___

National Estate

Reg. Proposed L

National Trust

CL RL File

Other

S.A. Highways Dept. Instit. of Engineers


RECOMMENDATION

(A) State X (B) Local

PREPARED BY

HERITAGE INVESTIGATIONS

Date: 1982



HERITAGE SURVEY HERITAGE SURVEY REGION 8 South Australian IDENTIFICATION SHEET ITEM Item Ref. No. Heritage Act Office Use ITEM NAME: House 1978-80 ITEM No. Former or other DOCKET No. LOCATION HERITAGE SIGNIFICANCE Address This is a German-style farmhouse typical of those built in Town this district: the earlier rear section is a good example Postcode of half-timbered construction (fachwerk), of which there 183 Section seem to be few survivors in this area. Belvidere Hundred County L.G.A. Kapunda S.H.P. Region 8 A.M.G. Ref. 6729-III SUBJECT 2.2 4.10 PERIOD State Study Area TYPE OF ITEM REFERENCES LAND Natural feature Historical site Historical Gdn. BUILDING STRUCTURE PHYSICAL CONDITION Reg Munchenberg, 1982 Archival photographs 576 STATUS PHOTOGRAPH Film No. Negative No. Direction of view to N Reg. of State Her. Items Reg. Interim L Nominated ___ National Estate Reg. Proposed L National Trust CL RL File Other S.A. Highways Dept. Instit. of Engineers IIS/D4/25.11.81 RECOMMENDATION (A) State (B) Local X PREPARED BY HERITAGE INVESTIGATIONS

the section and section of

Date: 1982

HERITAGE SURVEY IDENTIFICATION ITEM SHEET

Farm Complex ITEM NAME:

Former or other Andreas & Auguste Doecke Farm

HERITAGE SURVEY REGION 8

Item Ref. No.

Office Use ITEM No. DOCKET No.

HERITAGE SIGNIFICANCE

In 1851 Andreas and Auguste Doecke joined the Wendish migration from Germany to S.A. In 1854 they bought land. alongside a permanent spring in the St. Kitts Creek and in 1855-56 built the house, which survives (still occupied). The house is a typical long Wendish building of pug and pine construction. (It is still owned by the Doecke

"The main framework was built of split logs, after which clay mixed with 'Cocky chaff' was applied to the inside and outside of the walls, smoothed off and then whitewashed. Andreas would arise very early in the morning...cross the creek and carry the wet mud back to the building site by wheel barrow. The clay had to be applied before the heat of the day dried it out." The rear lean-to pug and pine section was added later, as was the verandah. There is also an attached bake-oven.

There are numerous other associated farm buildings, most in stone and some straw-roofed.

LOCATION Address

Town

Postcode

Section 135 Hundred Belvidere

County

L.G.A.

S.H.P. Region 8

A.M.G. Ref. 6729-III 54 32200 619370

SUBJECT

2.2;

4.1;

4.10

PERIOD State

Study Area 1855-68

REFERENCES

Doecke, Saxony to South Australia..., pp 30, 44-45 (including quote) TYPE OF ITEM LAND Natural feature Historical site Historical Gdn. BUILDING

STRUCTURE PHYSICAL CONDITION

Verbal

Archival photographs

PHOTOGRAPH				
Direction	of	view	to	

576 Film No. Negative No.



STATUS

Reg. of State Her. Items Reg. Interim L Nominated L

National Estate

Reg. Proposed L

National Trust

CL RL File

Other

S.A. Highways Dept. Instit. of Engineers

RECOMMENDATION

(A) State X (B) Local

PREPARED BY

HERITAGE INVESTIGATIONS

1982 Date:




PROJECT
HERITAGE SURVEY REGION 8
Item Ref. No. 49a

Kapunda


L.G.A.

Film No. 576
Negative No. 2
Direction of view

Interior



Film No. 576
Negative No. 4
Direction of view to NE



Film No. 576
Negative No. 5
Direction of view to E

HERITAGE SURVEY HERITAGE SURVEY REGION 8 South Australian IDENTIFICATION 52 ITEM SHEET Item Ref. No. Heritage Act Footbridge Office Use ITEM NAME: 1978-80 ITEM No. Former or other DOCKET No. LOCATION HERITAGE SIGNIFICANCE Address This is a simple plank footbridge spanning the St. Kitts Town St. Kitts Creek. It probably dates from the 1920s. Postcode Adj. 309 Section Belvidere Hundred County Kapunda L.G.A. S.H.P. Region 8 A.M.G. Ref. 6729-III SUBJECT 4.7 PERIOD State Study Area 1905-28 TYPE OF ITEM REFERENCES LAND Natural feature Historical site Historical Gdn. BUILDING STRUCTURE PHYSICAL CONDITION Reg Munchenberg, 1982 Verbal Archival photographs 576 STATUS PHOTOGRAPH Film No. Negative No. Reg. of State Her. Items Direction of view Reg. Interim L Nominated ___ National Estate Reg. Proposed L National Trust CL RL File S.A. Highways Dept. Instit. of Engineers RECOMMENDATION (A) State (B) Local X

PREPARED BY

Date:

HERITAGE INVESTIGATIONS

1982

HERITAGE SURVEY HERITAGE SURVEY REGION 8 South Australian IDENTIFICATION ITEM SHEET Item Ref. No. Heritage Act Office Use ITEM NAME: St. Peters Lutheran Church 1978-80 ITEM No. Former or other DOCKET No. LOCATION St. Peters Church Congregation was HERITAGE SIGNIFICANCE Address founded in 1866 by Pastor Appelt. St. Kitts The first church was built in 1869, the present church Town dedicated in 1910. Postcode Section 308 Hundred Belvidere Light County Kapunda L.G.A. S.H.P. Region 8 A.M.G. Ref. 6729-III SUBJECT 2.5 PERIOD State Study Area 1905-28 TYPE OF ITEM REFERENCES LAND Natural feature Historical site National Trust, 1657 Historical Gdn. BUILDING STRUCTURE PHYSICAL CONDITION Verbal Archival photographs PHOTOGRAPH STATUS Film No. 577 Negative No. Reg. of State Her. Items Direction of view to SW Reg. Interim L. Nominated ____ National Estate Reg. Proposed L National Trust CL RL X File S.A. Highways Dept. Instit. of Engineers RECOMMENDATION (A) State (B) Local X PREPARED BY HERITAGE INVESTIGATIONS

1981

Date:

HERITAGE SURVEY South Australian IDENTIFICATION SHEET ITEM Heritage Act ITEM NAME: Former St. Paul's Lutheran 1978-80 Church ITEM No. Former or other LOCATION HERITAGE SIGNIFICANCE Address Built in 1904 the church remained in use until 1949. It Town was formed by a breakaway from St. Peters, St. Kitts Postcode congregation. At the time of the schism there were about 200 people in the St. Kitts area, almost all of German or Wendish descent. County L.G.A. SUBJECT

HERITAGE SURVEY REGION 8 55 Item Ref. No. Office Use DOCKET No. St. Kitts Section 240 Hundred Belvidere Light Kapunda S.H.P. Region 8 A.M.G. Ref. 6729-III 2.5 PERIOD State Study Area 1885-1904 TYPE OF ITEM LAND Natural feature Historical site Historical Gdn. BUILDING STRUCTURE PHYSICAL CONDITION STATUS Reg. of State Her. Items Reg. Interim L Nominated ____ National Estate Reg. Proposed L National Trust CL RL File S.A. Highways Dept. Instit. of Engineers

Verbal Archiva

PHOTOGRAPH

Direction of view

REFERENCES

S.A. Archives, Research note 455;

National Trust, 1656

Archival photographs Graetz, White Wends of St. Kitts p. 169

Film No.

to W

577

Negative No.

RECOMMENDATION

(A) State (B) Local X

PREPARED BY

HERITAGE INVESTIGATIONS

Date:

1982

HERITAGE SURVEY HERITAGE SURVEY REGION 8 South Australian IDENTIFICATION SHEET ITEM Item Ref. No. Heritage Act ITEM NAME: Office Use Farm Complex 1978-80 ITEM No. Former or other Adolf Doecke farm DOCKET No. LOCATION HERITAGE SIGNIFICANCE Address St. Kitts Town Formerly the home of Adolf Doecke, this now derelict Postcode building group was well known as a fine example of the 307 Section Wendish settlement building style. Despite the ruinous Hundred Belvidere condition of the complex it still serves to illustrate the County vernacular construction techniques of the district. L.G.A. Kapunda S.H.P. Region 8 A.M.G. Ref. 6729-III SUBJECT 2.2 4.10 PERIOD State Study Area TYPE OF ITEM REFERENCES LAND Natural feature Historical site Doecke, Saxony to South Australia... p. 189 Historical Gdn. BUILDING STRUCTURE PHYSICAL CONDITION Reg Munchenberg, 1982 Verbal Archival photographs Graetz, White Wends ... p. 27 1 PHOTOGRAPH 577 Negative No. STATUS Film No. to NW Direction of view Reg. of State Her. Items Reg. Interim L. Nominated ___ National Estate Reg. Proposed L National Trust CL RL File Other RECOMMENDATION (A) State (B) Local X PREPARED BY

HERITAGE INVESTIGATIONS

1982

Date:

HERITAGE SURVEY HERITAGE SURVEY REGION 8 South Australian IDENTIFICATION SHEET ITEM Item Ref. No. Heritage Act St. Kitts Phosphate Rock Quarry Office Use ITEM NAME: 1978-80 ITEM No. Former or other DOCKET No. LOCATION HERITAGE SIGNIFICANCE Address Phosphate was mined in several places in this district; Town this quarry was the most important of these. In 1906 Arch Postcode Duncan noticed the phosphate rock and he engaged several men Section to start mining in that year, when rich deposits were Hundred discovered. The rock was railed from Kapunda to the County Adelaide Chemical Works. L.G.A. By 1912 up to 25 men were employed, but the mine closed for S.H.P. Region 8 A.M.G. Ref. 6729-III several years when prices dropped, and the plant was removed. The Noack brothers reopened and worked the quarry from SUBJECT the 1920s until 1939, although they had to constantly pump out underground water. 4.2 Well over 100,000 tons of phosphate rock were mined at the St. Kitts quarry. PERIOD State

REFERENCES

Graetz, White Wends of St. Kitts, pp 16-17, 87, 91, 134 (map)

LAND Natural feature Historical site Historical Gdn. BUILDING STRUCTURE PHYSICAL CONDITION

Reg. of State Her. Items Reg. Interim L

Reg. Proposed L

CL RL File

Nominated ____ National Estate

National Trust

Study Area 1905-28

TYPE OF ITEM

STATUS

Other

330

Belvidere

Kapunda

Verbal.

Graetz, pp 17, 91 Archival photographs

PHOTOGRAPH Film No. 576

Direction of view to SE

Negative No. 1



RECOMMENDATION

(A) State (B) Local X

PREPARED BY

HERITAGE INVESTIGATIONS

1982 Date:

HERITAGE SURVEY HERITAGE SURVEY REGION 8 South Australian 59 IDENTIFICATION ITEM SHEET Item Ref. No. Heritage Act ITEM NAME: Road Bridge Office Use 1978-80 ITEM No. Former or other DOCKET No. LOCATION HERITAGE SIGNIFICANCE Address This is a simple sandstone arch culvert type bridge with St. Kitts Town splayed abutments. Postcode Adj. 304 Section It is in good original condition. Belvidere Hundred County L.G.A. S.H.P. Region 8 A.M.G. Ref. 6729-III 3245 61978 SUBJECT 4.7 PERIOD State Study Area TYPE OF ITEM REFERENCES LAND Natural feature Historical site Historical Gdn. BUILDING STRUCTURE PHYSICAL CONDITION Verbal Archival photographs 577 STATUS PHOTOGRAPH Film No. Negative No. to NE Reg. of State Her. Items Direction of view Reg. Interim L Nominated ____ National Estate Reg. Proposed L. National Trust CL RL File Other IIS/D4/25.11.8] RECOMMENDATION (A) State (B) Local X PREPARED BY HERITAGE INVESTIGATIONS

1982

Date: