

Environmental Unit
Department of Road Transport

HERITAGE SURVEY OF THE RIVER MURRAY

HERITAGE SURVEY OF THE MURRAY RIVER

(REGION 5 - SOUTH AUSTRALIA)

PART TWO

6. D.C. MORGAN

ITEM IDENTIFICATION SHEETS

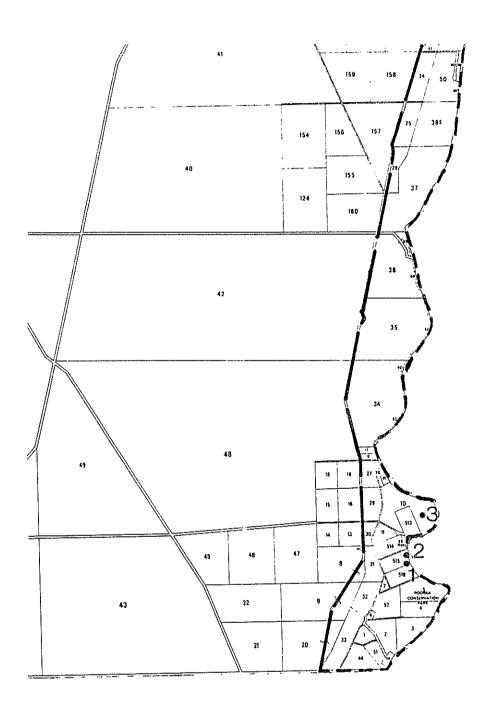
LIBRARY TRANSPORT SA PO BOX 1 WALKERVILLE SA 5081

Prepared for the Heritage Conservation Branch of the Department of Environment and Planning by John Dallwitz and Susan Marsden of Heritage. Investigations, assisted by Peter Donovan of Donovan and Associates. Adelaide 1984.

Funded under the National Estate Financial Assistance Programme.

SOUTH-WESTERN SECTION

ITEM NO.	ITEM	SOURCE	SUBJECT	PERIOD	CURRENT STATUS	RECOMMEND- ATION
1	First Roonka Homestead	#	4.1	1830-52	NT	A
2	Second Roonka Homestead	#	4.1	1853-80	NT	В
3	McBean Pound	#	1.5 4.1 4.7	1830-52		A

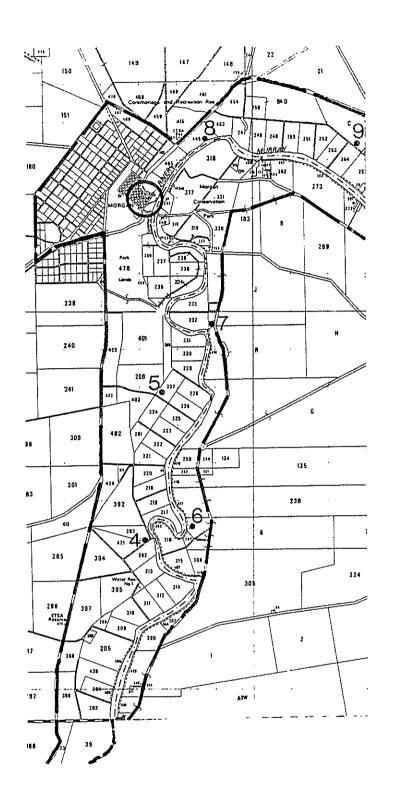


NORTH-WESTERN SECTION

ITEM NO.	ITEM	SOURCE	SUBJECT	PERIOD	CURRENT STATUS	RECOMMEND- ATION
4	Woodcutter's Hut Ruins	WR	4.2	1853-80		В
5	Von Rieben's Hotel Ruins and Graveyard	#	2.1 4.6	1853-80		A
6	"Glenlee" Homestead	JW	4.1			В
7	Morgan Limestone Quarry	DY	4.2	1881-1905		B
8	Morgan-Whyalla No. 1 Pump Station	#	4.9	1941-present		В
9	Nor'West Bend Shearers' Quarters and Kitchen Ruins	#	4.1	1853-80		В

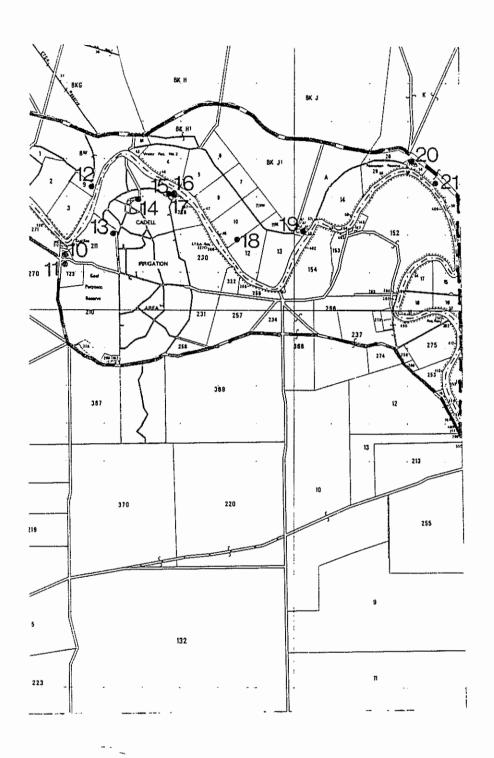
WR : Wynnis Ruediger DY : David Young

JW : J.W.R. White, Morgan Centenary 1878-1978



EASTERN SECTION

ITEM NO.	ITEM	SOURCE	SUBJECT	PERIOD	CURRENT STATUS	RECOMMEND- ATION
10	Former New Era Cottage Complex	#	1.4	1881-1905		A
11	New Era Packing Shed Ruin	#	1.4 4.1	1881-1905		A
12	Nor'West Bend Homestead Complex	#	4.1	1830-52	NT	A
13	New Era Cemetery Site	KJM	1.4	1881-1905		В
14	Pump (Thompson & Co.)	KJM	4.9 4.10	1906-40		В
15	House	KJM	4.10	1906-40		В
16	Chimney	#	4.9 4.10	1906-40		A
17	Water Tower	#	4.9 4.10	1906-40		В
18	Nikalapko Stables	#	4.1			В
19	Nikalapko Bungalow	#	4.1	1906-40		A
20	Former Mallyon's Public House	#	4.6 4.7	1853-80		A
21	Weston Reach Dugout Sites	#	4.2 4.10	1881-1905		A



TOWN OF MORGAN

ITEM NO.	ITEM	SOURCE	SUBJECT	PERIOD	CURRENT STATUS	RECOMMEND- ATION
22	Former Shop (Marfleet)	DM	4.6	1881-1905		В
23	Attached Cottages	DM	2.2	1881-1905		В
24	Uniting Church	JW	2.5	1853-80		В
25	St. Peters Anglican Church	WL	2.5	1881-1905		В
26	Primary School	WL	2.6	1853-80		В
27	St. Ursula's Catholic Church	JW	2.5	1906-40		В
28	House (Leaney)	#	2.2	1881-1905		A
29	Shop and Residence	#	4.6	1881-1905		A
30	House (Kerr)	#	2.2	1881-1905		A
31	House (Salisbury)	#	2.2	1881-1905		A
32	House (Captain King)	#	2.1 4.10	1853-80		A
33	House (Bowden)	#	2.2	1881-1905		A
34	House (Collins)	#	2.2	1881-1905		A
35	Morgan Institute	JW	2.6	1906-40		В
36	Freemason's Hall	DM	2.4	1906-40		В
37	House (Dunk)	#	2.2	1881-1905		A
38	Former Shop (Bishop)	#	2.2 4.6	1853-80		A
39	Former Shop (Seton)	#	2.2 4.6	1853-80		A
40	House (Specht)	#	2.2	1853-80		A
41	Shop and Residence	#	2.2 4.6	1881-1905		A
42	House (French)	#	2.2	1881-1905		A
43	House (Croft)	#	2.2	1881-1905		A
44	Former Bank of Adelaide	#	4.6	1881-1904		Α
45	Cottage (Schiller)	#	2.2 4.10	1881-1904		A

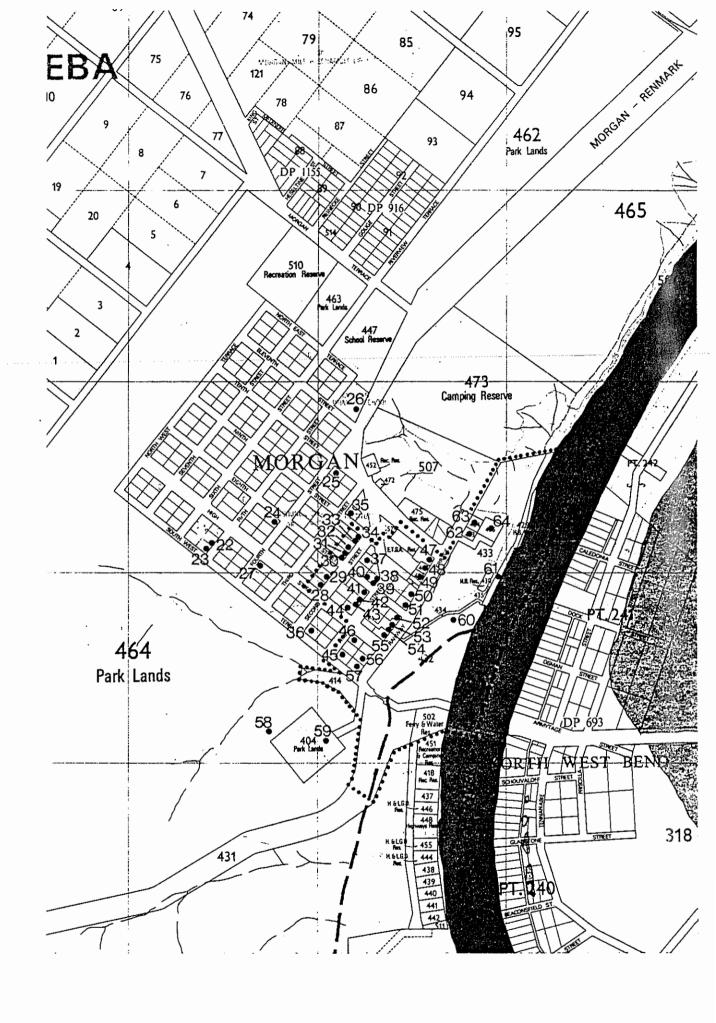
DM : Denis Marfleet

JW : J.W.R. White, Morgan Centenary 1878-1978

TOWN OF MORGAN

ITEM NO.	ITEM	SOURCE	SUBJECT	PERIOD CURRENT STATUS		RECOMMEND- ATION
46	R.S.L. Hall and Club House	MHS	2.4	1941-present	1941-present	
47	Former Custom's House and Police Station	#	3.2 3.5 4.7	1853-80 1881-1904		A
48	Post Master's Residence	#	4.8	1853-80		A
49	Morgan Post Office	#	4.8	1905-40		A
50	Attached Shops	#	4.6	1881-1904		A
51	Commercial Hotel	#	4.6	1853-80		A
52	Terminus Hotel	#	4.6	1853-80		A
53	Attached Shops and Residence	#	4.6	1853-80		A
54	Former Shop and Tea Rooms	#	4.6	1881-1904		A
55	ANZ Bank	#	4.6	1904-40		A
56	Former Landseer Warehouse	#	4.6 4.7	1853-80		A
57	Marion Lodge	#	4.6	1881-1904		A
58	Former Hospital Morgue	JW	2.3	1904-40		В
59	Former Memorial Hospital	JW	2.3	1904-40		В
60	Railway Reserve Complex	#	2.2 2.3 4.7 4.10	1853-80	IE	A
61	Morgan Wharf Complex	#	4.7 4.10	1853-80	IE	A

MHS: "Morgan Heritage Study", Working Paper 3
JW: J.W.R. White, Morgan Centenary 1878-1978



HERITAGE SURVEY REGION 5

••• Proposed Heritage Area
Scale 1:10,000 Heritage

tage Area • Item location
Heritage Investigations 1984

D.C. MORGAN TOWN OF MORGAN



トスつりひしょ HERITAGE SURVEY HERITAGE SURVEY REGION 5 South Australian IDENTIFICATION SHEET ITEM Item Ref. No. Heritage Act Office Use ITEM NAME: First Roonka Homestead 1978-80 ITEM No. Former or other DOCKET No. LOCATION HERITAGE SIGNIFICANCE Address The pastoral occupation of this area began soon after the Town foundation of the colony, because it was discovered early, Postcode and was on the main overland route between the settled areas 515 Section of South Australia and New South Wales. As early as 1843 Hay Hundred James Hawker occupied part of the land to graze pigs. County Lachlan McBean took up other parts at about the same time and Morgan L.G.A. absorbed those of Hawker when the latter departed in 1847. S.H.P. Region 5 McBean first held Roonka under an occupation licence from A.M.G. Ref. 6829-III 1844, later still under a pastoral lease. The area was 54 37400 620420 surveyed in 1855 and the first freehold title granted in 1877 The first Roonka homestead (item no. 1) was built in c1842 and SUBJECT a second in 1871 when it was built by McCrabb. The original homestead is of considerable heritage significance because 4.1 of its identification with such a historic pastoral station and the earliest European occupation of the area. It is also a good example of the local vernacular architecture, and is constructed of stone and pug. PERIOD State Study Area 1830-52 TYPE OF ITEM REFERENCES LAND Natural feature Historical site National Trust 2099 Historical Gdn. South Australian Museum: research papers, Archaeology of BUILDING Roonka, Lower Murray Valley, 1968-1977. STRUCTURE South Australian Museum, Ngaiawang Folk Province, pp 86, 89 PHYSICAL CONDITION Claude Pegler, "Roonka" Verbal Graeme Pretty, 1984 Archival photographs PHOTOGRAPH STATUS Film No. Negative No. 832 Direction of view Reg. of State Her. Items to SW Reg. Interim L Nominated [National Estate Reg. Proposed L National Trust CL RL Tile Other RECOMMENDATION

IIS/D4/25.11.81

(A) State X (B) Local PREPARED BY

HERITAGE INVESTIGATIONS

1004

PROJECT HERITAGE SURVEY HERITAGE SURVEY REGION 5 South Australian IDENTIFICATION SHEET Item Ref. No. 3 ITEM Heritage Act Office Use ITEM NAME: McBean Pound 1978-80 ITEM No. Former or other DOCKET No. LOCATION HERITAGE SIGNIFICANCE Address McBean Pound, so-called because the association of a river bend and the steep cliffs formed a natural "pound" which is Town accessible only by means of a narrow track, was very early Postcode associated with the overlanders travelling between South Section 513 pt. 10 Australia and New South Wales. It was described in his Hundred Hay diary by J.C. Hawker as early as 1841. The Pound provided County the only easily accessible watering place for stock between L.G.A. Morgan Morgan and Blanchetown, and was therefore well used by the S.H.P. Region 5 overlanders, and other parties travelling this route. Thus, A.M.G. Ref. 6829-III Maj. O'Halloran's party camped there en route to the Rufus 54 37450 620550 River in 1841 when on their expedition to "pacify" the Aborigines. The first part of the Pound came under freehold SUBJECT tenure in 1857 where the pastoralist Lachlan McBean took up 1.5 Section 513. The significance of the Pound lies primarily in 4.1 its association with the early overlanders, and the fact that 4.7 it helps to mark one of the earliest of the overland routes between the settled areas of South Australia and New South PERIOD Wales. State Study Area 1830-1852 TYPE OF ITEM REFERENCES LAND Natural feature Historical site South Australian Museum, Ngaiawang Folk Province, pp 82-87 Historical Gdn. BUILDING STRUCTURE PHYSICAL CONDITION Verbal Archival photographs Film No. 832 Negative No. PHOTOGRAPH Reg. of State Her. Items Direction of view to NE Reg. Interim L Nominated ___ National Estate Reg. Proposed L National Trust CL RL File Other RECOMMENDATION (A) State X (B) Local PREPARED BY

> HERITAGE INVESTIGATIONS 1984

HERITAGE SURVEY HERITAGE SURVEY REGION 5 South Australian ITEM IDENTIFICATION SHEET Item Ref. No. Heritage Act Office Use ITEM NAME: Von Rieben's Hotel 1978-80 ITEM No. Ruins and Gravevard Former or other DOCKET No. Brenda Park Station LOCATION HERITAGE SIGNIFICANCE Address Off Blanchetown This item is of heritage significance because of its Road Brenda Park identification with the early overland route between the settled areas of South Australia and New South Wales. It was 227 Section one of several accommodation houses on this route. This Eba Hundred hotel was first licensed in 1855, when the area was given County over to pastoral purposes more than twenty years before L.G.A. Morgan Morgan was established. It was licensed continually until S.H.P. Region 5 1875, when the coaching service of J.B. Gibbs, by-passed A.M.G. Ref. 6829-IV Von Riebens. Though a ruin, this remains a prominent and 54 407760 622790 significant site. It is complemented by the small graveyard which is nearby and which contains the remains of Von Rieben SUBJECT and members of his family. 2.1 4.6 LIBRARY TRANSPORT SA PERIOD PO BOX 1 State WALKERVILLE Study Area SA 5081 1853-1880 TYPE OF ITEM REFERENCES LAND Natural feature South Australian Museum Ngaiawang Folk Province, p. 221 Historical site J.W.R. White, Morgan Centenary 1878-1978, p.8 Historical Gdn. Whitworth, Bailliere's South Australian Gazetteer (1866) BUILDING STRUCTURE PHYSICAL CONDITION Verbal Archival photographs PHOTOGRAPH Film No. Negative No. STATUS 191 Reg. of State Her. Items Direction of view to NE Reg. Interim L. Nominated ___ National Estate Reg. Proposed L. National Trust CL RL File Other RECOMMENDATION (A) State 🛛 (B) Local PREPARED BY

HERITAGE INVESTIGATIONS

1984

Date:

[IS/D4/25,11.8]

South Australian Heritage Act 1978-80

HERITAGE SURVEY ITEM IDENTIFICATION SHEET

HERITAGE SURVEY REGION 5

Item Ref. No.

10

ITEM NAME: Former New Era Cottage Complex Office Use TTEM NO. DOCKET No.

PROJECT

HERITAGE SIGNIFICANCE

These cottages are identified with the early village settlement of New Era. This was one of the eleven village settlements to be established in the Riverland in 1893 and 1894. The feature of the settlements was that they were organised in accordance with socialistic principles, and promoted as a means of relieving the urban depression of the time. New Era started in 1894 with 22 settlers on 848 hectares of land. None of the settlements continued in accordance with its original aims - few survived at all. settlers at New Era had disbanded by 1896. These cottages are of heritage significance because of their identification with this feature of South Australia's history: very few other settlement cottages have survived.

Former or other

LOCATION Address

Town Near Cadell Postcode Section 145 Hundred Cadell County

L.G.A. Morgan S.H.P. Region 5 A.M.G. Ref. 6829-IV 54 38390 623150

SUBJECT

1.4 2.2

PERIOD State

Study Area 1881-1905

REFERENCES

Michael Williams, The making of the South Australian landscape, p. 239 J.W.R. White, Morgan Centenary 1878-1978, p.79

to NE

TYPE OF ITEM

LAND Natural feature Historical site Historical Gdn.

BUILDING STRUCTURE

PHYSICAL CONDITION

Verbal Joe Mack, 1983 Archival photographs

PHOTOGRAPH Direction of view Film No. 834 Negative No.

STATUS


Reg. of State Her. Items Reg. Interim L Nominated L

National Estate

Reg. Proposed L National Trust

CL RL File

Other



RECOMMENDATION

(A) State 🔀 (B) Local 🗔

PREPARED BY

HERITAGE INVESTIGATIONS

Date: 1984

IIS/D4/25.11.81

HEHITAGE SURVEY HERITAGE SURVEY REGION 5 South Australian IDENTIFICATION SHEET ITEM 11 Item Ref. No. Heritage Act Office Use ITEM NAME: New Era Packing Shed Ruin 1978-80 ITEM No. Former or other DOCKET No. LOCATION HERITAGE SIGNIFICANCE Address Together with the three cottages which are nearby, this is near Cadell all that remains of the one-time New Era Village Settlement. Postcode This was one of the eleven settlements which were established Section 123 in the Riverland in 1893/94 in an attempt by the government Hundred Cadell to relieve the urban depression of the time. A particular County feature of these settlements was the fact that they were L.G.A. Morgan organised in accordance with socialistic principles. This S.H.P. Region 5 packing shed is particularly significant because it under-A.M.G. Ref. 6829-IV scores the essential co-operative ethos with which the 54 38390 623120 settlement was founded. It also exemplifies the nature of the economy of the settlement, and the fact that it was SUBJECT dependent upon fruit growing. 1.4 4.1 PERIOD State Study Area 1881-1905 TYPE OF ITEM REFERENCES LAND Natural feature Historical site Michael Williams, The making of the South Australian landscape, p.239 Historical Gdn. J.W.R. White, Morgan Centenary 1878-1978, p.79 BUILDING STRUCTURE PHYSICAL CONDITION Verbal Joe Mack, 1983 Archival photographs STATUS PHOTOGRAPH Film No. 834 Negative No. Direction of view to S Reg. of State Her. Items Reg. Interim L. Nominated ____ National Estate
Reg. Proposed L National Trust CL RL File Other RECOMMENDATION (A) State X (B) Local PREPARED BY

HERITAGE INVESTIGATIONS

1984

Date:

IS/D4/25.11.81

South Australian Heritage Act 1978-80

HERITAGE SURVEY ITEM IDENTIFICATION SHEET

Nor'West Bend Homestead Complex

HERITAGE SURVEY REGION 5

Item Ref. No. 12

Office Use ITEM No. DOCKET No.

PROJECT

HERITAGE SIGNIFICANCE

ITEM NAME:

Former or other

Nor'West Bend Homestead is of great heritage significance because of its identification with one of the most important pastoral runs of the River Murray Area. The station was first taken up in 1841 by Geo. Hall. Subsequently, in 1856 the station passed to Philip Levi, one of the colony's premier pastoralists. It became one of the largest and most important stations in the region. The homestead is particularly significant because of its age - and its generally original condition. The early plan set about a central court is evident; despite later additions the original rolled iron has been retained on much of the roof. Associated with the homestead is the early woolshed, which also retains many of its original features, including wooden palings under the galvanised iron. Nearby is a small complex comprising stables and coach-house. Together the items comprise an important and significant site.

LOCATION Address

Town North West Bend Postcode Section 9

Hundred Stuart County

L.G.A. Morgan S.H.P. Region 5 A.M.G. Ref. 6829-I 54 38470 623320

SUBJECT

4.1

PERIOD State

Study Area

1830-1852

REFERENCES

National Trust 180
"Morgan Heritage Study Summary Report", pp 13-15
South Australian Museum, Ngaiawang Folk Province, pp 112-122
J.W.R. White, Morgan Centenary 1878-1978, p.8

TYPE OF ITEM

LAND Natural feature
Historical site
Historical Gdn.

BUILDING STRUCTURE

PHYSICAL CONDITION

Verbal

Archival photographs

PHOTOGRAPH Direction of view Film No.

to S

201

Negative No.

STATUS

Reg. of State Her. Items

Reg. Interim L. Nominated


National Estate

Reg. Proposed L

National Trust

CL X RL File

Other



RECOMMENDATION

(A) State X (B) Local

PREPARED BY

HERITAGE INVESTIGATIONS

Date: 1984

rfs/b4/25.11.81

HERITAGE SURVEY HERITAGE SURVEY REGION 5 South Australian IDENTIFICATION SHEET ITEM Item Ref. No. 16 Heritage Act Office Use ITEM NAME: Chimney 1978-80 ITEM No. Former or other DOCKET No. LOCATION HERITAGE SIGNIFICANCE Address This chimney was associated with the early pumping station Cadell which was built at Cadell, and is significant because of Postcode this. It is significant too for the manner in which it Section underscores the nature of the settlement at Cadell, one Hundred Cadell based upon irrigation. Little else remains of the pumping County station. This chimney remains in sound condition after Morgan L.G.A. having had the brickwork at the base repointed in the mid-S.H.P. Region 5 seventies. Together with the two watertowers nearby it A.M.G. Ref. 6829-I forms a distinctive landmark - particularly when seen from the 54 38680 623310 river. SUBJECT The New Era Irrigation Area was proclaimed in 1915 (renamed Cadell in 1916). Blocks were allotted to returned soldiers 4.9 in 1919, at which time the pumping plant and chimney were 4.10 established. The stack is 18 metres high. PERIOD State Study Area 1906-1940 TYPE OF ITEM REFERENCES LAND Natural feature White, Morgan Centenary 1878-1978 p.79 Historical site Baker-Reschke, Murray River pilot, p.34 Historical Gdn. BUILDING STRUCTURE PHYSICAL CONDITION Joe Mack, 1984 Verbal Archival photographs STATUS PHOTOGRAPH Film No. Negative No. 833 1.0 Reg. of State Her. Items Direction of view to NE Reg. Interim L. Nominated National Estate Reg. Proposed L National Trust CL RL File Other IIS/D4/25.11.81 RECOMMENDATION (A) State 🗓 (B) Local PREPARED BY HERITAGE INVESTIGATIONS

South Australian Heritage Act 1978-80

HERITAGE SURVEY ITEM IDENTIFICATION SHEET

ITEM NAME: Nikalapko Bungalow

Former or other

PROJECT HERITAGE SURVEY REGION 5

Item Ref. No. 19

Office Use ITEM No. DOCKET No.

HERITAGE SIGNIFICANCE

This item is a rare example of this style of architecture in the region and is significant because of this. It was built in 1916, by the Reid family who bought the Nikalapko property in that year. The property itself was formed in 1865 when it was excised from Nor'West Bend Station. It is particularly interesting, because for a time it was used as a Clydesdale horse stud, the stable of which is still in use on the property (item no. 18).

The large stone bungalow has leadlight windows, with wide verandahs raised off the ground, to help cope with the hot,

Nearby is the old pump house, which was altered at the time of construction of the house.

LOCATION

off Morgan Rd. Address

Nikalapko Town

Postcode

Section 13

Hundred Stuart

County

L.G.A. Morgan

S.H.P. Region 5

A.M.G. Ref. 6829-I 54 39010 623200

SUBJECT

4.1

PERIOD State

Study Area 1906-40

TYPE OF ITEM

REFERENCES

Evelyn English, "My environment, the past and present. Lock 2 to Nor'West Bend"

BUILDING STRUCTURE

STATUS

PHYSICAL CONDITION

LAND Natural feature Historical site

Historical Gdn.

Verbal Evelyn English, 1984 Archival photographs

PHOTOGRAPH Direction of view Film No.

to N

836

Negative No.

14

Reg. of State Her. Items

File

Reg. __ Interim L ___ Nominated ___

National Estate

Reg. Proposed L

National Trust

CL RL


Other

RECOMMENDATION

(A) State 🗴 (B) Local 🗀

PREPARED BY


HERITAGE INVESTIGATIONS




PROJECT
HERITAGE SURVEY REGION 5
Item Ref. No. 19a
L.G.A.

Morgan

Film No. 836 Negative No. 15 Direction of view



Film No. 836 Negative No. 12 Direction of view



Film No. 836 Negative No. 13 Direction of view South Australian Heritage Act 1978-80

HERITAGE SURVEY **ITEM** IDENTIFICATION SHEET

HERITAGE SURVEY REGION 5

Item Ref. No.

20

ITEM NAME: Former Mallyon's Public House Former or other "Rest and be Thankful"

Accommodation House

Office Use TTEM NO. DOCKET No.

PROJECT

HERITAGE SIGNIFICANCE

Weston Flat is the site of one of the staging points on the early overland and mail route between the settled regions of South Australia and New South Wales. The accommodation house was established here by the mid sixties when it was known as Mallyon's. Its significance lies primarily in its association with the early overland route between South Australia and New South Wales. The hotel has been altered and upgraded for use as a homestead but the associated stables remain in nearly original condition, though they too have been altered slightly for use as a shearing shed. Near the hotel an old bullock wagon track leads to an early wood stack point for river boats.

Harry Brand was the last licensee of the hotel, which he conducted until 1905.

LOCATION

Address Morgan Road

Town

Postcode

Section 39

Hundred Stuart

County

Morgan L.G.A.

S.H.P. Region 5 6829-I A.M.G. Ref.

54 39310 623400

SUBJECT

4.6

4.7

PERIOD State

Study Area 1853-1880

REFERENCES

J.W.R. White, Morgan Centenary 1878-1978, pp 49, 104 E. English, "My environment ... Lock 2 to Nor'West Bend" TYPE OF ITEM

LAND Natural feature Historical site Historical Gdn.

BUILDING

STRUCTURE

PHYSICAL CONDITION

Verbal

Archival photographs

PHOTOGRAPH

Film No. 836 Direction of view to W

Negative No.

STATUS

Reg. of State Her. Items

Reg. Interim L Nominated [

National Estate

Req. Proposed L

National Trust

CL RL File

Other

RECOMMENDATION

A) State X (B) Local [

PREPARED BY

HERITAGE INVESTIGATIONS




PROJECT
HERITAGE SURVEY REGION 5
Item Ref. No. 20a

L.G.A.

Morgan

Film No. 836
Negative No. 2
Direction of view




Film No. 836
Negative No. 3
Direction of view

Film No.
Negative No.
Direction of view

とれいりたしょ HERITAGE SURVEY HERITAGE SURVEY REGION 5 South Australian IDENTIFICATION ITEM SHEET Item Ref. No. Heritage Act Office Use ITEM NAME: Western Reach Dugout Sites 1978-80 ITEM NO. Former or other DOCKET No. LOCATION HERITAGE SIGNIFICANCE Address off Morgan Road This site is of considerable archaeological significance because it features the remains of an unusual form of Town habitation, notably several dugouts. The form of these Postcode dugouts is not obvious from what remains, though it is Section К evident that they had been formed in some way. There are Hundred Stuart several dugouts on the site. They are connected by a County track on the river-side; all are associated with a terraced L.G.A. Morgan area. S.H.P. Region 5 A.M.G. Ref. 6829-I The dugouts were probably carved out for use by wood cutters 54 39370 623330 who operated in the area in the latter part of the nineteenth century, stacking the logs at Weston Flat for use as fuel SUBJECT by the paddle steamers. 4.1 4.10 PERIOD State Study Area 1881-1905 TYPE OF ITEM REFERENCES LAND Natural feature Historical site Historical Gdn. BUILDING STRUCTURE PHYSICAL CONDITION Evelyn English - 1984 Verbal Archival photographs STATUS PHOTOGRAPH Negative No. Film No. 835 Direction of view to NE Reg. of State Her. Items
Reg. Interim L Nominated [National Estate Reg. Proposed L National Trust CL RL File Other RECOMMENDATION A) State X (B) Local PREPARED BY HERITAGE INVESTIGATIONS

1984




PROJECT
HERITAGE SURVEY REGION 5
Item Ref. No. 21a

L.G.A.

Morgan

Film No. 835
Negative No. 10
Direction of view



Film No. 835 Negative No. 13 Direction of view



Film No. 835 Negative No. 15 Direction of view South Australian Heritage Act 1978-80

HERITAGE SURVEY IDENTIFICATION ITEM SHEET

Item Ref. No.

FRUUENT

HERITAGE SURVEY REGION 5 28

ITEM NAME: House

Former or other Leaney Residence

Office Use ITEM No. DOCKET No.

HERITAGE SIGNIFICANCE

The house is a square plan, dressed limestone residence of the 1880 period. Exterior walls remain unpainted and show to advantage the sawn stone. The roof is corrugated iron. The house is built on a sloping site and, therefore, incorporates a basement. The original striped paintwork on the front verandah is still visible.

The residence is located within the area of the early township of Morgan and because of its location, scale, style and materials it is an integral part of the colonial character of the Morgan Heritage Area.

The building is in good structural condition. It is well maintained and has not altered significantly since construction.

LOCATION

Address Lot 28

Second Street Town Postcode Morgan

Section

Hundred Eba County

L.G.A. Morgan

S.H.P. Region 5 A.M.G. Ref. 6829-IV

SUBJECT

2.2

PERIOD State

Study Area 1881-1905

REFERENCES

"Morgan Heritage Study" Working Paper 3, p.40

to W

TYPE OF ITEM

LAND Natural feature Historical site Historical Gdn.

BUILDING

STRUCTURE

STATUS

PHYSICAL CONDITION

Verbal

Archival photographs

PHOTOGRAPH

Direction of view

Film No.

844

Negative No.

Reg. of State Her. Items

Reg. Interim L Nominated ___

National Estate

Reg. Proposed L

National Trust

CL RL File

Other

RECOMMENDATION

A) State X (B) Local

PREPARED BY

HERITAGE INVESTIGATIONS

Date:

1984



MEHITAGE SURVEY HERITAGE SURVEY REGION 5 South Australian IDENTIFICATION SHEET ITEM Item Ref. No. 29 Heritage Act Shop and Residence Office Use ITEM NAME: 1978-80 ITEM No. Former or other Redfern's Butcher Shop DOCKET No. LOCATION HERITAGE SIGNIFICANCE Address Lot 29 The allotment was created in 1878. The first record of Second Street buildings on the lot as given in the Council Assessment, is Postcode Morgan 1897, the occupier being J. Bruhn and the owner Mrs. Bruhn. Section The group comprises an attached shop and residence with a Hundred Eba storehouse and old bakehouse at the rear of the allotment. County The shop and the residence are built of limestone walls with L.G.A. Morgan corrugated iron roof. The old bakehouse is a simple structure S.H.P. Region 5 built of sawn limestone with a corrugated iron roof. The A.M.G. Ref. 6829-IV unpainted exterior walls show the fine stone craftmanship of Morgan's early buildings. The original oven is still in place in the western wall. The store house is attached to the SUBJECT bakehouse and is built of similar materials. The buildings formed part of the 19th century commercial focus of Morgan and are built of the attractive local limestone which is characteristic of the early township. As such, they are an integral part of the colonial character of the Morgan PERIOD Heritage Area. State The shop operated jointly as a butcher and baker shop in its early days. It is presently used as a butcher shop with residence. The bakehouse and storehouse are used for storage Study Area All buildings are in good structural condition and provide 1881-1905 good examples of the use of indigenous materials and stonecraft skills. The appearance of the buildings, apart from TYPE OF ITEM the external paintwork, has not altered significantly since LAND Natural feature construction. Historical site Historical Gdn. REFERENCES BUILDING "Morgan Heritage Study" Working Paper 3, pp 38-39 STRUCTURE J.W.R. White, Morgan Centenary 1878-1978, p.98 PHYSICAL CONDITION Verbal Archival photographs White, p. 98 844 PHOTOGRAPH Film No. Negative No. STATUS Direction of view Reg. of State Her. Items Reg. Interim L. Nominated ___ National Estate
Reg. Proposed L National Trust CL RL File Other RECOMMENDATION (A) State 🛛 (B) Local PREPARED BY

HERITAGE INVESTIGATIONS

1984

Date:

IIS/D4/25.11.81

PROJECT HERITAGE SURVEY HERITAGE SURVEY REGION 5 South Australian Item Ref. No. 30 IDENTIFICATION SHEET ITEM Heritage Act ITEM NAME: Office Use House 1978-80 ITEM No. Former or other Kerr Residence DOCKET No. LOCATION HERITAGE SIGNIFICANCE Pt. Lot 204 Address A cottage is shown on the Assessment of 1888 as owned by Second Street Mrs. H. King, the wife of Captain King, and occupied by Town Morgan A. Hart. In 1878, Captain Hugh King who was commonly known Postcode as the "Grand Old Man of the Murray" moved to Morgan where he established his steamer operations. He also constructed Section Hundred Eba several houses adjacent to his own home and rented these to County his employees. This section of houses on the west side of L.G.A. Morgan S.H.P. Region 5 Second Street has, therefore, been known as King's Row. The residence is located within the early township of Morgan A.M.G. Ref. 6829-IV and because of the use of indigenous building materials, scale and style, it is an integral part of the colonial character of the Morgan Heritage Area. SUBJECT The building was constructed for use as a residence and 2.2 continues to be used as such. It is a typical, square plan, limestone residence of the 1880 period. The roof is corrugated iron. The building has not altered significantly since construction PERIOD apart from the painting of the stone walls. State Study Area 1881-1905 TYPE OF ITEM REFERENCES LAND Natural feature "Morgan Heritage Study", Working Paper 3, p.37 Historical site Burgess, Cyclopedia of South Australia Historical Gdn. BUILDING STRUCTURE PHYSICAL CONDITION Verbal Archival photographs STATUS PHOTOGRAPH Film No. Negative No. 843 15 Reg. of State Her. Items Direction of view to NW Reg. Interim L Nominated ___ National Estate Reg. Proposed L National Trust CL RL File Other RECOMMENDATION (A) State 🔼 (B) Local PREPARED BY

> HERITAGE INVESTIGATIONS 1984

PRUJECT HERITAGE SURVEY HERITAGE SURVEY REGION 5 South Australian IDENTIFICATION SHEET Item Ref. No. ITEM Heritage Act House Office Use ITEM NAME: 1978-80 ITEM No. Former or other Salisbury Residence DOCKET No. LOCATION HERITAGE SIGNIFICANCE Address Pt. Lot 204 The allotment was created in 1878 and purchased shortly after Second Street wards by Captain Hugh King. In 1878, Captain Hugh King, who Postcode Morgan was commonly known as the "Grand Old Man of the Murray" moved to Morgan, where he established his steamer operations. Section He also constructed several houses adjacent to his own home Hundred E.ba and rented these to his employees. This section of houses on County the west side of Second Street has, therefore, been known as L.G.A. Morgan King's Row. S.H.P. Region 5 The residence is located within the early township of A.M.G. Ref. 6829-IV Morgan and because of the use of indigenous building materials, scale and style, it is an integral part of the colonial character of the Morgan Heritage Area. SUBJECT The building is a typical square plan, dressed limestone residence of the 1890-1900 period. External walls remain un-2.2 painted. The roof is corrugated iron. The building was constructed for use as a residence and continues to be used as such. It is in good structural condition and has not altered significantly since construction. PERIOD State Study Area 1881-1905 TYPE OF ITEM REFERENCES LAND Natural feature "Morgan Heritage Study" Working Paper 3, p.36 Historical site Historical Gdn. BUILDING STRUCTURE PHYSICAL CONDITION Verbal Archival photographs PHOTOGRAPH STATUS Film No. Negative No. 843 14 Reg. of State Her. Items Direction of view to W Reg. Interim L Nominated [National Estate Reg. Proposed L National Trust CL RL File

IIS/D4/25.11.81

RECOMMENDATION

A) State (B) Local PREPARED BY
HERITAGE INVESTIGATIONS

Date: 1984

Other

HERITAGE SURVEY HERITAGE SURVEY REGION 5 Australian IDENTIFICATION SHEET ITEM Item Ref. No. Heritage Act Office Use ITEM NAME: House 1978-80 ITEM No. Former or other Captain King's Former DOCKET No. Residence LOCATION HERITAGE SIGNIFICANCE Lot 203 Address Morgan is identified with the River Murray trade: therein Second Street lies its significance. It is in this context that Captain Town Morgan Postcode Hugh King is historically significant, for he established the Section important Gem Line of steamers and used Morgan as his base of operations. This property was purchased by King in 1878, and Hundred Eba County presumably the dwelling was erected soon thereafter. It is L.G.A. significant because of its association with King, and because Morgan S.H.P. Region 5 its style and character is reminiscent of the early history A.M.G. Ref. 6829-IV of Morgan. The weatherboard building remains in good condition. The weatherboard came presumably from McLean's Sawmill on the SUBJECT east side of the river which was reported to be producing "some very good timber in the way of floor joists, weather-2.1 4.10 boards etc." (Adelaide Observer September 14, 1878, page 7). The residence is located within the early township of Morgan and because of the use of indigenous building materials, scale PERIOD and style, it is an integral part of the colonial character State of the Morgan Heritage Area. Study Area 1853-80 TYPE OF ITEM REFERENCES LAND Natural feature Historical site "Morgan Heritage Study" Working Paper 3, p. 35 Historical Gdn. Burgess, Cyclopedia of South Australia Vol. 2, pp 923-24 BUILDING STRUCTURE PHYSICAL CONDITION Verbal Archival photographs Negative No. 13 STATUS PHOTOGRAPH Film No. 843 Reg. of State Her. Items Direction of view to W Reg. Interim L Nominated L National Estate Reg. Proposed L National Trust CL RL File Other RECOMMENDATION A) State X (B) Local PREPARED BY

HERITAGE INVESTIGATIONS

1984

	South Australian	ITEM IDENTIFICATION SHEET	Item Ref. No. 33
	Heritage Act 1978-80	ITEM NAME: House Former or other Bowden Residence	Office Use ITEM No. DOCKET No.
	HERITAGE SIGNIFT The allotment 20 afterwards by Ca George Brunskill at the rear of the at the time of the time of the early 1900's The residence is and because of the scale and style character of the	LOCATION Pt. Lot 202 Address Second Street Town Morgan Postcode Section Hundred Eba County L.G.A. Morgan S.H.P. Region 5 A.M.G. Ref. 6829-IV	
			PERIOD State Study Area 1881-1905
	Verbal	e Study" Working Paper 3, p.34	TYPE OF ITEM LAND Natural feature Historical site Historical Gdn. BUILDING STRUCTURE PHYSICAL CONDITION
IIS/D4/25.11.81	Archival photograph Direction of vie	Film No. 843 Negative No. 12	STATUS Reg. of State Her. Items Reg. Interim L. Nominated I National Estate Reg. Proposed L. National Trust CL RL File I Other RECOMMENDATION
/SII			(A) State X (B) Local PREPARED BY HERITAGE INVESTIGATIONS Date:

PROJECT HERITAGE SURVEY HERITAGE SURVEY REGION 5 South Australian ITEM IDENTIFICATION SHEET Item Ref. No. Heritage Act Office Use ITEM NAME: House 1978-80 ITEM No. Former or other Collins Residence DOCKET No. LOCATION HERITAGE SIGNIFICANCE Lot Pt. 202 Address The allotment 202 was created in 1878 and purchased shortly Second St. afterwards by Captain Hugh King. He sold it in 1889 to Town Morgan George Brunskill who owned an Iron Store on First Street at Postcode the rear of the Terminus Hotel. The allotment was vacant at Section the time of transfer and remained so until after 1900. Eba Hundred County The residence is a typical square plan, limestone residence L.G.A. of the early 1900's. The roof is corrugated iron. Morgan S.H.P. Region 5 The residence is located within the early township of Morgan A.M.G. Ref. 6829-IV and because of the use of indigenous building materials, scale and style, it is an integral part of the colonial character of the Morgan Heritage Area. SUBJECT 2.2 PERIOD State Study Area 1881-1905 TYPE OF ITEM REFERENCES LAND Natural feature "Morgan Heritage Study" Working Paper 3, p. 33 Historical site Historical Gdn. BUILDING STRUCTURE PHYSICAL CONDITION Verbal Archival photographs STATUS PHOTOGRAPH Negative No. Film No. 843 11 Reg. of State Her. Items Direction of view to NW Reg. Interim L. Nominated L National Estate Reg. Proposed L National Trust CL RL File Other RECOMMENDATION

A) State X (B) Local ___

HERITAGE INVESTIGATIONS

1984

PREPARED BY

HERITAGE SURVET HERITAGE SURVEY REGION 5 South Australian IDENTIFICATION SHEET Item Ref. No. 37 ITEM Heritage Act Office Use ITEM NAME: House 1978-80 ITEM No. Former or other Dunk Residence DOCKET No. LOCATION HERITAGE SIGNIFICANCE Lot 206 Address Second Street The allotment was created in 1878. The first Council Assess-Town Morgan ment of 1888 shows the owner and occupier as A.L. Dunk. The Postcode Dunk family played an important role in the commercial life Section of early Morgan. Albert Landseer Dunk came to Morgan in Hundred Eba 1884 to manage A.H. Landseer Limited's operations at Morgan County and was also the agent for the Gem Navigation Company of L.G.A. Morgan Captain Hugh King. His house was built in about 1885. He S.H.P. Region 5 served several terms on the District Council. The house A.M.G. Ref. 6829-IV is an important part of the colonial character of the Morgan Heritage Area because of its age, style and method of construction, which are reminiscent of the early days of SUBJECT Morgan. 2.2 The building is a detached house built partly of limestone and partly of weatherboard. It has a corrugated iron roof. PERIOD State Study Area 1881-1905 TYPE OF ITEM REFERENCES LAND Natural feature Historical site "Morgan Heritage Study" Working Paper 3, p.32 Historical Gdn. Burgess, Cyclopedia of South Australia, vol. 2, p.923 BUILDING STRUCTURE PHYSICAL CONDITION Verbal Archival photographs 843 Negative No. STATUS PHOTOGRAPH Film No. Reg. of State Her. Items to W Direction of view Reg. Interim L Nominated National Estate Reg. Proposed L National Trust CL RL File Other

RECOMMENDATION

PREPARED BY

Date:

(A) State 🔀 (B) Local

HERITAGE INVESTIGATIONS 1984

IS/D4/25.11

ことくりわって HERITAGE SURVEY HERITAGE SURVEY REGION 5 South Australian IDENTIFICATION SHEET ITEM Item Ref. No. Heritage Act Office Use ITEM NAME: Former Shop 1978-80 ITEM No. Former or other Bishop Residence DOCKET No. LOCATION HERITAGE SIGNIFICANCE Pt. Lot 209 Address This is one of a group of buildings constructed in about 1880 First Street by James Symons for use as shops. It was at one time the Town Morgan premises of A.H. Edwards, Saddler and Bootmaker. The Postcode building is an integral part of the Morgan Heritage Area Section because of its age, style and method of construction. Hundred Eba County The building was originally used as a shop but has more L.G.A. Morgan recently been converted into a residence. It is built of S.H.P. Region 5 painted limestone walls with corrugated iron roof. A.M.G. Ref. 6829-IV The front wall contains fine dressed stone and the side walls are of rough stones. SUBJECT 2.2 4.6 PERIOD State Study Area 1853-1880 TYPE OF ITEM REFERENCES LAND Natural feature Historical site "Morgan Heritage Study", Working Paper 3, p.31 Historical Gdn. BUILDING STRUCTURE PHYSICAL CONDITION Verbal Archival photographs PHOTOGRAPH Film No. Negative No. STATUS 843 Reg. of State Her. Items Direction of view to NW Reg. Interim L Nominated __ National Estate Reg. Proposed L National Trust CL RL File Other RECOMMENDATION (A) State X (B) Local PREPARED BY

> HERITAGE INVESTIGATIONS 1984

Date:

IIS/D4/25.11.81

MEHILAGE SURVET HERITAGE SURVEY REGION 5 South Australian IDENTIFICATION SHEET ITEM Item Ref. No. Heritage Act Office Use ITEM NAME: Former Shop 1978-80 ITEM No. Seton Residence Former or other DOCKET No. LOCATION HERITAGE SIGNIFICANCE Address Pt. Lot 209 This is one of a group of buildings constructed in about 1880 First Street Town by James Symons for use as shops. It was at one time the Morgan Postcode local office of the stock firm Goldsbrough Mort. Section The building is an integral part of the Morgan Heritage Area Hundred Eba because of its age, style and method of construction. County L.G.A. Morgan The building was originally used as a shop but has more S.H.P. Region 5 recently been converted into a residence. It is built of A.M.G. Ref. 6829-IV painted limestone walls with corrugated iron roof. The front wall and south side wall contain fine dressed stone. A section has been added on to the north side. SUBJECT 2.2 4.6 PERIOD State Study Area 1853-1880 TYPE OF ITEM REFERENCES LAND Natural feature "Morgan Heritage Study", Working Paper 3, p.30 Historical site Historical Gdn. BUILDING STRUCTURE PHYSICAL CONDITION Verbal Archival photographs PHOTOGRAPH Film No. Negative No. STATUS 843 Direction of view Reg. of State Her. Items Reg. Interim L. Nominated ___ National Estate Reg. Proposed L. National Trust CL RL File Other RECOMMENDATION (A) State 🏻 (B) Local PREPARED BY

IIS/D4/25.11.81

HERITAGE INVESTIGATIONS

HERITAGE SURVEY HERITAGE SURVEY REGION 5 South Australian IDENTIFICATION SHEET ITEM Item Ref. No. Heritage Act Office Use ITEM NAME: 1978-80 ITEM No. Former or other Specht Residence DOCKET No. LOCATION HERITAGE SIGNIFICANCE Pt. Lot 209 Address Eight Street The residence was originally the home of the Morgan pioneer Town Morgan James Symonds. He conducted a hotel on the river flat at Postcode North West Bend for a decade prior to the establishment of Section Morgan in 1878. He built this residence in about 1880. Hundred Eba The attractive house is an integral part of the colonial County character of the Morgan Heritage Area because of its age, L.G.A. Morgan style and method of construction. S.H.P. Region 5 A.M.G. Ref. 6829-IV The building is a five room residence constructed on two levels on a sloping site. The walls are of dressed, limestone which has been painted and the roof is of SUBJECT corrugated iron. 2.2 The house is in good structural condition, is well maintained and has not altered significantly since construction. PERIOD State Study Area 1853-80 TYPE OF ITEM REFERENCES LAND Natural feature "Morgan Heritage Study", Working Paper 3, p.29 Historical site Historical Gdn. BUILDING STRUCTURE PHYSICAL CONDITION Verbal Archival photographs STATUS PHOTOGRAPH Film No. Negative No. 843 Reg. of State Her. Items Direction of view Reg. Interim L ___ Nominated [National Estate Reg. Proposed L National Trust CL RL File Other RECOMMENDATION

IS/D4/25.11.81

RECOMMENDATION

A) State (B) Local PREPARED BY
HERITAGE INVESTIGATIONS

Date: 1984

PERHAGE SURVET HERITAGE SURVEY REGION > South Australian 41 IDENTIFICATION SHEET ITEM Item Ref. No. Heritage Act Office Use ITEM NAME: Shop and Residence 1978-80 ITEM No. Former or other Eudunda Farmers DOCKET No. LOCATION HERITAGE SIGNIFICANCE Lot 18 Address This is a group of 3 buildings. The allotment was created in First Street 1878. The shop was built for H. Van Alpen in 1892 and was Town Morgan later taken over by John Symons. It was purchased by Postcode Eudunda Farmers in 1923 and is still owned by the group. The Section shop is constructed of sawn, limestone with some Kunkar stones Hundred Eba used in the rear wall. The roof is corrugated iron. A County residence is attached to the shop and is of similar construct L.G.A. Morgan ion and finish. The storeroom along the rear of the property S.H.P. Region 5 is also built of local limestone and remains in an attractive A.M.G. Ref. 6829-IV unpainted condition. The trading establishment of John Symons was well known to the SUBJECT river traders, and rated a special mention in the 1909 Cyclopedia of South Australia which wrote: "A well assorted stock 2.2 is carried, comprising groceries, draperies, tinware, hard-4.6 ware, fancy goods, tobacco, boots and shoes, ironmongery etc. in fact, all the branches of a well-fitted-up general emporium." John Symons was the first Chairman of the District Council of PERIOD Morgan and took an active interest in the affairs of the State early township. The group form an integral part of the Morgan Heritage Area Study Area because of their location in the early commercial area, their 1881-1905 age, style and method of construction. The buildings are being used as shop, residence and storeroom TYPE OF ITEM according to their original uses. LAND Natural feature All of the buildings are in good structural condition and are Historical site well maintained. Historical Gdn. BUILDING REFERENCES STRUCTURE "Morgan Heritage Study" Working Paper 3, pp 27-28 PHYSICAL CONDITION J.W.R. White, Morgan Centenary 1878-1978, p.103 Verbal Archival photographs Film No. 843 PHOTOGRAPH Negative No. STATUS Direction of view Reg. of State Her. Items Reg. Interim L. Nominated National Estate Reg. Proposed L National Trust CL RL File MORGAN SUPERMARKE Other RECOMMENDATION (A) State 🔀 (B) Local PREPARED BY

> HERITAGE INVESTIGATIONS 1984

Date:

IIS/D4/25.11.81

HERITAGE SURVEY HERITAGE SURVEY REGION 5 South Australian IDENTIFICATION SHEET ITEM Item Ref. No. 42 Heritage Act ITEM NAME: Office Use House 1978-80 ITEM No. Former or other French Residence DOCKET No. LOCATION HERITAGE SIGNIFICANCE Address Pt. Lot 17 The allotment 17 was created in 1878 and resubdivided in First Street Town 1898. The residence was built in 1890. Morgan Postcode The building is a typical square plan, dressed limestone Section residence of the 1890 period. The roof is corrugated iron. Hundred Eba The front verandah is on the street boundary and has been County partly enclosed. Morgan L.G.A. S.H.P. Region 5 The residence is located within the core area of the early A.M.G. Ref. 6829-IV township of Morgan and because of its location, scale, style and materials it is an integral part of the colonial character of the Morgan Heritage Area. SUBJECT 2.2 PERIOD State Study Area 1881-1905 TYPE OF ITEM REFERENCES LAND Natural feature "Morgan Heritage Study", Working Paper 3, p. 26 Historical site Historical Gdn. BUILDING STRUCTURE PHYSICAL CONDITION Verbal Archival photographs STATUS PHOTOGRAPH Film No. Negative No. 843 Reg. of State Her. Items Direction of view to NW Reg. Interim L. Nominated ____ National Estate Reg. Proposed L National Trust CL RL File Other RECOMMENDATION

IIS/D4/25.11.81

RECOMMENDATION

(A) State X (B) Local PREPARED BY
HERITAGE INVESTIGATIONS

Date: 1984

HERITAGE SURVEY HERITAGE SURVEY REGION 5 South Australian **IDENTIFICATION SHEET** ITEM Item Ref. No. Heritage Act Office Use ITEM NAME: House 1978-80 ITEM No. Former or other Croft Residence DOCKET No. LOCATION HERITAGE SIGNIFICANCE Pt. Lot 17 Address Allotment 17 was created in 1878 and resubdivided in 1898. First Street This residence was built in the 1890s. Town Morgan Postcode The building is a typical square plan, dressed, limestone Section residence of the 1890s period. The roof is corrugated iron. Hundred Eba County The residence is located within the core area of the early township of Morgan and because of its location, scale, style L.G.A. Morgan S.H.P. Region 5 and materials it is an integral part of the colonial char-A.M.G. Ref. 6829-IV acter of the Morgan Heritage Area. SUBJECT 2.2 PERIOD State Study Area 1881-1905 TYPE OF ITEM REFERENCES LAND Natural feature Historical site "Morgan Heritage Study" Working Paper 3, p.25 Historical Gdn. BUILDING STRUCTURE PHYSICAL CONDITION Verbal Archival photographs PHOTOGRAPH Film No. Negative No. 4 STATUS 843 Direction of view Reg. of State Her. Items to W Reg. Interim L Nominated ____ National Estate Reg. Proposed L National Trust CL RL _ File [Other RECOMMENDATION (A) State 🔼 (B) Local PREPARED BY HERITAGE INVESTIGATIONS

1984

Date:

IS/D4/25.11.81

HERITAGE SURVEY ITEM IDENTIFICATION

SHEET

ITEM NAME:

Former Bank of Adelaide

Former or other

Bailey residence

PRUDELL HERITAGE SURVEY REGION 5

Item Ref. No. 44

Office Use ITEM No. DOCKET No.

HERITAGE SIGNIFICANCE

The Bank of Adelaide opened its first Morgan Branch in these premises in 1884 and operated there until 1896. The building is located in the core area of the early township of Morgan and because of its location, scale, style and materials it is an integral part of the colonial character of the Morgan Heritage Area.

The building was constructed for use jointly as a banking chamber with residence attached. It is now used as a residence. The building consists of a weatherboard section at the front and a rear section of dressed limestone walls. A sleepout has been added on to part of the front and east side verandah. The roof is corrugated iron.

LOCATION

Lot 16 Address High Street

Town Morgan

Postcode

Section

Hundred Eba

County

L.G.A. Morgan

S.H.P. Region 5

A.M.G. Ref. 6829-IV

SUBJECT

4.6

PERIOD State

Study Area 1881-1904

REFERENCES

"Morgan Heritage Study" Working Paper 3, p. 24 J.W.R. White, Morgan Centenary 1878-1978, p.102 TYPE OF ITEM

LAND Natural feature Historical site Historical Gdn.

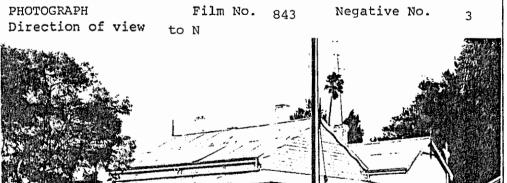
BUILDING

STRUCTURE

PHYSICAL CONDITION

Verbal

Archival photographs



STATUS

Reg. of State Her. Items Reg. Interim L.

Nominated [

National Estate

Reg. Proposed L

National Trust

CL RL File

Other

RECOMMENDATION

(A) State 🔀 (B) Local 🔲

PREPARED BY

HERITAGE INVESTIGATIONS

Date:

HEHITAGE SUHVEY HERITAGE SURVEY REGION 5 South Australian IDENTIFICATION SHEET Item Ref. No. 45 ITEM Heritage Act Office Use ITEM NAME: Cottage 1978-80 ITEM No. Former or other Schiller Residence DOCKET No. LOCATION Lot 12 HERITAGE SIGNIFICANCE Address First Street The allotment was created in 1878 and purchased by T. Morgan Town Englebrecht (or Inglebreicht), a merchant of Gawler. He Postcode transferred it to George Alexander in 1889. The cottage was Section built in 1889 for George Alexander. It is located within the core area of the early township of Morgan and because Hundred Eba of its location, scale, style and materials it is an County integral part of the colonial character of the Morgan L.G.A. Morgan S.H.P. Region 5 Heritage Area. A.M.G. Ref. 6829-IV The building was constructed for use as a residence and continues to be used as such. The residence is a typical square plan, timber framed, SUBJECT corrugated iron structure. 2.2 4.10 PERIOD State Study Area 1881-1904 TYPE OF ITEM REFERENCES LAND Natural feature Historical site "Morgan Heritage Study", Working Paper 3, p.23 Historical Gdn. BUILDING STRUCTURE PHYSICAL CONDITION Verbal Archival photographs 843 STATUS Negative No. PHOTOGRAPH Film No. to SE Reg. of State Her. Items Direction of view Reg. Interim L Nominated ___ National Estate Reg. Proposed L National Trust CL RL File Other RECOMMENDATION (A) State X (B) Local PREPARED BY HERITAGE INVESTIGATIONS

The same of the sa

US/D4/25.11.81

HERITAGE SURVEY IDENTIFICATION SHEET ITEM

PROUDEL HERITAGE SURVEY REGION 5

Item Ref. No.

ITEM NAME: Former Custom's House and Police Station Former or other

Salisbury Residence

Office Use ITEM No. DOCKET No.

HERITAGE SIGNIFICANCE

This dwelling is significant in the history of Morgan because of its use originally as a customs house, and later as a police station. It was built in 1879/80 as a customs house and was therefore closely identified with the River traffic, and indeed with the very reasons for the foundation of Morgan viz. to wrest some of the river trade from Victoria. In c1890 it was taken over by the Police Department, and continued in use until 1962. The building continues in good condition. It is of additional significance because of its location on Railway Terrace, and the manner in which it reinforces the significance of the traditional commercial area of Morgan.

The architect was the Architect-in-Chief's Office. The builder of main residence in 1879, Dunk and Chidzney. The 1926 additions were built by D. Bor and Son.

The group is presently used as a private residence and outbuildings.

Dates of Construction: House, 1879, with additions in 1926. The Cells were originally built at the old Police Station in 1879 but were dismantled and re-erected on the present site in 1891. The stables were possibly also transferred from the old Police Station.

The walls of all the buildings are of sawn, dressed limestone and because of their historic role, scale and materials, the group is an integral part of the colonial character of the Morgan Heritage Area.

REFERENCES

"Morgan Heritage Study" Working Paper 3, pp 20-21 J.W.R. White, Morgan Centenary 1878-1978, p.90

Verbal

Archival photographs

White, p.90

PHOTOGRAPH to W Direction of view

842 Film No. Negative No.



LOCATION

Lot 486 Address Railway Tce.

Town Morgan

Postcode Section

Hundred Eba

County

L.G.A. Morgan S.H.P. Region 5

A.M.G. Ref. 6829-IV

SUBJECT

3.2

3.5

4.7

PERIOD State

Study Area 1853-1880 1881-1904

TYPE OF ITEM

LAND Natural feature Historical site

Historical Gdn.

BUILDING STRUCTURE

PHYSICAL CONDITION

STATUS

Reg. of State Her. Items

Reg. Interim L. Nominated _

National Estate

Reg. Proposed L

National Trust

CL RL File

Other

RECOMMENDATION

(A) State 🔀 (B) Local 🔙

PREPARED BY

HERITAGE INVESTIGATIONS

HERITAGE SURVEY HERITAGE SURVEY REGION 5 South Australian 48 IDENTIFICATION SHEET Item Ref. No. ITEM Heritage Act Office Use ITEM NAME: Post Master's Residence 1978-80 TTEM No. Former or other DOCKET No. LOCATION Lot 443 HERITAGE SIGNIFICANCE Address Tenders for construction were called in 1879. The architect, Railway Terrace Architect-in-Chief's Office. The builder was Dunk and Morgan Town Chidzney. Contract price 675 pounds. The building was Postcode constructed originally as the Post Office and Telegraph Section Station and Post Master's residence and operated as such Eba Hundred until the commencement of the later Post Office in 1912. County has been used from then as the Post Master's residence. Morgan L.G.A. S.H.P. Region 5 The building is constructed from sawn, local limestone and is A.M.G. Ref. 6829-IV a substantial, villa style design on a prominent position overlooking the Railway Reserve and river. The building is in excellent condition being well drained and well maintained. SUBJECT The building is, externally, in near original condition even to the extent of the wooden balcony at the front which was 4.8 added in 1880. It was an important public building in the commercial area of the early township of Morgan and is an integral part of the colonial character of the Morgan Heritage Area. PERTOD The walls are of local limestone and are unpainted and the State roof is of corrugated iron. Lower sections of the front and side walls have a cement render. Study Area 1853-80 TYPE OF ITEM REFERENCES LAND Natural feature "Morgan Heritage Study" Working Paper 3, pp 18-19 Historical site J.W.R. White, Morgan Centenary 1878-1974, p.91 Historical Gdn. BUILDING STRUCTURE PHYSICAL CONDITION Verbal Archival photographs Negative No. STATUS PHOTOGRAPH Film No. 842 12 Reg. of State Her. Items Direction of view to W Reg. Interim L Nominated ___ National Estate Reg. Proposed L National Trust CL RL File Other IIS/D4/25.11. RECOMMENDATION (A) State X (B) Local PREPARED BY HERITAGE INVESTIGATIONS

1984

HERITAGE SURVEY IDENTIFICATION ITEM SHEET

Item Ref. No.

ITEM NAME:

Former or other

Morgan Post Office

Office Use ITEM No. DOCKET No.

トスハリセイヤ

HERITAGE SIGNIFICANCE

The building was constructed in three stages with walls of expertly dressed local limestone. The major part of the building is the business chamber of the Post Office with additional entrance porch and telephone exchange. The building provides a very good example of the attractiveness and fine workmanship possible with the local limestone.

The architect was the Department of Works. It was built in 1912/13 with additions in 1942.

The building is Morgan's second Post Office and although not a relic of the first Morgan township it is widely admired for the stonework in the walls. This sensitive use of indigenous building materials to blend with existing buildings and with the natural landscape makes the building a worthy part of the Morgan Heritage Area and an integral part of the Area's

The building was built specifically for use as a Post Office and continues to be used as such.

LOCATION Lot 403

Address Railway Terrace

HERITAGE SURVEY REGION 5

Morgan Town

Postcode Section

Hundred Eba

County

L.G.A. Morgan

S.H.P. Region 5

A.M.G. Ref. 6829-IV

SUBJECT

4.8

PERIOD State

Study Area 1905-40

REFERENCES

"Morgan Heritage Study" Working Paper 3, p.17 J.W.R. White, Morgan Centenary, 1878-1978, p.91 TYPE OF ITEM

LAND Natural feature Historical site Historical Gdn.

BUILDING

STRUCTURE

PHYSICAL CONDITION

Verbal

Archival photographs

PHOTOGRAPH	FIIM NO.	842	Regactive No.	11
Direction of view	to W			
		T .		Peter 1
			· 	i e
		· <u> </u>		
· · · · · · · · · · · · · · · · · · ·	10			4
			THE PROPERTY OF THE PARTY OF TH	
		Morgan	5320	
			STATE OF THE PARTY	

STATUS

Reg. of State Her. Items

Reg. Interim L. Nominated L

National Estate

Reg. Proposed L

National Trust

CL RL File

Other

250	CAMME	אור א תי	TON

(A) State 🔀 (B) Local[

PREPARED BY

HERITAGE INVESTIGATIONS


1984

IIS/D4/25.11.81

HEHHAGE DUHVEY HERITAGE SURVEY REGION 5 South Australian IDENTIFICATION SHEET Item Ref. No. ITEM Heritage Act Office Use ITEM NAME: Attached Shops 1978-80 ITEM No. Post Office Row Former or other DOCKET No. LOCATION Lot 212 HERITAGE SIGNIFICANCE Address Railway Tce., This building consists of a row of 5 shops. Improvements on the lot are first shown in the 1889 Council Morgan Town Assessment (Owner: K. Miller; occupier W.R. Von Alpen; des-Postcode cription, stores etc.) The building must have been substantial Section as the Assessed Value was 65 pounds (compare Landseer's Store, Hundred Eba 70 pounds). By 1892, ownership had transferred to George County Brand whose family owned and operated shops there for many L.G.A. Morgan years. The 3 shops at the southern end were built about 1889 S.H.P. Region 5 and the other 2 added during the 1890s. A.M.G. Ref. 6829-IV The structure is built of local limestone walls with corrugated iron roof. The sloping site provides an interesting terraced effect along the frontage. The two shops at the southern end SUBJECT have a verandah over the footpath and have large shop front 4.6 display windows with a central doorway. The three uphill shops have narrower frontages with a smaller front window and a doorway to the side. The shops formed an important part of the early commercial PERIOD centre of Morgan on Railway Terrace and are built of the State attractive local limestone which was characteristic of the early township. As such, they are an integral part of colonial character of the Morgan Heritage Area. Study Area The structure was built for use as shops and operated both as 1881-1904 shops and offices. The occupants over the years are listed in TYPE OF ITEM REFERENCES LAND Natural feature Historical site "Morgan Heritage Study", Working Paper 3, pp 15-16 Historical Gdn. BUILDING STRUCTURE PHYSICAL CONDITION Verbal Archival photographs White, Morgan Centenary, p. 131 PHOTOGRAPH Film No. Negative No. STATUS 842 Direction of view Reg. of State Her. Items Reg. Interim L Nominated ___ National Estate Reg. Proposed L National Trust CL RL File Other RECOMMENDATION (A) State 🗶 (B) Local PREPARED BY

HERITAGE INVESTIGATIONS

IIS/D4/25.11.81

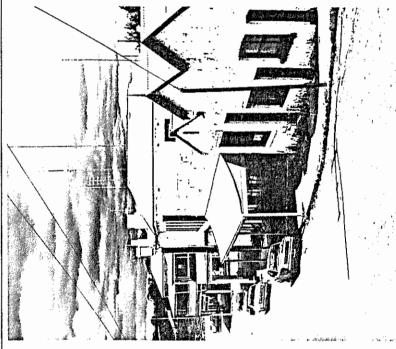


PROJECT
HERITAGE SURVEY REGION 5
Item Ref. No. 50a

L.G.A.

Morgan

Film No. 842
Negative No. 9
Direction of view to NW



Film No. 842
Negative No. 14
Direction of view to SW

Film No. Negative No. Direction of view

HEKHAGE SUKVEY HERITAGE SURVEY REGION 5 South Australian IDENTIFICATION SHEET ITEM Item Ref. No. Heritage Act Office Use ITEM NAME: Commercial Hotel 1978-80 ITEM No. Former or other DOCKET No. LOCATION HERITAGE SIGNIFICANCE Lot 213 Address Railway Terrace The Commercial Hotel is identified with the foundation of Town Morgan Morgan. It was built in 1878 for Henry Moyle of Kapunda for Postcode 355 pounds, when the town was established. It is significant Section too because it retains its original appearance externally, Hundred Eba although it has been renovated interiorly. In addition it County is an important landscape feature in the town. It is L.G.A. Morgan located in the vicinity of other major commercial buildings, S.H.P. Region 5 and thereby helps to reinforce the significance of the area A.M.G. Ref. 6829-IV adjoining the river. SUBJECT 4.6 PERIOD State Study Area 1853-80 TYPE OF ITEM REFERENCES LAND Natural feature Historical site "Morgan Heritage Study" Working Paper 3, pp 13-14 Historical Gdn. J.W.R. White, Morgan Centenary 1878-1978, p.105 BUILDING STRUCTURE PHYSICAL CONDITION Verbal Archival photographs White, p.131 Film No. 842 PHOTOGRAPH STATUS Negative No. Direction of view $_{\text{to N}}$ Req. of State Her. Items Reg. Interim L Nominated National Estate Reg. Proposed L National Trust CL RL File Other IIS/D4/25.11.81 RECOMMENDATION (A) State 🗓 (B) Local PREPARED BY HERITAGE INVESTIGATIONS

1984

HERITAGE SURVEY IDENTIFICATION ITEM

SHEET

ITEM NAME:

Terminus Hotel

Former or other

Office Use ITEM No. DOCKET No.

Item Ref. No.

PROJECT

HERITAGE SIGNIFICANCE

This hotel is one of the significant buildings of Morgan because of its age and its associations with the early history of the town. It was built in 1878 when the town was founded. A billiard room was added in about 1880. The hotel was the venue for the first meetings of the District Council which was proclaimed in 1887. It was designed by Thomas English who was also responsible for many prominent buildings in Adelaide. The hotel is also a major landscape feature of the town, and its location in the original commercial area of the town together with other major heritage items highlights the significance of this area. The hotel is in good structural condition, and though renovated interiorly, the exterior remains original in appearance.

The item includes a stone wash-house and a shed; together, the group forms an integral part of the Morgan Heritage Area. LOCATION Pt. Lots 6 & 7, Address Railway Terrace

HERITAGE SURVEY REGION 5

52

Town Morgan

Postcode Section

Hundred Eba

County

L.G.A. Morgan

S.H.P. Region 5

A.M.G. Ref. 6829-IV

SUBJECT

4.6

PERIOD State

Study Area 1853-80

REFERENCES

"Morgan Heritage Study" Working Paper 3, pp 11-12 J.W.R. White, Morgan Centenary 1878-1978, pp 104-5 South Australian Museum, Ngaiawang Folk Province, pp 173,176

Film No.

842

TYPE OF ITEM

LAND Natural feature Historical site Historical Gdn.

BUILDING STRUCTURE

PHYSICAL CONDITION

Verbal

Archival photographs White, p. 131

PHOTOGRAPH

Direction of view to W Negative No. 15 STATUS

Reg. of State Her. Items Reg. __ Interim L _

Nominated ___

National Estate

Reg. Proposed L

National Trust

CL RL File

Other

RECOMMENDATION

(A) State X (B) Local

PREPARED BY

HERITAGE INVESTIGATIONS

HERITAGE SURVEY HERITAGE SURVEY REGION 5 South Australian IDENTIFICATION ITEM SHEET Item Ref. No. 53 Heritage Act Office Use Attached Shops and Residence ITEM NAME: 1978-80 ITEM No. Former or other DOCKET No. Holloway's Newsagency LOCATION Pt. Lots 5 & 6 HERITAGE SIGNIFICANCE Address Railway Terrace The allotments 5 and 6 were created in 1878 and resubdivided Morgan Town later. Postcode Section Hundred Eba The building was constructed as a shop and residence in about County 1878 by John Symons who set up a shop there. He later L.G.A. Morgan became the first Chairman of the District council of Morgan S.H.P. Region 5 and conducted the shop at that site until opening his new A.M.G. Ref. 6829-TV shop on First Street (Eudunda Farmers). Because of its scale and construction, the building is of interest within its setting on historic Railway Terrace. The building is of SUBJECT limestone with two shops on the street frontage and a residence at the rear. The front facade is covered with a painted 4.6 cement render. PERIOD State Study Area 1853-80 TYPE OF ITEM REFERENCES LAND Natural feature Historical site "Morgan Heritage Study", Working Paper 3, p. 10 Historical Gdn. BUILDING STRUCTURE PHYSICAL CONDITION Verbal Archival photographs STATUS Film No. 842 Negative No. PHOTOGRAPH Req. of State Her. Items Direction of view to NW Reg. Interim L Nominated National Estate Reg. Proposed L National Trust CL RL File Other IIS/D4/25.11.81 RECOMMENDATION (A) State 🔀 (B) Local PREPARED BY HERITAGE INVESTIGATIONS 1984 Date:

アスししかしょ HERITAGE SURVEY HERITAGE SURVEY REGION 5 South Australian IDENTIFICATION ITEM SHEET Item Ref. No. Heritage Act Former Shop and Tea Rooms Office Use ITEM NAME: 1978-80 ITEM No. Former or other DOCKET No. LOCATION HERITAGE SIGNIFICANCE Pt. Lot 5 Address Railway Terrace The allotment 5 was created in 1878 and resubdivided later. Town Morgan The building consists of a painted, limestone walled residence Postcode at the rear with a weatherboard section fronting onto the Section Railway Terrace footpath. Eba Hundred Little is known of the early life of the building but County Morgan because of its style and construction it is of interest L.G.A. S.H.P. Region 5 within its setting on historic Railway Terrace. A.M.G. Ref. 6829-IV The building was used variously as a shop and offices and at one time operated as tea rooms. It was used as a shop prior to 1900 by early Morgan identity Mrs. Von Alpen. Because SUBJECT of its age, scale and building materials, the building is an integral part of the Morgan Heritage Area. . 4.6 PERIOD State Study Area 1881-1904 TYPE OF ITEM REFERENCES LAND Natural feature Historical site "Morgan Heritage Study", Working Paper 3, p.9 J.W.R. White, Morgan Centenary 1878-1978, p.133 Historical Gdn. BUILDING STRUCTURE PHYSICAL CONDITION Verbal Archival photographs White, p.133 PHOTOGRAPH 842 Film No. STATUS Negative No. to NW Reg. of State Her. Items Direction of view Reg. _ Interim L _ Nominated [National Estate Reg. Proposed L National Trust CL RL File Other

3/D4/25.11.81

(A) State X (B) Local PREPARED BY
HERITAGE INVESTIGATIONS
Date: 1984

RECOMMENDATION

	South Australian Heritage Act 1978-80	HEHITAGE SURVEY ITEM IDENTIFICATION SHEET	HERITAGE SURVEY REGION 5
		ITEM NAME: ANZ Bank Former or other Bank of Adelaide	Office Use ITEM No. DOCKET No.
	HERITAGE SIGNIFT The building corrattached. The withe roof of corresponding to the building is century rural basis of interest of Railway Terrace it blends well is	LOCATION Address Pt. Lot 4 Railway Terrace Town Morgan Postcode Section Hundred Eba County L.G.A. Morgan S.H.P. Region 5 A.M.G. Ref. 6829-IV	
			SUBJECT 4.6
			PERIOD State
			Study Area 1904-1940
	REFERENCES "Morgan Heritage J.W.R. White, Mo	TYPE OF ITEM LAND Natural feature Historical site Historical Gdn. BUILDING STRUCTURE PHYSICAL CONDITION	
	Verbal Archival photogr	caphs	
D4/23.11.81	PHOTOGRAPH Direction of vie	Film No. 842 Negative No. 4	Reg. of State Her. Items Reg. Interim L Nominated National Estate Reg. Proposed L National Trust CL RL File Other
1/2/1			RECOMMENDATION (A) State X (B) Local DEPARTMENT BY
			PREPARED BY HERITAGE INVESTIGATIONS
	Sold To the Sold Sold Sold Sold Sold Sold Sold Sold		Date: 1984

HERITAGE SURVEY HERITAGE SURVEY REGION 5 South Australian IDENTIFICATION SHEET ITEM Item Ref. No. 56 Heritage Act Office Use ITEM NAME: Former Landseer Warehouse 1978-80 ITEM No. Former or other DOCKET No. LOCATION HERITAGE SIGNIFICANCE Lot 2 Address Railway Terrace The former Landseer's Warehouse is a particularly significant Town Morgan item because of its identification with the foundation of Postcode Morgan. It was one of the first buildings to be built in Section the town in 1878 to take advantage of the trade which the Hundred Eba new town was to generate. It is significant too because County of its association with Albert Landseer. L.G.A. Morgan The warehouse played a prominent part in the commercial life S.H.P. Region 5 of the town as a general and bonded store. A.M.G. Ref. 6829-IV The firm of A.H. Landseer Limited was the largest trading and shipping company on the Murray and was the largest merchant company in Morgan. The building was substantially completed SUBJECT by October 19, 1878, in time for the opening of the Railway. The Governor, his party of Parliamentary dignatories and 4.6 Railway officials were entertained to a large banquet in the 4.7 store which was described by the visiting reporter from the Adelaide Observer as "a most commodious stone building 100 ft by 70 ft. in size". PERIOD The building is a prominent feature on Railway Terrace and State forms a major integral part of the Heritage Area. Its massive mellow stone walls provide one of the best remaining examples of the use of river limestone. Study Area The building was constructed for use as a general and bonded 1853-80 store and was used as such during the period of river trading TYPE OF ITEM REFERENCES LAND Natural feature "Morgan Heritage Study", Working Paper 3, pp 6-7 Historical site South Australian Museum, Ngaiawang Folk Province, pp 173, 176 Historical Gdn. BUILDING STRUCTURE PHYSICAL CONDITION Verbal Archival photographs S.A. Archives, 11897, 14965 STATUS PHOTOGRAPH Film No. Negative No. 842 Direction of view to W Reg. of State Her. Items Reg. Interim L Nominated L National Estate Reg. Proposed L National Trust CL RL File Other SHIPPING & FORWARDING

S/D4/25.11.81

RECOMMENDATION

(A) State X (B) Local PREPARED BY

HERITAGE INVESTIGATIONS

Date: 1984

	South Australian Heritage	HERITAGE SURVEY ITEM IDENTIFICATION SHEET		HERITAGE SURVEY REGION SILEM Ref. No. 56a
	Act 1978~80	ITEM NAME: For	mer Landseer Warehouse	Office Use ITEM No. DOCKET No.
	HERITAGE SIGNIF	ICANCE		LOCATION Address
	33.45 metres. With good example doorways and wire and stone capping walls are limewas being replaced with planks. Columns	Walls are built of 1 les of dressed stone adows, in lintels, wag. Door steps are ashed and the origin with new jarrah jois	indow sills, ventilators of red gum. The internal al floor is presently ts and Tasmanian oak these support the lofty	Town Postcode Section Hundred County L.G.A. S.H.P. Region 5 A.M.G. Ref.
				SUBJECT
				PERIOD State
				Study Area
	REFERENCES	***************************************		TYPE OF ITEM LAND Natural feature Historical site Historical Gdn. BUILDING STRUCTURE PHYSICAL CONDITION
	Verbal Archival photogr	aphs		
	PHOTOGRAPH Direction of vie	Film No.	Negative No.	STATUS Reg. of State Her. Items Reg. Interim L. Nominated National Estate Reg. Proposed L. National Trust CL RL File Other
/25.11.81				
IIS/D4/25	·			RECOMMENDATION (A) State (B) Local PREPARED BY
			•	HERITAGE INVESTIGATIONS

HERITAGE SURVEY ITEM IDENTIFICATION

SHEET

PROJECT

HERITAGE SURVEY REGION 5

Item Ref. No.

ITEM NAME:

Marion Lodge Former or other

Office Use ITEM No. DOCKET No.

HERITAGE SIGNIFICANCE

The buildings formed a part of the early commercial focus of Morgan on Railway Terrace and are built of the attractive local limestone which was characteristic of the early township. As such, they are an integral part of the colonial character of the Morgan Heritage Area. They were constructed between 1885 and 1890.

The front building was originally built as a shop operated in conjunction with the bakehouse alongside. Behind the shop was the residence of the proprietor. However, the dates of operation of the bakehouse and shop are not known precisely and the First Council Assessment of 1888 gives the use as 'residential'. By 1892 the premises are shown as a'store' operated by Mrs. Duggin. There is also an outbuilding of stone and iron.

The group is an integral element in the Morgan Heritage Area and is of importance in the Area because of its construction from indigenous building materials.

LCCATION Lot 1

Address Railway Terrace

Morgan Town

Postcode Section

Eba Hundred

County

L.G.A. Morgan S.H.P. Region 5 A.M.G. Ref. 6829-IV

SUBJECT

4.6

PERIOD State

Study Area 1881-1904

REFERENCES

"Morgan Heritage Study", Working Paper 3, pp 5-6 J.W.R. White, Morgan Centenary 1878-1978, pp 127-9 TYPE OF ITEM

LAND Natural feature Historical site Historical Gdn.

BUILDING

STRUCTURE PHYSICAL CONDITION

Verbal

Archival photographs White, p.128

PHOTOGRAPH Direction of view

Film No. to NW

842 Negative No.

STATUS

Reg. of State Her. Items

Reg. Interim L Nominated ___

National Estate

Reg. Proposed L

National Trust

CL RL File Other

RECOMMENDATION

(A) State X (B) Local ...


PREPARED BY

HERITAGE INVESTIGATIONS

Date:

HERITAGE SURVEY HERITAGE SURVEY REGION 5 South Australian ITEM IDENTIFICATION SHEET Item Ref. No. Heritage Act Office Use ITEM NAME: Railway Reserve Complex 1978-80 ITEM No. Former or other DOCKET No. LOCATION HERITAGE SIGNIFICANCE Address Town In 1878, Morgan was established and the railway extended Morgan there from Kapunda so that South Australia might recapture Postcode some of the river trade which had been lost to Victoria. Section Thus the railway was fundamental to Morgan. Besides Hundred Eba directing Upper Murray produce to Adelaide the Morgan County railhead also became the means of first founding, and then L.G.A. Morgan supplying the several settlements which were founded above S.H.P. Region 5 Morgan. It is because of this that the several railway A.M.G. Ref. 6829-IV items which remain in the one-time station reserve are so 54 37740 623290 significant. SUBJECT 2.2 2.3 4.7 4.10 PERIOD State Study Area 1853-80 TYPE OF ITEM REFERENCES LAND Natural feature Institution of Engineers Australia S724 (Turntable) Historical site "Morgan Heritage Study, Working Paper 2" Historical Gdn. BUILDING STRUCTURE PHYSICAL CONDITION Verbal White, p.12 Archival photographs STATUS Negative No. PHOTOGRAPH Film No. 7 844 Reg. of State Her. Items Direction of view to SE Reg. Interim L Nominated ___ National Estate Reg. Proposed L National Trust CL RL File Other Inst. of Engineers Aust. US/D4/25.11 RECOMMENDATION A) State X (B) Local PREPARED BY HERITAGE INVESTIGATIONS

Date:




PROJECT
HERITAGE SURVEY REGION 5
Item Ref. No. 60a

L.G.A.

Morgan


(Former Railway Station and Residence)

Film No. 844
Negative No. 11
Direction of view to W



(Master Mechanic's Cottage)

Film No. 844
Negative No. 3
Direction of view to NE



Film No. 844
Negative No. 5
Direction of view to E
(Railway Cottages)

TEHHAGE SURVET HERITAGE SURVEY REGION > South Australian IDENTIFICATION SHEET ITEM Item Ref. No. Heritage Act Office Use ITEM NAME: 1978-80 Morgan Wharf Complex ITEM No. Former or other DOCKET No. LOCATION HERITAGE SIGNIFICANCE Address The Wharf is perhaps the most significant heritage item in Town Morgan Morgan - exemplifying, as it does the very raison d-etre of Postcode the town. The wharf was built in three stages from 1877 Section to 1912. Together with the construction of the railway from Hundred Eba Kapunda, the wharf was to be the means whereby South County Australia could regain some of the Murray trade which had L.G.A. Morgan been lost to Victoria with the construction of the railway S.H.P. Region 5 to Echuca. Besides its historical significance, the A.M.G. Ref. 6829-IV wharf remains a significant structure - built as it is on 54 37750 623300 massive red-gum piles. It remains structurally sound, though some piles, and much of the decking, needs replacing. SUBJECT The several goods sheds have been demolished, though several of the structures associated with the railway terminus are 4.7 extant. 4.10 PERIOD State Study Area 1853-80 TYPE OF ITEM REFERENCES LAND Natural feature Institution of Engineers Australia, S602 Historical site "Morgan Heritage Study Working Paper 2" Historical Gdn. J.W.R. White, Morgan Centenary 1878-1978, pp 10 BUILDING STRUCTURE PHYSICAL CONDITION Verbal Archival photographs White, pp 12, 14, 20 PHOTOGRAPH Film No. Negative No. STATUS 844 Direction of view Reg. of State Her. Items Reg. Interim L. Nominated ____ National Estate Reg. Proposed L National Trust CL RL File Other Inst. of Engineers Aust. RECOMMENDATION

3/D4/25.11.81

RECOMMENDATION

(A) State X (B) Local PREPARED BY
HERITAGE INVESTIGATIONS

