

Environmental Unit Department of Road Transport

# HERITAGE SURVEY OF THE RIVER MURRAY

HERITAGE SURVEY OF THE MURRAY RIVER

(REGION 5 - SOUTH AUSTRALIA)

#### PART TWO

8. D.C. PARINGA

ITEM IDENTIFICATION SHEETS

LIBRARY
TRANSPORT SA
PO BOX 1
WALKERVILLE
SA 5081

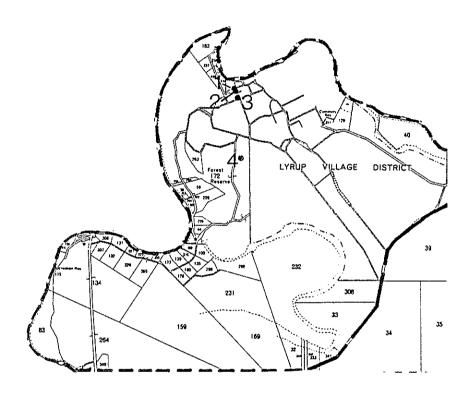
Prepared for the Heritage Conservation Branch of the Department of Environment and Planning by John Dallwitz and Susan Marsden of Heritage Investigations, assisted by Peter Donovan of Donovan and Associates. Adelaide 1984.

Funded under the National Estate Financial Assistance Programme.

# DISTRICT COUNCIL OF PARINGA

## SOUTH-WESTERN SECTION

ITEM NO.	ITEM	SOURCE	SUBJECT	PERIOD	CURRENT STATUS	RECOMMEND- ATION
1	Former Water Master's Residence	МВ	1.4	1906-40		В
2	Former Lyrup Bakery	#	1.4 4.6	1881-1905		В
3	Former Lyrup School	#	1.4 2.6 4.8	1881-1905		A
4	Cemetery	#	1.4	1881-1905		A



HERITAGE SURVEY REGION 5

D.C. boundary Region boundary

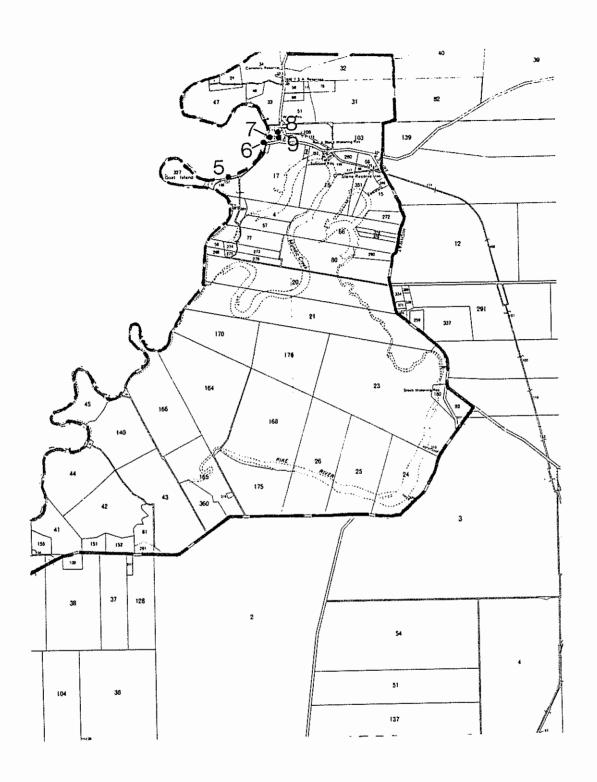
Refer to town map

Scale 1:100,000 Heritage Investigations 1984

# DISTRICT COUNCIL OF PARINGA

## SOUTH-EASTERN SECTION

ITEM NO.	ITEM	SOURCE	SUBJECT	PERIOD	CURRENT STATUS	RECOMMEND- ATION
5	Lock 5	#	4.9 4.10	1906-40	IE	A
6	Paringa Bridge	#	4.7 4.10	1906-40	SAHD, IE	A
7	Paringa House	#	4.1	1853-80	NT	A
8	Cemetery	AG	1.4			В
9	Paringa Railway Station	AG	4.7	1906-40		B

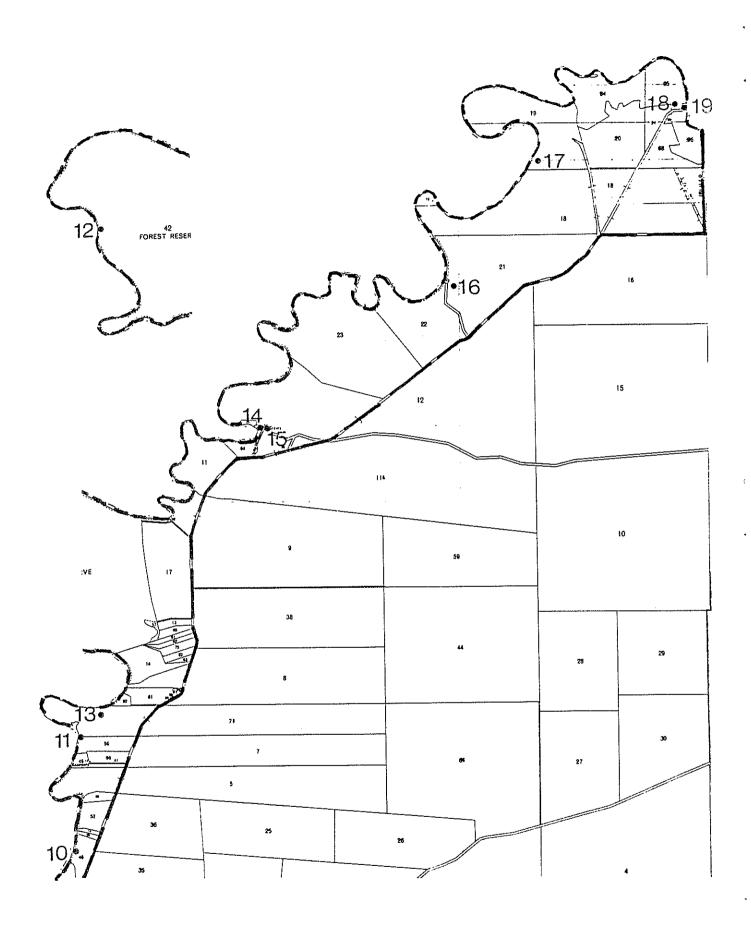


# DISTRICT COUNCIL OF PARINGA

## NORTHERN SECTION

ITEM NO.	ITEM	SOURCE	SUBJECT	PERIOD	CURRENT STATUS	RECOMMEND- ATION
10	Murtho Pump Well and Feeder Tank	#	1.4 4.9 4.10	1881-1905	NT	A
11	Paringa Limestone Quarry	#	4.2	1941-present		В
12	Internment Camp Site	#	3.4	1941-present		B
13	Cottage (Balt)	KJM	2.2	1853-80		В
14	"Wilkadene"	#	2.2 4.1 4.10	1853-80 1906-40	. A	
15	Critchel Graves	GW	2.2	1853-80		В
16	"Bunyip" Passengers' Graves	#	4.7	1853-80		A
17	"Bunyip Reach"	#	4.1	1881-1905	NT .	В
18	Stoeckel Graves	#	2.2	1906-1940		В
19	Former Border Cliffs Customs House	#	3.2	1853-80	NT	A

GW : Grace Wilkinson KJM : Joe Mack



HERITAGE SURVEY REGION 5

— D.C. boundary

Region boundary

Refer to town map

• Item location

Scale 1:100,000 Heritage Investigations 1984

D.C. PARINGA NORTHERN SECTION

#### HERITAGE SURVEY IDENTIFICATION SHEET ITEM

Former Lyrup School

Former or other

ITEM NAME:

HERITAGE SURVEY REGION 5

Item Ref. No.

ITEM No. DOCKET No.

#### HERITAGE SIGNIFICANCE

The former Lyrup School is closely identified with the river settlement of Lyrup and exemplifies much of what the settlement stood for. It was built in the late 1890s and used for a number of communal activities, having served as a school, hall and post office until c.1936 when it was converted for use as a private residence. Though thirteen village settlements were founded in 1895, Lyrup is particularly significant because it is the only one to have survived as such; five of the others had been disbanded by 1897, three others reverted to the government, while the remaining three reverted to private ownership. The village settlement scheme represented a bold attempt to relieve the distress which was prevalent in Adelaide at that time.

LOCATION

Office Use

Address Wilson St.

Lyrup Town

Postcode Section

Hundred Paringa

County

Paringa L.G.A.

S.H.P. Region 5

A.M.G. Ref. 7029-III 54 46740 620910

SUBJEC'
---------

1.4

2.6

4.8

PERIOD State

Study Area 1881-1905

#### REFERENCES

Williams, The making of the South Australian landscape, pp 238-9.

TYPE OF ITEM

LAND Natural feature Historical site Historical Gdn.

BUILDING STRUCTURE

PHYSICAL CONDITION

Marg Bollenhagen, 1983 Verbal Archival photographs

PHOTOGRAPH Film No. Direction of view to W

769 Negative No.

STATUS

Reg. of State Her. Items Reg. Interim L

Nominated L National Estate

Reg. Proposed L

National Trust

Other


CL RL File

RECOMMENDATION

(A) State X (B) Local

PREPARED BY

HERITAGE INVESTIGATIONS



PRUJECT HERITAGE SURVEY HERITAGE SURVEY REGION 5 South Australian IDENTIFICATION ITEM SHEET Item Ref. No. 4 Heritage Act Office Use ITEM NAME: Cemetery 1978-80 ITEM No. Former or other Lyrup Village Cemetery DOCKET No. LOCATION HERITAGE SIGNIFICANCE Address This site is of heritage significance because of its Lyrup Town identification with the village settlement of Lyrup. Postcode Though thirteen village settlements were founded in 172 Section 1895, Lyrup is particularly significant because it is Hundred Paringa the only one to have survived as such; five of the others County had been disbanded by 1897, three others reverted to the Paringa L.G.A. government, while the remaining three reverted to private S.H.P. Region 5 A.M.G. Ref. 7029-III 54 46750 620750 ownership. The village settlement scheme represented a bold attempt to alleviate some of the distress which was prevalent in the capital at that time. Though the cemetery is no longer maintained, it demonstrates the SUBJECT longevity of Lyrup. 1.4 PERIOD State Study Area 1881-1905 TYPE OF ITEM REFERENCES LAND Natural feature Williams, The making of the South Australian landscape, Historical site X pp 238-9 Historical Gdn. BUILDING STRUCTURE PHYSICAL CONDITION Marg Bollenhagen, 1983 Verbal Archival photographs 769 STATUS PHOTOGRAPH Film No. Negative No. 15 Reg. of State Her. Items Direction of view to N Reg. Interim L Nominated [ National Estate Reg. Proposed L National Trust CL RL File Other

RECOMMENDATION (A) State 🔀 (B) Local 🔲 PREPARED BY HERITAGE INVESTIGATIONS 1983 Date:

HEKHAGE SURVEY South HERITAGE SURVEY REGION 5 Australian IDENTIFICATION ITEM SHEET Item Ref. No. Heritage Act Lock 5 Office Use ITEM NAME: 1978-80 ITEM No. Former or other DOCKET No. LOCATION HERITAGE SIGNIFICANCE Address Lock No. 5 was the third of the nine locks to be built along the River Murray in South Australia and N.S.W. It Town Paringa was completed in 1925, and is a Boule type as are the Postcode Section 157 others. It is significant because of the manner in which it reflects the efforts of South Australians to harness the Hundred scarce water resources of this particularly dry State. It County is of additional significance as a tangible result of the L.G.A. Paringa historic River Murray agreement of 9 September 1914 which S.H.P. Region 5 bound the Commonwealth and the States of New South Wales, A.M.G. Ref. 7029-I 54 47830 621670 Victoria and South Australia to work together to develop the resources of the River Murray and to foster irrigation. This lock and weir was part of a grand scheme to include SUBJECT also the Darling and Murrumbidgee Rivers. 4.9 4.10 PERIOD State Study Area 1906-1940 TYPE OF ITEM REFERENCES LAND Natural feature Institution of Engineers, 5691; Historical site Notes in John Tolley Collection (1983) Historical Gdn. Souvenir of River Murray Barrages, 1940. BUILDING STRUCTURE PHYSICAL CONDITION Verbal Archival photographs PHOTOGRAPH Film No. 764 Negative No. STATUS Direction of view to NE Reg. of State Her. Items Reg. Interim L Nominated \_\_\_\_ National Estate Reg. Proposed L National Trust CL RL File Other Institution of Engineers Х IIS/D4/25.11 RECOMMENDATION (A) State 🏻 (B) Local PREPARED BY

HERITAGE INVESTIGATIONS

1983

#### HERITAGE SURVEY ITEM IDENTIFICATION SHEET

Paringa Bridge

PROJECT

HERITAGE SURVEY REGION 5

Item Ref. No.

Office Use ITEM No. DOCKET No.

#### HERITAGE SIGNIFICANCE

ITEM NAME:

Former or other

The Paringa Bridge is a particularly significant engineering relic, because of the feature which permitted a section to be raised to allow the passage of river boats. It was designed by engineers of the South Australian Railways and fabricated by Perry Engineering of Adelaide, and was opened on 31 January 1927. Originally it was designed for both road and rail traffic: subsequently roads were added on either side to permit the separation of the traffic. Besides being one of the earliest and most significant of the bridges to span the Murray, it is also one of the most significant early steel bridges in South Australia: the pivotting Jervois Bridge at Port Adelaide has long since been removed. The bridge and associated railway played an important role in facilitating local communications in the area at times of major flooding.

LOCATION

Address Sturt Highway

Town Paringa

Postcode

Section 122

Hundred Paringa

County

L.G.A. Paringa

S.H.P. Region 5

A.M.G. Ref. 7029-I

54 47930 621760

#### SUBJECT

4.7

4.10

PERIOD State

Study Area 1906-1940

#### REFERENCES

Institution of Engineers, 23 S.A. Highways Department, 227 Railways Institute Magazine March April 1972 p. 7 Jack Ansell - "Bridges"

TYPE OF ITEM

LAND Natural feature Historical site Historical Gdn.


BUILDING

STRUCTURE

PHYSICAL CONDITION

Verbal

Archival photographs



STATUS

Reg. of State Her. Items

Reg. Interim L Nominated [

National Estate

Req. Proposed L

National Trust

CL RL File

Other

Institution of

Engineers

Х

S.A. Highways Dept.

RECOMMENDATION


A) State X (B) Local X

PREPARED BY

HERITAGE INVESTIGATIONS

Date: 1983

IS/D4/25.11.81




HERITAGE SURVEY REGION 5

Item Ref. No. 6(a)


L.G.A.

Paringa

Film No. 764
Negative No. 1
Direction of view to E



Film No. 764
Negative No. 4
Direction of view to E



Film No. 764
Negative No. 7
Direction of view to NW

#### HERITAGE SURVEY ITEM IDENTIFICATION SHEET

ITEM NAME:

Paringa House

Former or other

PROJECT HERITAGE SURVEY REGION 5

Item Ref. No. 7

Office Use ITEM No. DOCKET No.

#### HERITAGE SIGNIFICANCE

Paringa House is the last relic of a one time important and prosperous pastoral station. The station was taken up by Daniel Cudmore in 1859, but managed by his son James Francis Cudmore who was long associated with the property from which the nearby town took its name. J.F. Cudmore transformed the original cattle station into a sheep run: at one time 28,000 sheep were shorn. And it was he who built the opulent Paringa Hall at Brighton in 1882 - naming it after the Murray sheep station. The present homestead is the second to be built on the station: it was built on high ground after the flood of 1870 inundated the original house. Geo Chaffey lived here for two years while the irrigation area about Renmark was being established.

The homestead stands on an elevated position overlooking the river, and it was near this point that the river was crossed in the early days of overlanding from Sydney to Adelaide.

LOCATION Address

Town Paringa Postcode 112 Section Paringa Hundred

County

Paringa L.G.A. S.H.P. Region 5 A.M.G. Ref. 7029-I 54 47940 621770

SUBJECT 4.1

PERIOD State

Study Area 1853-1880

REFERENCES

Cockburn, Pastoral Pioneers, Vol. 2, p. 17. National Trust, 1898

Civic Record (1936), p.776

TYPE OF ITEM

LAND Natural feature Historical site Historical Gdn.

BUILDING STRUCTURE

PHYSICAL CONDITION

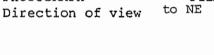
Verbal

Renmark National Trust Museum Archival photographs

PHOTOGRAPH

764 Film No.

Negative No. 8



Reg. of State Her. Items	Š
Reg. Interim L.	
Nominated	
Mational Estate	
Reg. Proposed L	
Mational Trust	
CL RL File X	_

Other

STATUS


RECOMMENDATION

(A) State 🖾 (B) Local 🗔


PREPARED BY

HERITAGE INVESTIGATIONS

Date: 1983



[IS/D4/25.11.8]



PROJECT
HERITAGE SURVEY REGION 5
Item Ref. No. 7(a)

L.G.A. Paringa

(Oil painting of Paringa Homestead in collection of Penmark National Trust Museum)

Film No. 761
Negative No. 6
Direction of view

# LIBRARY TRANSPORT SA PO BOX 1 WALKERVILLE SA 5081

Film No. Negative No. Direction of view

Film No. Negative No. Direction of view

#### HERITAGE SURVEY IDENTIFICATION ITEM SHEET

Murtho Pump Well and Feeder

Tank Former or other

ITEM NAME:

PROJECT HERITAGE SURVEY REGION 5

Item Ref. No. 10

Office Use ITEM No. DOCKET NO.

#### HERITAGE SIGNIFICANCE

This complex is important because of its identification with the one-time village settlement of Murtho, and in particular because the pump and tank was the reason for Murtho's very existence as an irrigation settlement in what was generally considered near desert. The village settlement scheme was a particularly significant feature of the history of South Australia because of the manner in which it sought to relieve distress in Adelaide by establishing cco-operative village settlements in parts of country South Australia in 1893-4. Six of the thirteen settlements were abandoned by 1900 - including Murtho: six of the others reverted to the Government or private ownership and were reorganised. This site poignantly exemplifies the fate of the village settlement scheme in general.

LOCATION Address

Postcode 46 Section Murtho Hundred County

L.G.A. Paringa S.H.P. Region 5 7029-I A.M.G. Ref. 54 47970 622070

SUBJECT 1.4 4.9

4.10

PERIOD State

Study Area 1881-1905

REFERENCES National Trust of S.A., 1904 Williams, The making of the South Australian landscape, pp 238-9.

TYPE OF ITEM LAND Natural feature Historical site Historical Gdn.

BUILDING STRUCTURE PHYSICAL CONDITION

Verbal

Archival photographs

770 Negative No. Film No. PHOTOGRAPH to W Direction of view

STAT	IJ\$
Dog	_

Reg. of State Her. Items
Reg. Interim L Nominated [

National Estate

Reg. Proposed L National Trust


Other

CL RL File X

RECOMMENDATION

(A) State 🔼 (B) Local 🔲 PREPARED BY

HERITAGE INVESTIGATIONS






HERITAGE SURVEY REGION 5
Item Ref. No. 10(a)


L.G.A. Paringa

(Pump suction pipe relic)

Film No. 770
Negative No. 15
Direction of view to SW



Film No. 771
Negative No. 2
Direction of view to S



Film No. 771
Negative No. 3
Direction of view to E

#### HERITAGE SURVEY IDENTIFICATION ITEM SHEET

"Wilkadene"

Former or other

ITEM NAME:

PRUJECT HERITAGE SURVEY REGION 5

Item Ref. No.

Office Use ITEM No. DOCKET NO.

#### HERITAGE SIGNIFICANCE

The small and picturesque limestone cottage is a significant heritage item because of its association with the original Paringa Station which was taken up by Daniel Cudmore in 1859. This was built as an outstation to Paringa - and is now one of the oldest surviving dwellings in the upper Murray. It was built in c.1860 from locally quarried limestone and the form of the original cottage - the three front rooms - is evident. It remains in good condition.

The later, more modern house nearby is also an important item. It was built for Arthur Wilkinson in 1913 by Duncan of Wentworth and is remarkable for the features which have been incorporated to suit the dwelling to the climate of the area. It features high ceilings, wide verandahs, and a central light well, which is 28 feet high with louvred ventilation in central goblets.

The house is constructed of rendered concrete masonry and has wide verandahs. Both buildings, now set in extensive gardens, are excellent examples of their type and of their respective eras.

**LOCATION** Address

Town Postcode

11A Section Murtho Hundred

County

Paringa L.G.A.

S.H.P. Region 5 A.M.G. Ref. 7029-I 54 48470 623200

#### SUBJECT

2.2

4.1

4.10

PERIOD State

Study Area 1853-1880 1906-1940

#### REFERENCES

National Trust of S.A., 2463

TYPE OF ITEM

LAND Natural feature Historical site Historical Gdn.

BUILDING STRUCTURE

PHYSICAL CONDITION

Grace Wilkinson, 1983 Verbal Archival photographs

PHOTOGRAPH

767 Negative No. 4 Film No. to E (original cottage)



STATUS

Reg. of State Her. Items Reg. Interim L

Nominated [

National Estate

Req. Proposed L

National Trust

CL RL File X


Other

RECOMMENDATION

(A) State 🔀 (B) Local 🔲

PREPARED BY

HERITAGE INVESTIGATIONS



PROJECT
HERITAGE SURVEY REGION 5


Item Ref. No. 14(a)

L.G.A.

Paringa


(Original Cottage)

Film No. 767
Negative No. 2
Direction of view to NE



(Original Cottage)

Film No. 767
Negative No. 3
Direction of view to E



(1913 House)

Film No. 767
Negative No. 1
Direction of view to NE

エハししょしょ HERITAGE SURVEY HERITAGE SURVEY REGION 5 South Australian IDENTIFICATION SHEET ITEM Item Ref. No. Heritage Act "Bunyip" Passengers' Graves Office Use ITEM NAME: 1978-80 ITEM No. Former or other DOCKET No. LOCATION HERITAGE SIGNIFICANCE Address This site is significant because of its association with the river trade and with one of few instances when lives Town were lost in a river-boat catastrophe. In 1863 the Postcode 21 Bunyip, a river boat belonging to Captain William Randell Section Murtho Hundred caught fire, whilst it was fully laden and with two barges in tow. A woman passenger, Mrs. Frazer and her County Paringa L.G.A. child were burnt to death in the resultant turmoil, and S.H.P. Region 5 two crewmen were drowned. The four were buried at this A.M.G. Ref. 7029 54 48990 623560 site. The incident exemplifies something of the hazards and difficulties associated with the river boat trade. This site is now part of the lore of the upper Murray. SUBJECT Randell, who had rescued several of the survivors and, 4.7 next day, buried the dead reported (from Chowilla), "I grieve to inform you that the steamer Bunyip and two barges, with five hundred bales of wool, all for Adelaide, were completely destroyed by fire, except for the iron hulls of the barges. PERIOD State The accident happened about seven miles (by land) above this station. One passenger and a child perished in the flames, and two, I fear three, of the crew either drowned Study Area or burnt. Mr. E.B. Scott contrived to get into the ship's 1853-1880 boat with three female passengers. One of them, however, TYPE OF ITEM REFERENCES LAND Natural feature Wright, River Murray Charts, p. 2 Historical site Bevan & Vaughan Mannum Yesterday p. 14 Historical Gdn. Mudie, Riverboats, pp 202-203 (quote), 204-207 BUILDING STRUCTURE PHYSICAL CONDITION Bob Polson, 1983 Verbal Archival photographs 816 PHOTOGRAPH Film No. Negative No. STATUS to SE Reg. of State Her. Items Direction of view Reg. Interim L. Nominated \_\_\_ National Estate Reg. Proposed L National Trust CL RL File Other RECOMMENDATION (A) State X (B) Local

PREPARED BY

Date:

HERITAGE INVESTIGATIONS

1983

S/D4/25.11.81

# HERITAGE SURVEY ITEM IDENTIFICATION SHEET

"Bunyip" Passengers' Graves

Former or other

ITEM NAME:

HERITAGE SURVEY REGION 5

Item Ref. No. 16(a)

Office Use ITEM No. DOCKET No.

#### HERITAGE SIGNIFICANCE

broke her leg by tumbling in, and another is dangerously burnt. I have set the poor woman's leg as well as I could, and they are now under cover, but their sufferings are very great.

You will, doubtless, be very surprised that so many lives were lost in so small a river as the Murray and why the boat was not run on shore. I will try to explain. There was a strong hot wind blowing up the river. We were seated at dinner when I heard the cry of fire. Mr. Scott and I rushed on deck instantly, and I saw flames issuing from about the boiler and the cook's galley forward.

Buckets of water were instantly thrown on the fire, but seeing it gaining with fearful rapidity, I ran to the wheel to put the helm aport to bring the vessel's head upstream and run her ashore if possible, hoping that as the wind would be from aft to forward the flames would be kept in the fore part of the vessel, thus giving opportunity for the passengers to escape by the ship's boat.

But before the steamer was half way round-indeed, I had just time to heave round the wheel-the whole roof and wheel were one mass of flames, and I was in great danger of being burnt to death. I ran through the fire and succeeded in getting down to the deck forward, where several men were preparing to jump overboard. I could not get away in any direction, as all was one mass of living fire.

I then jumped overboard, and had a narrow escape of being drowned, as one of the barges passed over me, and I was under water some length of time. When I rose to the surface I saw several men swimming ashore, and Mr. Scott nearly ashore with some of the female passengers.

The effect of the wheel being put down and I being driven from it was that the vessel described a large circle in the river as the engines could not be stopped, and the vessel slowly drifted to the bank, where a few of the men, who were hanging overboard by the chains, got on shore.

To give you some idea of the fearful rapidity of the flames it is sufficient to tell you that not one of the crew or the passengers saved one iota of anything except what they went overboard with. All I have described took place in about five minutes.

Address	
Town	
Postcode	

Section Hundred County

LOCATION

L.G.A. Paringa S.H.P. Region 5 A.M.G. Ref.

SUBJECT

PERIOD State

Study Area

TYPE OF ITEM

LAND Natural feature Historical site Historical Gdn.

BUILDING STRUCTURE

PHYSICAL CONDITION

_	_	_	_		
~	m	71	m	۲ĩ	S
`	1	н		u	

Reg. of State Her. Items
Reg. Interim L. Nominated

National Estate

Reg. Proposed L

National Trust

CL RL File

RECOMMENDATION

(A) State (B) Local

PREPARED BY

HERITAGE INVESTIGATIONS

Date:

IIS/D4/25.11.81

HERITAGE SURVEY South Australian IDENTIFICATION ITEM Heritage Act Former Border Cliffs Customs ITEM NAME: 1978-80 House Former or other HERITAGE SIGNIFICANCE The building was built in 1876, though was extended in South Australia from the eastern colonies. between the advocates of free-trade or protection.

PRUJECT HERITAGE SURVEY REGION 5 Item Ref. No.

1912 and 1950. It was built as a customs house for the collection of customs dues on products being imported into

Border Cliffs is of particular significance because of its identification with the colonial river trade. It is also significant because it is one of a select group of items which exemplifies the independent nature of South Australia prior to federation. In addition it is associated with one of Australia's historic intercolonial contraversies, that

The building was made from locally available stone, and remains in good condition, in a picturesque river-side location.

LOCATION Address

Office Use

DOCKET No.

ITEM No.

Border Cliffs Town Postcode

95 Section Murtho Hundred

County Paringa L.G.A.

S.H.P. Region 5 7030-11 A.M.G. Ref. 54 49590 624040

SUBJECT

3.2

PERIOD State

Study Area 1853-1880

REFERENCES

National Trust, 1903

TYPE OF ITEM LAND Natural feature Historical site Historical Gdn.

BUILDING STRUCTURE

PHYSICAL CONDITION

Arch Grosvenor, 1983 Verbal

Archival photographs

766 Negative No. PHOTOGRAPH Film No. Direction of view

STAT	US
Dog	_

Reg. of State Her. Items Reg. Interim L.

Nominated \_ National Estate

Reg. Proposed L.

National Trust


CL RL X File Other

RECOMMENDATION

(A) State 🔀 (B) Local 🔲

PREPARED BY

HERITAGE INVESTIGATIONS




HERITAGE SURVEY REGION 5
Item Ref. No. 19(a)

L.G.A.

Paringa

Film No. 766
Negative No. 13
Direction of view to S



Film No. 766 Negative No. 14 Direction of view to N

Film No. Negative No. Direction of view