
District Council of LACEPEDE

HERITAGE SURVEY OF THE SOUTH EAST



DANVERS ARCHITECTS

HERITAGE SURVEY OF THE SOUTH EAST

(REGION 6 - SOUTH AUSTRALIA)

PART TWO

3. D.C. LACEPEDE

ITEM IDENTIFICATION SHEET

Prepared for the Heritage Conservation Branch of the Department of Environment and Planning by Danvers Architects, Adelaide 1984.

ITEM NO.	ITEM	SOURCE	SUBJECT	PERIOD	CURRENT STATUS	RECOMMEND- ATION
1	Post Office Building	#	4.08	1860-1880	SHR, NE,NT	٨
2	Cottage	#	2.07			В
3	Cape Jaffa Lighthouse	#	4.07	1860-1880	SHR, NE,NT	A
4	Cemetery Wall	*	1.04	1860-1880		В
5	House	#	3.05	1860-1880	NE, NT	В
6	Tony Gabriel's Store	*	4.06			В
7	House	#	4.07	1880-1890		В
8	Public Accountant's Office	*	4.06			В
9	Goodwin Villa	#	2.02		NT	В
10	Cooke's Cottage	#	2.01		NT	A
11	Shearing Shed, "Ashmore"	*	4.01		NT	В
12	Ruins of Homestead & Stables, "Kercoonda"	#	4.01		NT	В
13	Court House	#	3.05	1860-1880	NT	Α
14	Homestead, "Cantara"	*	4.01	1880-1890	SHR,NT	٨
15	Homestead, "Murrabinna"	#	4.01		NT	В
16	Ruins of Shearing Shed, "Murrabinna"	*	4.01			В
17	School	**	2.06	1880-1890		В

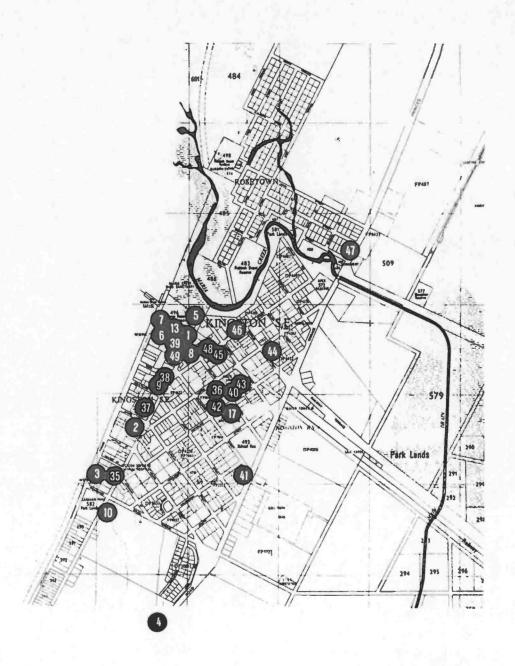
ITEM NO.	ITEM	SOURCE	SUBJECT	PERIOD	CURRENT STATUS	RECOMMEND ATION
18	Homestead, "Woolmit"	#	4.01	1836-1850	NT	A*
19	Outbuilding, "Woolmit"	#	4.01	1836-1850	NT	A*
20	Outbuilding, "Woolmit"	#	4.01		NT	A*
21	Shearing Shed, "Woolmit"	#	4.01			A*
22	Adel-Melb Tele- graph Pole Remains	#	4.08	1860-1880		A
23	Shearers' Otrs. "Tilley's Swamp"	#	4.01	1860-1880		В
24	Shed, "Tilley's Swamp"	*	4.01			В
25	Cottage, "Tilley's Swamp"	#	4.01			В
26	Shearing Shed, "Tilley's Swamp"	*	4.01			В
27	Homestead, "Taratap"	#	4.01			В
28	Homestead, "Blackford"	#	4.01			В
29	Homestead, "Mount Scott"	#	4.01			В
30	Reedy Creek Hall	#	2.04	1900-1915	NT	В
31	House, "White Hut"	*	4.07			В
32	Derelict Cottage, "White Hut"	#	4.07			В

^{*} Nos. 18-21 to be considered for registration collectively.

ITEM NO.	ITEM	SOURCE	SUBJECT	PERIOD	CURRENT	
33	Homestead, "Keilira"	#	4.01	1900-1915		В
34	Outbuilding, "Keilira"	#	4.01		NT	В
35	Cottage	#	2.07			A
36	Holy Trinity Church of England	#	2.05	1880-1890		В
37	Old School Room	*	2.06			В
38	Row of Three Attached Cottages	*	2.07			В
39	Royal Mail Hotel	#	4.06	1860-1880		В
40	Uniting Church	*	2.05			В
41	Weatherboard Cottag	e #	2.07			В
42	R.A.O.B. Hall	*	2.04			В
43	Old District Hall	#	3.03	1860-1880		В
44	Crown Inn	#	4.06	1860-1880		В
45	Old District Council Building	#	3.03	1880-1890		В
46	Corrugated Iron Workman's Cottage	#	2.07			В
47	Two Cottages	#	2.07			В
48	House	#	4.07	1880-1890		В
49	House	#	4.06			В
50	Homestead, "Wongolina"	#	4.01			В
51	Outbuilding "Wongolina"	#	4.01			В

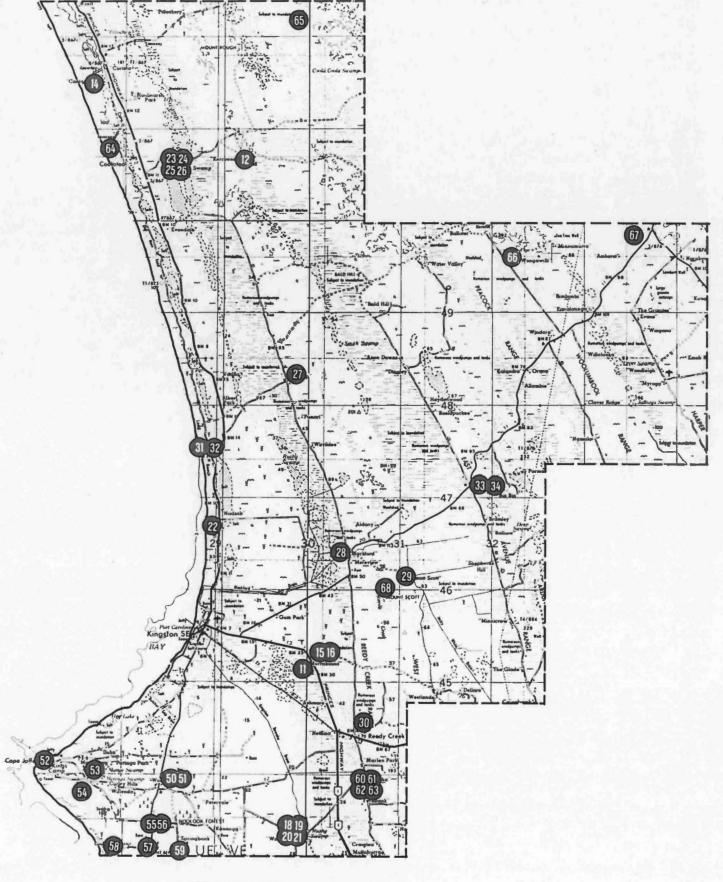
ITEM NO.	ITEM S	OURCE	SUBJECT	PERIOD	CURRENT STATUS	RECOMMEND- ATION
52	'Rothall's' House	#	4.01			В
53	'Gibb's' House	#	2.07			В
54	Cape Jaffa School	#	2.06			В
55	Noolook Bark Mill	#	4.03	1890-1900		В
56	Noolook Bark Mill Office and Millkeeper's House	#	4.03	1890-1900		В
57	'Scott's' House	#	2.07	1890-1900		В
58	Homestead, "Cadara"	*	4.01	1890-1900		В
59	Clarke's Place	#	2.07			В
60	Homestead/Stone Wall: "Bowaka"	s #	4.01	1850-1860	SHR, NE,NT	Α*
61	Garage, "Bowaka"	#	4.01		SHR, NE,NT	A*
62	Outbuilding, "Bowaka"	#	4.01		SHR, NE,NT	A*
63	Shearing Shed, "Bowaka"	#	4.01		SHR, NE, NT	A*
64	Pt. of Coorong National Park	#	1.05		NE	Α
65	Pt. of Gum Lagoon Conservation Park	#	1.05		NE	A
66	Jip Jip Conservation Park	#	1.05		NE	A
67	Desert Camp Conservation Park	#	1.05		NE	A
68	Mount Scott Conservation Park	#	1.05		NE	A

^{*} Nos. 60-63 to be considered collectively.



KINGSTON

LOCATION OF HERITAGE ITEMS AND AREAS
DEPARTMENT OF ENVIRONMENT AND PLANNING
HERITAGE CONSERVATION BRANCH
REGION 6 HERITAGE SURVEY
Danvers Architects 1983



LACEPEDE LGA

LOCATION OF HERITAGE ITEMS AND AREAS DEPARTMENT OF ENVIRONMENT AND PLANNING HERITAGE CONSERVATION BRANCH REGION 6 HERITAGE SURVEY

Danvers Architects 1983

Scale 0 5 10 15 20

Item No. : LAC:001

ITEM NAME: Post Office Building

Former or other names:

LOCATION:

Address: Cnr. of Hanson & Cooke Description: Post Office

Sts., Kingston S.E.

Allotment:

Section :

Hundred : Lacepede County : MacDonnell L. G. A. : Lacepede

S. H. P. Region: 6

A.M.G., Ref. Z: 54 N: 5923305

E: 397500

TYPE OF ITEM:

Subject: 4.08

Period: 1860-1880

Date: 1869-70 Condition: Well Kept Architect: Col. Arch. - Robert G. Thomas

Builder: Edwin Johns and Francis Hodson

STATUS State Heritage List: Registered

National Estate : Listed National Trust : Classified

HERITAGE SIGNIFICANCE

RECOMMENDATION: State

Description:

Coursed tuck-pointed stonework with dressed surrounds, plinth and quoins Substantial dressed stone parapets. Hanson Street's main parapet has a segmentyal pediment, corbels and stone finials. Windows of this elevation are arched with moulded sills, keystones and there is a moulded string course. Doors and windows on the left hand end of this elevation have shelf pediments. The Cooke Street elevation is partly dressed stone with windows set under dressed surrounds and have shelf pediments. The door of this elevation has a multi-paned semi-circular fanlight. Behind the Post Office is a more simple residence with random coursed stonework and dressed quoins. This section has a corrugated galvanized iron hipped roof and hipped front verandah. The verandah has timber lattice work and the residence has a dressed stone chimney. Double hung sash windows.

Second Post Office in Kingston. Local builders; stone probably quarried at Mount Benson. Built, like the Court House, in preparation for the influx of business from new Hundreds. Part of the centre of business sector in government town (Port Caroline).

Report Text:

REFERENCES: M. Dunn, "A Man's Reach" p. 71 Kingston Branch of the National Trust

Verbal:

PHOTOGRAPHS: Slide No Film No Negative No: 27

Archival No: B3387 (n.d.) B120260 (1907-11)

DANVERS ARCHITECTS Date: 1983



Item No. : LAC:002 ITEM NAME: Cottage Former or other names:

LOCATION:

Address: 49 Cooke Street,

Kingston S.E.

Allotment:

Section :

Hundred : Lacepede County : MacDonnell

L.G.A. : Lacepede

S.H.P. Region: 6

A.M.G., Ref. Z: 54 N: 5922790

E: 397220

TYPE OF ITEM:

Description: Cottage

Subject: 2.07

Period:

Date: Condition: Fair

Architect: Builder:

STATUS State Heritage List:

National Estate
National Trust

HERITAGE SIGNIFICANCE

RECOMMENDATION: Local

Description:

Symmetrical fronted cottage with white painted random rubble stonework. Corrugated galvanized iron hipped roof and bull nose verandah. Lean-to carport adjacent to side wall. Unusual triple divided windows on front elevation.

Report Text:

REFERENCES:

Verbal:

PHOTOGRAPHS:

Slide No : 8/16 Film No : 11 Negative No: 20



REGION 6 : SOUTH EAST

Item No. : LAC:003

ITEM NAME: Cape Jaffa Lighthouse

Former or other names:

LOCATION:

Address: Marine Parade,

Kingston S.E.

Allotment:

Section :

Hundred : Lacepede
County : MacDonnell
L.G.A. : Lacepede

S. H. P. Region: 6

A.M.G., Ref. Z: 54 N: 5921550

E: 396500

TYPE OF ITEM:

Description: Lighthouse

Subject: 4.07

Period: 1860-1880

Date: 1872 Condition: Well Kept

Architect: G. Wells, Westminster, England

Builder: W.F. King

STATUS State Heritage List: Registered

National Estate : Listed
National Trust : Classified

HERITAGE SIGNIFICANCE

RECOMMENDATION: State

Description:

Steel frame with corrugated galvanized iron walled eight roomed house built within the structure, 6.00 metres above the ground. The lighthouse is 33.00 metres high and the structure consists of a large proportion of wrought iron.

Designed in 1867, for the Margaret Brock Reef, after agitation by insurance officers, ship owners and ship masters. Port Caroline had been proclaimed as a port in 1865. Based on a screw pile design with 13 foundation piles (200 mm. dia.), to which the screws were attached, drilled 2.70 metres into the reef. It took thirteen months to drill the piles and it took about three years to complete the lighthouse, which was officially opened in January, 1872. In 1969 it was decided to partly dismantle the lighthouse and after negotiations by the Kingston Branch of the National Trust, the lighthouse was re-erected on its present site in 1975 and was handed over to the National Trust in January, 1976. The base structure and platform remain on the reef.

Report Text:

REFERENCES: V. McLaren, "The Cape Jaffa Lighthouse Story"

Verbal:

PHOTOGRAPHS:

Slide No : 8/14 Film No : 11 Negative No: 18

Archival No: B2016 (c. 1910)

B10946 (1902) B11099 (1902)

DANVERS ARCHITECTS Date: 1983



Item No. : LAC:004

ITEM NAME: Cemetery Wall Former or other names:

LOCATION: TYPE OF ITEM:

Address: Kingston S.E.-Robe Rd. Description: Wall

Subject: 1.04 Kingston S.E.

Allotment:

L. G. A.

Period: 1860-1880 Section Date: 1870-80's Condition: Fair

Hundred : Lacepede County : MacDonnell

Builder: : Lacepede

S. H. P. Region: 6

National Estate National Trust

Architect:

A.M.G., Ref. Z: 54 N: 5921600 E: 397300

HERITAGE SIGNIFICANCE

RECOMMENDATION: Local

STATUS State Heritage List: Nominated

Description:

Random coursed stone wall with large flat stone capping and simple iron gates. Some sections of the wall in need of repair.

Land purchased from James and Archibald Cooke in 1875. At the time of the first burial (19 July, 1877) a wall existed. Gates purchased 13 Novembe November, 1876. Major expenses of 1880 and 1884 may have been extensions to wall.

Report Text:

REFERENCES: Lacepede District Council-"Kingston Cemetery Wall" 30/9/1982

Verbal:

PHOTOGRAPHS:

Slide No : 9/24 : 11 Film No Negative No: 36



REGION 6 : SOUTH EAST

Item No. : LAC:005 ITEM NAME: House

Former or other names: Police Station

LOCATION:

Address: Cooke Street, Kingston S.E.

Allotment:

Section :

Hundred : Lacepede
County : MacDonnell
L.G.A. : Lacepede

S. H. P. Region: 6

A.M.G., Ref. Z: 54 N: 5923400

E: 397450

TYPE OF ITEM:

Description: Police Station

Subject: 3.05

Period: 1860-1880

Date: 1866 Condition: Fair

Architect: Col. Arch. - William Hanson

Builder: W.H. Dallison

STATUS State Heritage List: Rejected

National Estate : Listed
National Trust : Classified

HERITAGE SIGNIFICANCE

RECOMMENDATION: Local

Description:

Yellow painted random rubble stonework with arched windows and doors Small plinth. Corrugated galvanized iron hipped roof with dressed chimneys. Double hung sash windows (multi-paned). Central section symmetrical with small side windows to door with semicircular fanlight High wall encloses rear courtyard.

Erected by a local builder to a government contract. Followed on proclamation of Port Caroline in 1865. With Court House and Post Office became the nucleus of the government town. Additions and repairs 1871 and 1876.

Report Text:

REFERENCES: M. Dunn, "A Man's Reach" p. 71

National Trust of South Australia Notes - File No. 449

Verbal:

PHOTOGRAPHS:

Slide No : 9/21 Film No : 11 Negative No: 25,26



Item No. : LAC:006

ITEM NAME: Tony Gabriel's Store Former or other names: Wool Store

LOCATION:

TYPE OF ITEM:

Address: Hanson Street,

Description: Warehouse

Kingston S.E.

Subject: 4.06

Allotment: Section : Period:

Date

Hundred : Lacepede County : MacDonnell Architect: Builder:

L.G.A. : Lacepede S.H.P. Region: 6

on: 6

STATUS State Heritage List:

A.M.G., Ref. Z: 54 N: 5923335

National Estate National Trust

Condition: Fair

E: 397360

HERITAGE SIGNIFICANCE

RECOMMENDATION: Local

Description:

Random rubble stonework with cream painted facade. Aged corrugated galvanized iron M-shaped roof. Large arched opening on front elevation, which used to be used for railway trucks for transport of produce to and from the jetty.

Only survivor of three or four such wool stores. Railway lines crossed street to each. Was Dalgety & Co.'s wool store.

Report Text:

REFERENCES: Kingston Branch of the National Trust, including A.W. Backler's Reminiscences

Verbal:

PHOTOGRAPHS: Slide No : Film No : 11 Negative No: 30



Item No. : LAC:007 ITEM NAME: House

Former or other names: Harbour Master's Residence

LOCATION:

Address: Hanson Street, Kingston S.E.

Allotment:

Section :

Hundred : Lacepede County : MacDonnell L.G.A. : Lacepede

S. H. P. Region: 6

A.M.G., Ref. Z: 54 N: 5923390

E: 397330

TYPE OF ITEM:

Description: House

Subject: 4.07

Period: 1880-1890

Date: c. 1888 Condition: Well Kept Architect: P.B.D. - C.E. Owen Smyth

Builder:

STATUS State Heritage List:

National Estate

National Trust

HERITAGE SIGNIFICANCE

RECOMMENDATION: Local

Description:

Cream painted random coursed stonework with white painted quoins. Corrugated galvanized iron hipped roof and raked verandah. Verandah has a corrugated galvanized iron painted balustrade. Double hung sash windows. Dressed stone chimneys.

Report Text:

REFERENCES:

Verbal:

PHOTOGRAPHS: Slide No : Film No : 11 Negative No: 31

REGION 6 : SOUTH EAST

Item No. : LAC:008

ITEM NAME: Public Accountant's Office Former or other names: A.N.Z. Bank

LOCATION:

TYPE OF ITEM:

Address: Holland Street, Kingston S.E. Description: Bank Subject: 4.06

Allotment:

Section

Period: Date:

Condition: Fair

Hundred : Lacepede
County : MacDonnell
L.G.A. : Lacepede

Architect: Builder:

S.H.P. Region: 6

A.M.G., Ref. Z: 54 N: 5923250

STATUS State Heritage List:
National Estate:

A.M.G., Ref. Z: 54 N: 5923250 E: 397500

National Trust : Recorded

HERITAGE SIGNIFICANCE

RECOMMENDATION: Local

Description:

Random coursed stonework with rendered surrounds, plinth and quoins. Corrugated galvanized iron hipped roof. Small porch to Holland Street elevation has symmetrical front with simple parapet. Dressed stone chimneys. Double hung sash windows. Raked verandah to Cooke Street elevation.

Was Union Bank, then A.N.Z., till later merged with E.S. & A.

Report Text:

REFERENCES: Kingston Branch of the National Trust

Verbal:

PHOTOGRAPHS: Slide No : Film No : 11 Negative No: 32



Item No. : LAC:009

ITEM NAME: Goodwin Villa

Former or other names: Flint's Cottage

LOCATION:

TYPE OF ITEM:

Address: 21 Cooke Street,

Description: Cottage

Kingston S.E.

Subject: 2.02

Allotment:

Dates

Condition: Fair

Section : Hundred : Lacepede

Architect:

Period:

County : MacDonnell

Builder: J. J. Jarman

L.G.A. : Lacepede

S.H.P. Region: 6

STATUS State Heritage List:
National Estate

A.M.G., Ref. Z: 54 N: 5923030

National Trust : Re

E: 397350

: Recorded

HERITAGE SIGNIFICANCE

RECOMMENDATION: Local

Description:

Weatherboard cottage with corrugated galvanized iron hipped roof and slightly concave verandah. Rendered brick chimneys. Double hung sash windows with bay windows on front elevation under verandah. Weatherboard central porch under verandah with gable end and bi-partite window.

Built, like the Timber Store adjoining, by John Jones Jarman, noted local merchant and contractor. Named after his wife, who was Miss Annie Goodwin.

Report Text:

REFERENCES: Kingston Branch of the National Trust
J. Banks, "Kingston Flashbacks" Part I p. 13

Verbal: Sheila England

PHOTOGRAPHS:

Slide No : 8/19 Film No : 11 Negative No: 23



REGION 6 : SOUTH EAST

Item No. : LAC:010

ITEM NAME: Cooke's Cottage

Former or other names: 'Otter House'

LOCATION:

TYPE OF ITEM:

Address: opp. Caravan Park,

Description: Cottage

via Kingston S.E.

Subject: 2.01

Allotment: Section

Period:

Hundred : Lacepede

Date: Condition: Well Kept

County : MacDonnell L.G.A. : Lacepede

Architect: Builder:

S. H. P. Region: 6

STATUS State Heritage List:

A.M.G., Ref. Z: 54 N: 5922335

National Estate

E: 397040

National Trust : Filed

HERITAGE SIGNIFICANCE

RECOMMENDATION: State

Description:

Random rubble stonework with weatherboard additions. Red aluminium tiles recently replaced slates on roof.

Built for James Cooke, a founder of Kingston. Named 'Otter House' after Otter Ferry in Scotland. James Cooke died here in 1892. The 'authorities' give four dates for this building, from the 1840's to after 1878.

Report Text:

REFERENCES: R. Cockburn, "Pastoral Pioneers" Vol. I p. 149 E. Smith, "History of Kingston" p. 7

Verbal: Sheila England Mrs. V. Murdoch

PHOTOGRAPHS:

Slide No : 9/30 : 14 Film No Negative No: 6



REGION 6 : SOUTH EAST

Item No. : LAC:011

ITEM NAME: Shearing Shed, "Ashmore"

Former or other names:

LOCATION:

Address: Reedy Creek,

via Kingston S.E.

Allotment:

Section :

Hundred : Bowaka County : Robe

L.G.A. : Lacepede

S. H. P. Region: 6

A.M.G., Ref. Z: 54 N: 5919650

E: 408600

TYPE OF ITEM:

Description: Shearing Shed

Subject: 4.01

Period:

Date:

Architect:

Builder:

STATUS State Heritage List:

National Estate

National Trust : Recorded

Condition: Fair

HERITAGE SIGNIFICANCE

RECOMMENDATION: Local

Description:

Random rubble stonework with arched door on east elevation, adjacent the woolroom. Corrugated galvanized iron gable ended roof with western section pitched almost to ground level, enclkosing undercover sheep pens. Circular ventilators at the apex of the roof.

Station established by Andrew Hutchison, son of William, in late 1880's when legislation was such that local pastoralists could build up family estates by putting forward their sons as selectors. Ruin of Hutchison and Dunn in 1893 meant sale to J.F. and T.S. Ryder, who were building their own empire.

Report Text:

REFERENCES: M. Dunn, "A Man's Reach" pp. 117, 118

Verbal:

PHOTOGRAPHS:

Slide No : 10/50 Film No : 14 Negative No: 27



Item No. : LAC:012

ITEM NAME: Ruins of Homestead and Stables, "Kercoonda"

Former or other names:

LOCATION:

TYPE OF ITEM: Description: Homestead

Address: off Kingston S.E. to

Meningie Road

Allotment:

Section

Hundred : Wells County : Cardwell

L.G.A. : Lacepede

S. H. P. Region: 6

A.M.G., Ref. Z: 54 N: 5969950

E: 401800

STATUS State Heritage List:

Builder: Charles Dover

National Estate National Trust : Filed

Condition: Ruins

RECOMMENDATION: Local

Subject: 4.01

Period:

Architect:

Date:

HERITAGE SIGNIFICANCE

Description:

Random rubble limestone with timber lintels above remaining openings. Part of the homestead still has a corrugated galvanized iron hipped roof.

Report Text:

REFERENCES: E. Smith, "History of Kingston" p. 7

Verbal:

PHOTOGRAPHS:

Slide No : 9/43, 10/44

Film No : 14 Negative No: 20, 21

Item No. : LAC:013 ITEM NAME: Court House Former or other names:

LOCATION:

Address: 2 Hanson Street,

Kingston S.E.

Allotment:

Section :

Hundred : Lacepede
County : MacDonnell
L.G.A. : Lacepede

S. H. P. Region: 6

A.M.G., Ref. Z: 54 N: 5923350

E: 397430

TYPE OF ITEM:

Description: Court House

Subject: 3.05

Period: 1860-1880

Date: 1869-70 Condition: Well Kept Architect: Col. Arch. - Robert G. Thomas Builder: Edwin Johns and Francis Hodson

STATUS State Heritage List:

National Estate

National Trust : Filed

HERITAGE SIGNIFICANCE

RECOMMENDATION: State

Description:

Painted random coursed stonework with dressed quoins. Corrugated galvanized iron gable ended roof. Small porch on front elevation with side door and pointed arched window. Pointed arched windows. along side elevations. Timber eaves brackets under eaves.

Built in government town by local builders on government contract, in expectation of increased need after proclamation of new Hundreds. Local Court established by Act of 1870. Cases hitherto conducted in Circuit Court in hotels, or at District Court at Robe. Court House saw many cases of illegal depasturing of stock, and defaulting on debt; also stock theft, and drunkenness by sailors.

Report Text:

REFERENCES: M. Dunn, "A Man's Reach" pp. 71, 85, 86

Verbal:

PHOTOGRAPHS:
Slide No :
Film No : 11
Negative No: 28



Item No. : LAC:014

ITEM NAME: Homestead, "Cantara"

Former or other names:

LOCATION:

Address: Coorong National Park, Description: Homestead

Kingston-Meningie Rd.

Allotment:

Section

Hundred : Neville County : MacDonnell

L. G. A. : Lacepede

S. H. P. Region: 6

A.M.G., Ref. Z: 54 N: 5977600

E: 386750

TYPE OF ITEM:

Subject: 4.01

Period: 1880-1890

Date: c. 1883 Condition: Fair

Architect: Builder:

STATUS State Heritage List: Registered

National Estate

National Trust : Filed

HERITAGE SIGNIFICANCE

RECOMMENDATION: State

Description:

Painted random rubble (slightly coursed) stonework. Corrugated galvanized iron hipped roof with concave verandahs. Symmetrical facade with two side wings at the building's rear. Double hung sash windows and two bay windows on the front elevation, either side of the front door. Front door has sidelights and a semicircular fanlight. Verandah has elegant turned verandah posts.

Station founded by Peter MacDonald in 1859. Transferred to John Gall and partner in 1863. Soon sold to Bainton. Gall bought it back as part of holdings including "Tilley's Swamp" and "Marcollat". In hard times he got the mail contract Meningie to Kingston, so from 1882 or 1883 found it convenient to live at "Cantara". He played a large part in civic affairs e.g. was a Chairman of Lacepede District Council.

Report Text:

REFERENCES: R. Cockburn, "Pastoral Pioneers" Vol. II p. 177

Verbal:

PHOTOGRAPHS:

Slide No : 9/38 Film No : 14 Negative No: 15



Item No. : LAC:015

ITEM NAME: Homestead, "Murrabinna"

Former or other names:

LOCATION:

Address: Kingston S.E.-Reedy

Creek, Kingston S.E.

Allotment:

Section

Hundred : Murrabinna County : MacDonnell L.G.A. : Lacepede

S. H. P. Region: 6

A.M.G., Ref. Z: 54 N: 5920100

E: 408950

TYPE OF ITEM:

Description: Homestead

Subject: 4.01

Period:

Date:

Condition: Well Kept

Architect: Builder:

STATUS State Heritage List:

National Estate

National Trust : Filed

HERITAGE SIGNIFICANCE

RECOMMENDATION: Local

Description:

White painted random rubble stonework with quoins. Steeply pitched corrugated galvanized iron hipped roof extending into verandahs on the east and west elevations. Servants' quarters building behind the the main house. White painted stone walls around the front and rear gardens. Double hung sash windows.

Station founded by George Kendle and Thomas Wood in the 1840's. Then taken up by Donald Gollan. House described by Goyder in 1865 or 1866 as four rooms, stone, separate kitchen and huts. Had a slate roof (c. 1875) when sold to Hutchison and Dunn. On their ruin in 1893, station sold to Thomas H. Fraser, who was building holdings 40 miles across. Used for experiments in soil treatment and pasture improvement in 1890's.

Report Text:


REFERENCES: R. Cockburn, "Pastoral Pioneers" Vol. II p. 171

M. Dunn, "A Man's Reach" pp. 29, 108, 118, 131 J. Banks, "Kingston Flashbacks" Part I p. 9

Verbal:

PHOTOGRAPHS:

Slide No : 10/51 Film No : 14 Negative No: 28



REGION 6 : SOUTH EAST

Item No. : LAC:016

ITEM NAME: Ruins of Shearing Shed, "Murrabinna"

Former or other names:

LOCATION: TYPE OF ITEM:

Description: Shearing Shed Address: Kingston S.E. - Reedy

Creek Rd, Kingston S. E. Subject: 4.01

Allotment: Period:

Section Date: Condition: Ruins

Hundred : Murrabinna Architect: County : MacDonnell Builder:

L. G. A. : Lacepede

S. H. P. Region: 6 STATUS State Heritage List:

A.M.G., Ref. Z: 54 N: 5920200 National Estate

National Trust E: 409150

HERITAGE SIGNIFICANCE

RECOMMENDATION: Local

Description:

Random rubble stonework with timber lintels over remaining openings. 'T' shaped shearingh shed, possibly did have a loft. Roof no longer in existence.

Refer to : LAC:015:401.

Report Text:

REFERENCES: R. Cockburn, "Pastoral Pioneers" Vol. II p. 171

M. Dunn, "A Man's Reach" pp. 29, 108, 118, 131 J. Banks, "Kingston Flashbacks" Part I p. 9

Verbal:

PHOTOGRAPHS: Slide No Film No : 14 Negative No: 29



Item No. : LAC:017 ITEM NAME: School

Former or other names:

LOCATION:

Address: MacFarlane Street,

Kingston S.E.

Allotment:

Section :

Hundred : Lacepede
County : MacDonnell
L.G.A. : Lacepede

S.H.P. Region: 6

A.M.G., Ref. Z: 54 N: 5922930

E: 397735

TYPE OF ITEM:

Description: School

Subject: 2.06

Period: 1880-1890

Date: 1879 Condition: Well Kept Architect: Col. Arch. - Edward J. Woods

Builder:

STATUS State Heritage List:

National Estate : National Trust :

HERITAGE SIGNIFICANCE

RECOMMENDATION: Local

Description:

Cream painted random rubble stonework with quoins and plinth. High pitched corrugated galvanized iron gable ended roof (red painted). Windows on the north and west elevations have double hung sash upper sections and hopper lower sections.

Compulsory schooling dated from 1875, and in 1878 new Hundreds were proclaimed in the Kingston district. This school began as two rooms and a cloakroom.

Report Text:

REFERENCES: M. Dunn, "A Man's Reach" p. 83
National Trust of South Australia Notes - File No. 913

Verbal:

PHOTOGRAPHS:
Slide No :
Film No : 11
Negative No: 34



REGION 6 : SOUTH EAST

South Australian Heritage Act 1978-80:

Item No. : LAC:018

ITEM NAME: Homestead, "Woolmit"

Former or other names:

LOCATION:

Address: Reedy Creek,

via Kingston S.E.

Allotment:

Section :

Hundred : Bowaka County : Robe

L.G.A. : Lacepede

S.H.P. Region: 6

A.M.G., Ref. Z: 54 N: 5902650

E: 407400

TYPE OF ITEM:

Description: Homestead

Subject: 4.01

Period: 1836-1850

Date: 1840's Condition: Dilapidated

Architect: Builder:

STATUS State Heritage List:

National Estate

National Trust : Recorded

HERITAGE SIGNIFICANCE

RECOMMENDATION: State

Description:

Random rubble stonework with corrugated galvanized iron gable ended roof, extending into raked verandahs on two sides of the house. Stone chimney constructed within the wall structure. Caeement windows.

Station founded in 1846 by the widow Margaret Hutchison, who had trekked from Victoria with her young family. Named after family home in Scotland. Co-founder may have been Andrew Dunn, whom she married about that time. Her son William Hutchison, in partnership with Dunn, built up 'one of the biggest combinations ever connected with the pastoral interests of the south-east.' (R. Cockburn). Four of her daughters married South East pastoralists.

'Although the occupation licences carried the right to build on Crown lands, only Margaret Hutchison built a permanent house in the beginning. She had a large family to shelter.' (M. Dunn).

Mrs. Hutchison lived at "Woolmit" till her death in 1878. Hutchison and Dunn were ruined by the depression in 1893.

Report Text:

REFERENCES: R. Cockburn, "Pastoral Pioneers" Vol. II pp. 86, 87, 241

M. Dunn, "A Man's Reach" pp. 16, 21, 22, 118

J. Banks, "Kingston Flashbacks" Part I pp. 4, 5

Verbal:

PHOTOGRAPHS:

Slide No : 13/105, 117, 110

Film No : 12 Negative No: 23,26



REGION 6 : SOUTH EAST

Item No. : LAC:019

ITEM NAME: Outbuilding, "Woolmit"

Former or other names:

LOCATION:

Address: Reedy Creek,

via Kingston S.E.

Allotment:

Section :

Hundred : Bowaka

County : Robe : Lacepede L. G. A.

S. H. P. Region: 6

A.M.G., Ref. Z: 54 N: 5902650

E: 407400

TYPE OF ITEM:

Description: Outbuilding

Subject: 4.01

Period: 183601850

Date: 1840's Condition: Dilapidated

Architect: Builder:

STATUS State Heritage List:

National Estate

National Trust : Recorded

HERITAGE SIGNIFICANCE

RECOMMENDATION: State

Description:

Random rubble stonework with slate roof. Stone chimney with metal flue. Casement windows.

Refer to : LAC:018:401.

Report Text:

REFERENCES: R. Cockburn, "Pastoral Pionners" Vol. II pp. 86, 87, 241
M. Dunn, "A Man's Reach" pp. 16, 21, 22, 118
J. Banks, "Kingston Flashbacks" Part I pp. 4, 5

Verbal:

PHOTOGRAPHS:

Slide No : 13/108

Film No : 12

Negative No: 24



REGION 6 : SOUTH EAST

South Australian Heritage Act 1978-80:

Item No. : LAC:020

ITEM NAME: Outbuilding, "Woolmit" Former or other names: Stables

LOCATION:

TYPE OF ITEM:

Address: Reedy Creek,

Description: Outbuilding

via Kingston S.E.

Subject: 4.01

Allotment: Section :

Period: Date:

Condition: Dilapidated

Hundred : Bowaka County : Robe

Architect: Builder:

L.G.A. : Lacepede

STATUS State Heritage List:

S. H. P. Region: 6

National Estate

A.M.G., Ref. Z: 54 N: 5902650

National Trust : Recorded

E: 407400

HERITAGE SIGNIFICANCE

RECOMMENDATION: State

Description:

Random rubble sandstone with room on southern end with high ceiling and casement window. Corrugated galvanized iron gable ended roof. Possibly the former stables, now in ruins.

Refer to : LAC:018:401.

Report Text:

REFERENCES: R. Cockburn, "Pastoral Pioneers" Vol. II pp. 86, 87, 241

M. Dunn, "A Man's Reach" pp. 16, 21, 22, 118 J. Banks, "Kingston Flashbacks" Part I pp. 4, 5

Verbal:

PHOTOGRAPHS:

Slide No : 13/109

Film No : 12 Negative No: 25



REGION 6 : SOUTH EAST

Item No. : LAC:021

ITEM NAME: Shearing Shed, "Woolmit"

Former or other names:

LOCATION:

Address: Reedy Creek,

via Kingston S.E.

Allotment:

Section

Hundred : Bowaka County : Robe

L.G.A. : Lacepede

S. H. P. Region: 6

A.M.G., Ref. Z: 54 N: 5902600

E: 407400

TYPE OF ITEM:

Description: Shearing Shed

Subject: 4.01

Period:

Date:

Condition: Fair

Architect: Builder:

STATUS State Heritage List:

National Estate

National Trust

HERITAGE SIGNIFICANCE

RECOMMENDATION: State

Description:

Random rubble stonework with a corrugated galvanized iron hipped roof Corrugated galvanized iron extension added to south end. Timber columns supporting massive timber roof structure.

Refer to : LAC:018:401.

Report Text:

REFERENCES: R. Cockburn, "Pastoral Pioneers" Vol. II pp. 86, 87, 241 M. Dunn, "A Man's Reach" pp. 16, 21, 22, 118

J. Banks, "Kingston Flashbacks" Part II pp. 4, 5

Verbal:

PHOTOGRAPHS:

Slide No

Film No : 12

Negative No: 22



REGION 6 : SOUTH EAST

Item No. : LAC:022

ITEM NAME: Adel-Melb Telegraph Pole Remains

Former or other names:

LOCATION:

Address: The Coorong, Coorong

National Park

Allotment:

Section :

Hundred : Neville
County : Cardwell
L.G.A. : Lacepede
S.H.P. Region: 6

A.M.G., Ref. Z: 54 N:

TYPE OF ITEM:

Description: Telegraph Line

Subject: 4.08

Period: 1860-1880

Date: 1857-66 Condition: Ruins

Architect: Builder:

STATUS State Heritage List: Nominated

National Estate : National Trust :

HERITAGE SIGNIFICANCE

RECOMMENDATION: State

Description:

Report Text:

REFERENCES:

Verbal:

PHOTOGRAPHS:

Slide No : Film No : Negative No:

Archival No:

Date: 1983

Condition: Well Kept

South Australian Heritage Act 1978-80:

Item No. : LAC:023

ITEM NAME: Shearers' Quarters, "Tilley's Swamp"

Former or other names: Homestead

LOCATION:

Address: off Kingston S.E.-

Meningie Road

Allotment:

Section :

Hundred : Neville
County : MacDonnell
L.G.A. : Lacepede

S.H.P. Region: 6

A.M.G., Ref. Z: 54 N: 5969300

E: 394800

Builder:

TYPE OF ITEM:

Subject: 4.01 Period: 1860-1880

Date: 1866

Architect:

STATUS State Heritage List:

Description: Outbuilding

National Estate

National Trust

HERITAGE SIGNIFICANCE

RECOMMENDATION: Local

Description:

Painted random rubble stonework with corrugated galvanized iron hipped roof extending into raked verandahs on front and side elevations. Brick and stone chimneys. Multi-paned casement windows on front and side elevations.

H.C. Talbot gave James Brown the credit of founding "Tilley's Swamp" for which the lease was issued in 1859. John Gall bought it from James Foot and, after living with his wife in a wattle and daub hut, built a new homestead in 1866. He held the adjacent "Cantara" and "Marcollat" runs 300 square miles in all, concentrating at "Tilley's Swamp" on sheep. From 1883 he lived at "Cantara". Lease still in the hands of Gall family in 1920's.

Report Text:

REFERENCES: R. Cockburn, "Pastoral Pioneers" Vol. II pp. 141, 177
National Trust of South Australia Notes - File No. 1670

Verbal:

PHOTOGRAPHS:

Slide No : 9/41 Film No : 14 Negative No: 18



Item No. : LAC:024

ITEM NAME: Shed, "Tilley's Swamp"

Former or other names:

LOCATION:

TYPE OF ITEM:

Address: off Kingston S.E.-

Description: Outbuilding

Meningie Road

Subject: 4.01 Period:

Allotment: Section :

Date:

Condition: Fair

Hundred : Neville County : MacDonnell

Architect: Builder:

: Lacepede L. G. A. S. H. P. Region: 6

STATUS State Heritage List:

A.M.G., Ref. Z: 54 N: 5969300

National Estate

E: 394800

National Trust

HERITAGE SIGNIFICANCE

RECOMMENDATION: Local

Description:

Walls clad with flattened out oil drums and opened on east elevation. Raked corrugated galvanized iron roof.

Refer to : LAC:023:401.

Report Text:

REFERENCES: R. Cockburn, "Pastoral Pioneers" Vol. II pp. 141, 177 National Trust of South Australia Notes - File No. 1670

Verbal:

PHOTOGRAPHS:

Slide No : 9/40 Film No : 14 Negative No: 17



REGION 6 : SOUTH EAST

Item No. : LAC:025

ITEM NAME: Cottage, "Tilley's Swamp"

Former or other names:

LOCATION:

TYPE OF ITEM:

Period:

Address: off Kingston S.E.-

Description: Cottage

Meningie Road

Subject: 4.01

Allotment:

Section

Date: Condition: Dilapidated Architect:

Hund red : Neville County : MacDonnell L. G. A. : Lacepede

Builder:

S. H. P. Region: 6

STATUS State Heritage List: A.M.G., Ref. Z: 54 N: 5969300 National Estate

E: 394800

National Trust

HERITAGE SIGNIFICANCE

RECOMMENDATION: Local

Description:

Random rubble stonework with corrugated galvanized iron addition to building's rear. Corrugated galvanized iron hipped roof with extension into raked verandah on front elevation. Timber double hung sash window frames still in place, but glass panes missing. Stone chimneys.

Refer to : LAC:023:401.

Report Text:

REFERENCES: R. Cockburn, "Pastoral Pioneers" Vol. II pp. 141, 177 National Trust of South Australia Notes - File No. 1670

Verbal:

PHOTOGRAPHS:

Slide No : 9/39 Film No : 14 Negative No: 16



REGION 6 : SOUTH EAST

Item No. : LAC:026

ITEM NAME: Shearing Shed, "Tilley's Swamp"

Former or other names:

LOCATION:

TYPE OF ITEM:

Address: off Kingston S.E.-

Description: Shearing Shed

Meningie Road

Subject: 4.01

Allotment: Section : Period: Date:

Condition: Fair

Hundred : Neville County : MacDonnell Architect: Builder:

L.G.A. : Lacepede

S.H.P. Region: 6

STATUS State Heritage List:

RECOMMENDATION: Local

National Estate : National Trust :

A.M.G., Ref. Z: 54 N: 5969300 E: 394800

HERITAGE SIGNIFICANCE

Description:

Random rubble stonework with corrugated galvanized iron additions. Steeply pitched high galvanized iron roof with timber roof trusses. Timber lintels over openings. Old double woolpress in shed's wool-room.

Refer to : LAC:023:401.

Report Text:

REFERENCES: R. Cockburn, "Pastoral Pionners" Vol. II pp. 141, 177

National Trust of South Australia Notes - File No. 1670

Verbal:

PHOTOGRAPHS:

Slide No : 9/42 Film No : 14 Negative No: 19



Item No. : LAC:027

ITEM NAME: Homestead, "Taratap"

Former or other names:

LOCATION:

Address: off Kingston S.E.-

Bordertown Road

Allotment:

Section

Hundred : Landseer County : MacDonnell L.G.A. : Lacepede

S. H. P. Region: 6

A.M.G., Ref. Z: 54 N: 5947800

E: 406400

TYPE OF ITEM:

Description: Homestead

Subject: 4.01

Period:

Date: Condition: Well Kept

Architect: Builder:

STATUS State Heritage List:

National Estate

National Trust

HERITAGE SIGNIFICANCE

RECOMMENDATION: Local

Description:

Two cottages, at right angles, joined by another room. Rendered (Marbletex) stonework with corrugated galvanized iron roof with corrugated galvanized iron raked verandah. Large stone chimneys. Casement windows.

Originally part of James Brown's country; alloted to T. Guthrie in 1886. Later owned by Owen Hutchinson Morris and then by the Tapfield family, whose association with the station predates 1886, when Frederick Tapfield was a manager.

Report Text:

REFERENCES: J. Banks, "Kingston Flashbacks" Part I p. 27, Part II p. 26

Verbal:

PHOTOGRAPHS:

Slide No : 10/45 Film No : 14 Negative No: 22



Item No. : LAC:028

ITEM NAME: Homestead, "Blackford"

Former or other names:

LOCATION:

TYPE OF ITEM:

Address: Kingston S.E. -

Description: Homestead

Bordertown Road

A.M.G., Ref. Z: 54 N: 5930850

Subject: 4.01

Allotment:

Period:

Section

Date:

Condition: Well Kept

Hundred : Murrabinna County : MacDonnell

Builder:

Architect:

: Lacepede L. G. A. S. H. P. Region: 6

STATUS State Heritage List: National Estate

E: 412400

National Trust

HERITAGE SIGNIFICANCE

RECOMMENDATION: Local

Description:

Two cottages, at right angles, linked by verandahs. Rendered stonework. Corrugated galvanized iron hipped roof extending into verandahs. The older cottage has large stone chimneys on either end. Double hung sash windows.

H.C. Talbot gave credit for the station's foundation to Andrew Dunn, but it was known as "Baker's Old Station" in 1863, and was held at various later times by James Brown and by Hutchison and Dunn.

Report Text:

REFERENCES: R. Cockburn, "Pastoral Pioneers" Vol. II pp. 86, 87 V. McLaren, "Let the Earth Live" p. 46

Verbal:

PHOTOGRAPHS:

Slide No : 10/46 Film No : 14 Negative No: 23



Item No. : LAC:029

ITEM NAME: Homestead, "Mount Scott"

Former or other names: Homestead, "Mount Scab"

LOCATION:

TYPE OF ITEM:

Address: Kingston S.E. -

Description: Homestead

Bordertown Road

Subject: 4.01 Period:

Allotment:

Section :

Date:

Condition: Dilapidated

Hundred : Minecrow County : MacDonnell Architect: Builder:

L. G. A. : Lacepede

STATUS State Heritage List:

S. H. P. Region: 6 A.M.G., Ref. Z: 54 N: 5928100

National Estate

E: 418500

National Trust

HERITAGE SIGNIFICANCE

RECOMMENDATION: Local

Description:

Two buildings - homestead and kitchen.

Homestead - Random rubble stonework with corrugated galvanized iron gable ended roof and weatherboard lean-to attached to building's rear. Casement windows on front elevation and planked doors. Three types of ceiling construction - timber boards, canvas and fine corrugated iron. Old wallpaper in hallway and sitting room. Stone chimneys within wall structure.

Kitchen - Random rubble stonework with corrugated galvanized iron hipped roof. Large stone chimney. Corrugated galvanized iron lean-to.

Station owned at various times by George Ormerod, William MacIntosh and Duncan McRae, and Frederick Vaughan (till 1877).

Report Text:

REFERENCES: R. Cockburn, "Pastoral Pioneers" Vol. I p. 167, Vol. II p. 2 M. Dunn, "A Man's Reach" p. 109

Verbal:

PHOTOGRAPHS:

: 10/47, 48 Slide No

Film No : 14

Negative No: 24, 25



Item No. : LAC:030

ITEM NAME: Reedy Creek Hall

Former or other names:

LOCATION:

Address: Reedy Creek

Allotment:

Section :

Hundred : Bowaka County : Robe

: Lacepede L. G. A.

S.H.P. Region: 6

A.M.G., Ref. Z: 54 N: 5912550

E: 413350

TYPE OF ITEM:

Description: Meeting Rooms

Subject: 2.04

Period: 1900-1915

Date: c. 1910 Condition: Well Kept

Architect: Builder:

STATUS State Heritage List:

National Estate

National Trust : Recorded

HERITAGE SIGNIFICANCE

RECOMMENDATION: Local

Description:

White painted rendered random rubble stonework with green painted corrugated galvanized iron gable ended roof. Corrugated galvanized iron porch. Double hung sash windows and casement window to porch.

Donated by John Barnett to the National Trust in 1970.

Report Text:

REFERENCES: J. Banks, "Kingston Flashbacks" Part II p. 18

Verbal:

PHOTOGRAPHS:

Slide No : 10/49 Film No : 14

Negative No: 26



Item No. : LAC:031

ITEM NAME: House, "White Hut"

Former or other names:

LOCATION:

Address: Old Kingston S.E.-

Meningie Road

Allotment:

Section :

Hundred : Duffield
County : MacDonnell
L.G.A. : Lacepede

L.G.A. : Laceped S.H.P. Region: 6

A. M. G., Ref. Z: 54 N: 5943500

E: 398050

TYPE OF ITEM:

Description: Cottage

Subject: 4.07

Period:

Date: Condition: Dilapidated

Architect: Builder:

STATUS State Heritage List:

National Estate :

National Trust

HERITAGE SIGNIFICANCE

RECOMMENDATION: Local

Description:

Built in several sections. White painted random rubble stonework, some parts rendered. Corrugated galvanized iron addition at building's rear. Front elevation has post and beam framework with the stonework as infill panels. Red painted corrugated galvanized iron gable ended roof. Large stone chimney on northern side of house and chimney with metal flue on rear section of the building. Small porch on the front elevation. Casement and louvred windows.

Report Text:

REFERENCES:

Verbal:

PHOTOGRAPHS:

Slide No : 9/36 Film No : 14 Negative No: 13



REGION 6 : SOUTH EAST

Condition: Dilapidated

=

Item No. : LAC:032

ITEM NAME: Derelict Cottage, "White Hut"

Former or other names:

LOCATION:

Address: Old Kingston S.E.-

Meningie Road

Allotment:

Section :

Hundred : Duffield County : MacDonnell

L.G.A. : Lacepede

S. H. P. Region: 6

A.M.G., Ref. Z: 54 N: 5943500

E: 398050

TYPE OF ITEM:

Description: Cottage

Subject: 4.07

Period:

Date:

Architect:

Builder:

361.5

STATUS State Heritage List:

National Estate

National Trust

HERITAGE SIGNIFICANCE

RECOMMENDATION: Local

Description:

Painted random coursed stonework with rendered stone side chimney. Corrugated galvanized iron gable ended roof and open lean-to at rear of the cottage. One door on left hand (south) end of front elevation may have been converted from a window. Simple proportions.

Report Text:

REFERENCES:

Verbal:

PHOTOGRAPHS:

Slide No = 9/37 Film No = 14 Negative No = 14

Archival No:



Date: 1983

Item No. : LAC:033

ITEM NAME: Homestead, "Keilira"

Former or other names:

LOCATION:

Address: Kingston S.E. -

Bordertown Road

Allotment:

Section :

Hundred : Minecrow County : MacDonnell

L. G. A. : Lacepede

S. H. P. Region: 6 A.M.G., Ref. Z: 54 N: 5936800

E: 425100

TYPE OF ITEM:

Description: Homestead

Subject: 4.01

Period: 1900-1915

Date: c. 1900 Condition: Well Kept

Architect: Builder:

STATUS State Heritage List:

National Estate

National Trust

HERITAGE SIGNIFICANCE

RECOMMENDATION: Local

Description:

Painted random ruuble stonework with stone lean-to at rear. Corrugated galvanized iron hipped roof and bull nose verandah. Symmetrical front elevation with raised verandah and floor level. Double hung sash windows with stone sills. Stone outbuilding used as garage.

The "Avenue Range" run, also called "Kalyra" or "Keilira", was taken up in 1849 by James Brown, notorious for tales of his murder of Aborigines. The first homestead, with a thatched roof, was extant in 1968. The second, of stone with 10 rooms and a verandah, was built after Brown obtained some security of tenure by purchasing a block from the Government. Brown still held "Keilira", with neighbouring "Blackford", in the late 1880's. The existing house was built by Kelly c. 1900.

Report Text:

REFERENCES: R. Cockburn, "Pastoral Pioneers" Vol. II pp. 140, 141 M. Dunn, "A Man's Reach" pp. 26, 28, 29, 109 National Trust of South Australia Notes - File No. 1506

Verbal:

PHOTOGRAPHS:

Slide No : 9/35 Film No : 14 Negative No: 12



REGION 6 : SOUTH EAST

South Australian Heritage Act 1978-80:

Item No. : LAC:034

ITEM NAME: Outbuilding, "Keilira"

Former or other names: Shearers' Quarters

LOCATION:

Address: Kingston S.E.-

Bordertown Road

Allotment:

Section :

Hundred : Minecrow County : MacDonnell : Lacepede L. G. A.

S. H. P. Region: 6

A.M.G., Ref. Z: 54 N: 5936800

E: 425100

TYPE OF ITEM:

Description: Outbuilding

Subject: 4.01

Period:

Condition: Dilapidated Date:

Architect: Builder:

STATUS State Heritage List:

National Estate

: Filed National Trust

HERITAGE SIGNIFICANCE

RECOMMENDATION: Local

Description:

Random rubble stonework with corrugated galvanized iron hipped roof. Timber door and windows' frames remaining. Conventional roof framing with unlined ceiling. Timber lintels above openings. Stone chimney incorporated within wall structure.

Refer to : LAC:033:401.

Report Text:

REFERENCES: R. Cockburn, "Pastoral Pioneers" Vol. II pp. 140, 141 M. Dunn, "A Man's Reach" pp. 26, 28, 29, 109 National Trust of South Australia Notes - File No. 1506

Verbal:

PHOTOGRAPHS:

Slide No : 9/34 Film No : 14 Negative No: 10, 11

Archival No:



DANVERS ARCHITECTS Date: 1983

Condition: Well Kept

South Australian Heritage Act 1978-80:

Item No. : LAC:035 ITEM NAME: Cottage

Former or other names: 'Vine' Cottage

LOCATION: TYPE OF ITEM:

Address: 67 Cooke Street, Description: Cottage

Kingston S.E. Subject: 2.07

Allotment: Section :

Hundred : Lacepede Architect:

County : MacDonnell Builder: Charles Dover

L.G.A. : Lacepede

S.H.P. Region: 6

A.M.G., Ref. Z: 54 N: 5922555

E: 397095

STATUS State Heritage List: National Estate :

National Trust :

HERITAGE SIGNIFICANCE

RECOMMENDATION: State

Description:

Off white painted stonework with new corrugated galvanized iron hipped roof and hipped verandahs. Double hung sash windows. Recently restored. Simple proportions.

Period:

Date:

One of the earliest buildings of Charles Dover, Kingston's first stonemason. Later a home of Robert E. Venn, a Chairman of the Lacepede District Council; he enlarged the house.

Report Text:

REFERENCES: E. Smith, "History of Kingston" p. 7
J. Banks, "Kingston Flashbacks" Part II p. 22

Verbal: Mrs. V. Murdoch

PHOTOGRAPHS:

Slide No : 8/15 Film No : 11 Negative No: 19



Item No. : LAC:036

ITEM NAME: Holy Trinity Church of England

Former or other names:

LOCATION:

Address: Agnes Street,

Kingstion S.E.

Allotment:

Section :

Hundred : Lacepede
County : MacDonnell
L.G.A. : Lacepede

S. H. P. Region: 6

A.M.G., Ref. Z: 54 N: 5923040

E: 397655

TYPE OF ITEM:

Description: Church

Subject: 2.05

Period: 1880-1890

Date: 1883 Condition: Well Kept

Architect: Builder:

STATUS State Heritage List:

National Estate

National Trust

HERITAGE SIGNIFICANCE

RECOMMENDATION: Local

Description:

Random coursed limestone stonework with rendered quoins and surrounds to pointed arched windows and niches. Corrugated galvanized iron gable ended roof. Small stone porch with gable ended roof attached to front elevation.

Built as a Congregational Church on the urging of the missionary David Milne, who was ordained in Kingston in 1869, and who spread Congregationalism throughout the Upper South East. Congregationalists were the largest group in Kingston at the time, and were the first organized church in the town.

Report Text:

REFERENCES: M. Dunn, "A Man's Reach" p. 78

E. Smith, "History of Kingston" p. 6

Verbal:

PHOTOGRAPHS:

Slide No : 8/17 Film No : 11 Negative No: 21



Item No. : LAC:037

ITEM NAME: Old School Room

Former or other names:

LOCATION:

Address: Cooke Street,

Kingston S.E.

Allotment:

Section :

Hundred : Lacepede County : MacDonnell

L.G.A. : Lacepede

S. H. P. Region: 6

A.M.G., Ref. Z: 54 N: 5922405

E: 397235

TYPE OF ITEM:

Description: School

Subject: 2.06

Period:

Date:

Condition: Fair

Architect: Builder:

STATUS State Heritage List:

National Estate
National Trust

HERITAGE SIGNIFICANCE

RECOMMENDATION: Local

Description:

Small rectangular building with painted random rubble stonework and dressed surrounds to windows. Corrugated galvanized iron hipped roof. Double hung sash windows.

Report Text:

REFERENCES:

Verbal:

PHOTOGRAPHS:

Slide No : 8/18 Film No : 11 Negative No: 22



REGION 6 : SOUTH EAST

Item No. : LAC:038

ITEM NAME: Row of Three Attached Cottages

Former or other names:

LOCATION:

Address: 15-17 Cooke Street.

Kingston S.E.

Allotment:

Section :

Hundred : Lacepede County : MacDonnell L.G.A. : Lacepede

S. H. P. Region: 6

A.M.G., Ref. Z: 54 N: 5923035

E: 397350

TYPE OF ITEM:

Description: Cottage

Subject: 2.07

Period:

Date: Condition: Well Kept

Architect: Builder:

STATUS State Heritage List:

National Estate :

National Trust

HERITAGE SIGNIFICANCE

RECOMMENDATION: Local

Description:

Painted random rubble stonework with dressed surrounds to windows and doors. Corrugated galvanized iron hipped roof and concave verandah along entire length of front elevation. Verandah has small lacework details to verandah post-fascia junction. Symmetrical front elevation.

Report Text:

REFERENCES:

Verbal:

PHOTOGRAPHS:

Slide No : 9/20 Film No : 11 Negative No: 24



REGION 6 : SOUTH EAST

Item No. : LAC:039
ITEM NAME: Royal Mail Hotel
Former or other names:

LOCATION:

Address: Hanson Street,

Kingston S.E.

Allotment:

Section :

Hundred : Lacepede
County : MacDonnell
L.G.A. : Lacepede

S. H. P. Region: 6

A M C D-5 7. E

A.M.G., Ref. Z: 54 N: 5923305

E: 397415

TYPE OF ITEM:

Description: Hotel

Subject: 4.06

Period: 1860-1880

Date: 1860's - Condition: Well Kept

Architect: Builder:

STATUS State Heritage List:

National Estate :

National Trust

HERITAGE SIGNIFICANCE

RECOMMENDATION: Local

Description:

Painted random rubble stonework with two storey verandah on front elevation. Corrugated galvanized iron hipped roof with raked verandah. First floor balcony partly enclosed. Double hung sash windows with a variety of sizes and sill heights. Built in several sections using both single storey and two storey construction.

Begun in the 1860's, the hotel 'was the Kingston terminus of the Adelaide to Port MacDonnell coach service and a convenient place of call for the teamsters who brought the wool from the outback stations to the Cooke's stores on the opposite site of the road.' (M. Dunn). Used at this time by circuit judge, J.P., and visiting government officials meeting deputations. Early 1880's: improved and extended to accommodate tourists and businessmen in a time of prosperity. People stayed overnight in Kingston to connect with passenger ships, railway or mail coach. Advertised in 1883 as 'the largest and most convenient hotel in Kingston, being nearest the railway and jetty'.

Report Text:

REFERENCES: M. Dunn, "A Man's Reach" pp. 77, 101

J. Banks, "Kingston Flashbacks" Part II p. 23

Verbal:

PHOTOGRAPHS: Slide No : Film No : 11 Negative No: 29

Archival No: B15901 (1888-92)



Condition: Well Kept

South Australian Heritage Act 1978-80:

Item No. : LAC:040

ITEM NAME: Uniting Church Former or other names:

LOCATION:

Address: Holland Street,

Kingston S. E.

Allotment:

Section :

Hundred : Lacepede County : MacDonnell : Lacepede L. G. A.

S. H. P. Region: 6

A.M.G., Ref. Z: 54 N: 5922970

E: 397750

TYPE OF ITEM:

Description: Church

Subject: 2.05

Period:

Date:

Architect:

Builder:

STATUS State Heritage List:

National Estate

National Trust

HERITAGE SIGNIFICANCE

RECOMMENDATION: Local

Description:

White painted stonework with a new corrugated galvanized iron gable ended roof. Small stone porch attached to front elevation. Pointed arched windows along side elevations. Gable end has a parapet with a simple bell 'tower' at its apex. String course dressing across front elevation. Stone addition with corrugated galvanized iron hipped roof at the building's rear. 'Gothic' church of simple proportions. .

The Wesleyan Methodists, being smaller in numbers, did not build their church till later than the Free Presbyterians and Congregationalists.

Report Text:

REFERENCES: M. Dunn, "A Man's Reach" pp. 78, 81 E. Smith, "History of Kingston" p. 6

Date: 1983

Verbal:

PHOTOGRAPHS: Slide No Film No : 11 Negative No: 33



REGION 6 : SOUTH EAST

Item No. : LAC:041

ITEM NAME: Weatherboard Cottage

Former or other names:

LOCATION: TYPE OF ITEM:

Address: Cnr. MacDonnell St. & Description: Cottage

East Tce, Kingston S. E. Subject: 2.07

Allotment:

Section : Date: Condition: Fair

Period:

Hundred : Lacepede Architect:
County : MacDonnell Builder:

L.G.A. : Lacepede

S.H.P. Region: 6 STATUS State Heritage List:

A.M.G., Ref. Z: 54 N: 5922555 National Estate : E: 397820 National Trust :

HERITAGE SIGNIFICANCE

RECOMMENDATION: Local

Description:

Simple weatherboard construction with weatherboard lean-to. Corrugated galvanized iron gable ended roof and raked verandah. Small brick chimney. Weatherboard has flaking paint.

Report Text:

REFERENCES:

Verbal:

PHOTOGRAPHS:
Slide No :
Film No : 11
Negative No: 35



Item No. : LAC:042

ITEM NAME: R.A.O.B. Hall Former or other names:

LOCATION:

Address: MacFarlane Street.

Kingston S.E.

Allotment:

Section :

Hundred : Lacepede County : MacDonnell

L.G.A. : Lacepede

S. H. P. Region: 6

A.M.G., Ref. Z: 54 N: 5922930

E: 397680

TYPE OF ITEM:

Description: Meeting Rooms

Subject: 2.04

Period:

Date:

: Condition: Fair

Architect: Builder:

STATUS State Heritage List:

National Estate :

National Trust

HERITAGE SIGNIFICANCE

RECOMMENDATION: Local

Description:

Pale blue painted random rubble stonework with dressed quoins and surrounds to windows and doors. Corrugated galvanized iron hipped roof Small hip-roofed porch attached to front elevation. Small chimney on rear side of building's roof. Double hung sash windows. Front door (to porch) has arched fanlight.

Report Text:

REFERENCES:

Verbal:

PHOTOGRAPHS:

Slide No : 9/25 Film No : 14 Negative No: 1



Item No. : LAC:043

ITEM NAME: Old District Hall

Former or other names:

LOCATION:

Address: MacFarlane Street.

Kingston S.E.

Allotment:

Section :

Hundred : Lacepede
County : MacDonnell
L.G.A. : Lacepede

S.H.P. Region: 6

A.M.G., Ref. Z: 54 N: 5923040

E: 397790

TYPE OF ITEM:

Description: Meeting Rooms

Subject: 3.03

Period: 1860-1880

Date: 1878 Condition: Fair

Architect: Builder:

STATUS State Heritage List:

National Estate :

National Trust

HERITAGE SIGNIFICANCE

RECOMMENDATION: Local

Description:

Random rubble stonework with corrugated galvanized iron cladding to south elevation. Corrugated galvanized iron gable ended roof. High level semicircular windows along side elevation. Timber weatherboard entrance porch on one end with a random rubble stone lean-to on the other end. Two stone chimneys.

An Institute committee was formed by 1867, with a library and reading room in the schoolhouse. Need was felt for an Institute building, for public meetings and dancing, and as 'essential to set the seal of worth upon the town.' (M. Dunn). The minority keen for such a building — squatters, commercial men, professionals — raised money by entertainments such as concerts, plays and debates. Town praised for its public speakers. Building completed by 1878. Had 'a beautiful stage with a drop curtain depicting a scene of the River Danube. On either side of the stage were large columns and two figures portraying commerce and music, while on the sounding board at the top of the proscenium was the figure of Hope.' (M. Dunn).

Report Text:

REFERENCES: M. Dunn, "A Man's Reach" pp. 81, 82

Verbal:

PHOTOGRAPHS:

Slide No : 9/26 Film No : 14 Negative No: 2



REGION 6 : SOUTH EAST

Item No. : LAC:044 ITEM NAME: Crown Inn

Former or other names: Ship Inn

LOCATION:

TYPE OF ITEM:

Address: Agnes Street,

Description: Hotel

Kingston S. E.

Subject: 4.06

Allotment:

Period: 1860-1880

Section

: Lacepede **Hundred** County : MacDonnell Date: c. 1860 - Condition: Well Kept Architect:

L.G.A. : Lacepede Builder:

S. H. P. Region: 6

STATUS State Heritage List:

A.M.G., Ref. Z: 54 N: 5923250

National Estate

E: 397915

National Trust

HERITAGE SIGNIFICANCE

RECOMMENDATION: Local

Description:

Painted Mount Gambier limestone block walls. Corrugated galvanized iron hipped roof and concave verandah. Two storey verandah with fine fluted galvanized iron under first floor level. Double hung sash windows with a variety of sizes.

Built about 1860 as the 'Ship Inn', the hotel was improved and extended in the early 1880's at a time of prosperity. It had a large room for commercial travellers to display their samples. Numerous changes have occurred to the building this century.

Report Text:

REFERENCES: M. Dunn, "A Man's Reach" p. 101

Kingston Branch of the National Trust, including

A. W. Backler's Reminiscences

Verbal:

PHOTOGRAPHS:

Slide No : 9/27 Film No : 14

Negative No: 3



Item No. : LAC:045

ITEM NAME: Old District Council Building

Former or other names:

LOCATION:

Address: James Street,

Kingston S. E.

Allotment:

Section

Hundred : Lacepede County : MacDonnell

L.G.A. : Lacepede

S. H. P. Region: 6

A.M.G., Ref. Z: 54 N: 5923220

E: 397640

TYPE OF ITEM:

Description: Council Offices

Subject: 3.03

Period: 1880-1890

Date: 1880's Condition: Fair

Architect:

Builder: J. J. Jarman

STATUS State Heritage List:

National Estate

National Trust

HERITAGE SIGNIFICANCE

RECOMMENDATION: Local

Description:

Cream painted stonework with white painted surrounds to corners, windows and doors. Vermiculated keystones above arched double hung sash windows. Central entrance porch with parapet. Corrugated galvanized iron hipped roof. Semicircular fanlight above entrance door.

The inhabitants of the area felt that the Albert District Roads Board was neglecting them, and James Cooke petitioned for a District Council ir 1872. The next year the District Council of Lacepede was proclaimed. In the early 1880's 'the increase in the population stimulated the development of a greater sense of pride in the town and more efforts were made to improve its appearance.' (M. Dunn). Early Chairmen of the Council included pastoralists Robert Redman and John Gall, and J.J. Jarman. The third Clerk, Charles Crump, held the post so long that his name 'became a household word' (M. Dunn).

Report Text:

REFERENCES: M. Dunn, "A Man's Reach" pp. 86, 87, 90, 101 J. Banks, "Kingston Flashbacks" Part II pp. 5, 23

Verbal: Sheila England

PHOTOGRAPHS:

: 9/28 Slide No Film No : 14 Negative No: 4



REGION 6 : SOUTH EAST

Condition: Well Kept

Item No. : LAC:046

ITEM NAME: Corrugated Iron Workman's Cottage

Former or other names:

LOCATION:

TYPE OF ITEM:

Address: James Street.

Description: Cottage

Kingston S.E.

Subject: 2.07

Allotment:

Section

Date:

Hundred : Lacepede County : MacDonnell Architect:

Period:

L.G.A. : Lacepede Builder:

S. H. P. Region: 6

A.M.G., Ref. Z: 54 N: 5923350

STATUS State Heritage List:

National Estate

E: 397765

National Trust

HERITAGE SIGNIFICANCE

RECOMMENDATION: Local

Description:

Corrugated galvanized iron walls with corrugated galvanized iron gable ended roof. Double hung sash windows with timber moulding/architraves. Finials at apex of roof. Metal sheet chimney on side of building. Building right up to street alignment.

Report Text:

REFERENCES:

Verbal:

PHOTOGRAPHS:

Slide No : 9/29 Film No : 14 Negative No: 5



REGION 6 : SOUTH EAST

Item No. : LAC:047 ITEM NAME: Two Cottages Former or other names:

LOCATION:

TYPE OF ITEM:

Address: Kingston S.E.-Meningie Description: Cottage

Road, Kingston S.E.

Subject: 2.07

Allotment:

Period:

Section

Date:

Condition: Dilapidated

Hundred : Lacepede : MacDonnell County

Architect: Builder:

L.G.A. : Lacepede

S. H. P. Region: 6

STATUS State Heritage List:

A.M.G., Ref. Z: 54 N: 5923780

National Estate

E: 398375

National Trust

HERITAGE SIGNIFICANCE

RECOMMENDATION: Local

Description:

Rough random rubble stonework with weatherboard sections. Corrugated galvanized iron gable ended roofs and verandahs. Stone chimney with brick flue. Northern cottage possibly built in two sections.

Report Text:

REFERENCES:

Verbal:

PHOTOGRAPHS:

Slide No : 9/31,32

: 14 Film No

Negative No: 7,8



REGION 6 : SOUTH EAST

Item No. : LAC:048 ITEM NAME: House

Former or other names: Stationmaster's House

LOCATION:

TYPE OF ITEM:

Address: James Street,

Description: House

Kingston S.E.

Subject: 4.07

Allotment:

Period: 1880-1890

Section

: Lacepede Hund red

Date: 1880

Condition: Well Kept

County

Architect: H.C. Mais

L. G. A.

: MacDonnell : Lacepede

Builder: J.J. Jarman

S. H. P. Region: 6

STATUS State Heritage List: National Estate

A.M.G., Ref. Z: 54 N: 5923235

National Trust

E: 397610

RECOMMENDATION: Local

HERITAGE SIGNIFICANCE

Description:

White painted random rubble stonework with corrugated galvanized iron gable ended roof and concave verandah. Multi-paned double hung sash windows. Dressed stone chimneys. Symmetrical front elevation.

The railway to Naracoorte was opened in 1876, and brought a new prosperity to Kingston.

Report Text:

REFERENCES: M. Dunn, "A Man's Reach" p. 92 Kingston Branch of the National Trust

Date: 1983

Verbal: Sheila England

PHOTOGRAPHS:

Slide No : 14/4 Film No : 12 Negative No: 31



Item No. : LAC:049 ITEM NAME: House

Former or other names: Bank/Residence

LOCATION:

Address: Cooke Street.

Kingston S.E.

Allotment:

Section

Hund red : Lacepede

County : MacDonnell

L. G. A. : Lacepede

S. H. P. Region: 6

A.M.G., Ref. Z: 54 N: 5923220

E: 397235

TYPE OF ITEM:

Description: Bank

Subject: 4.06

Period:

Date:

Condition: Well Kept

Architect:

Builder: Charles Dover

STATUS State Heritage List:

National Estate

National Trust

HERITAGE SIGNIFICANCE

RECOMMENDATION: Local

Description:

Painted random rubble stonework with dressed quoins and dado. New corrugated galvanized iron hipped roof and verandah. Elegant lacework attached to verandah. Brick chimneys. Corrugated galvanized iron leanto attached to stone lean-to at the rear of the building.

Formerly the Bank of Adelaide and one of the earliest buildings of Charles Dover, Kingston's first stonemason. 'Kingston started upon a period of rapid building operations in 1868. They were stimulated by the knowledge that the government intended making the town a railway port ... As soon as the Border Railway Bill was tabled in Parliament, three Adelaide banks formed branches at Kingston ... ' (M. Dunn). Presence of banks further stimulated the area.

Report Text:

REFERENCES: M. Dunn, "A Man's Reach" p. 73 E. Smith, "History of Kingston" p. 7

Verbal:

PHOTOGRAPHS:

Slide No : 14/5 : 12 Film No Negative No: 32



REGION 6 : SOUTH EAST

Item No. : LAC:050

ITEM NAME: Homestead, "Wongolina" Former or other names: "Wangolina"

LOCATION:

TYPE OF ITEM:

Address: Kingston S.E.-Robe

Description: Homestead

Road

Subject: 4.01

Allotment:

Period:

Section :

Date:

Condition: Dilapidated

: Mount Benson Hund red County : Robe

Architect: Builder:

L.G.A. : Lacepede S. H. P. Region: 6

STATUS State Heritage List: National Estate

A.M.G., Ref. Z: 54 N: 5907750

National Trust

E: 394100

HERITAGE SIGNIFICANCE

RECOMMENDATION: Local

Description:

Random rubble stonework with corrugated galvanized iron gable ended roof. Front elevation partly painted. Large side stone chimney. Internal timber ceilings.

George Ormerod and Edward Stockdale leased "Woolmit" and 'a three square miles proposition known as Mt. Benson No. 2 or Wongolina' (R. Cockburn). The cottage, like so many other buildings in the South East, is rumoured to have an aperture from which Aborigines were shot at.

Report Text:

REFERENCES: R. Cockburn, "Pastoral Pioneers" Vol. II p. 21 M. Dunn, "A Man's Reach" p. 118

Verbal: Allan Dawson

PHOTOGRAPHS:

Slide No : 14/2 Film No : 12 Negative No: 29



REGION 6 : SOUTH EAST

South Australian Heritage Act 1978-80:

Item No. : LAC:051

ITEM NAME: Outbuilding, "Wongolina" Former or other names: "Wangolina"

LOCATION:

TYPE OF ITEM:

Address: Kingston S.E.-Robe

Description: Outbuilding

Road

Subject: 4.01 Period:

Allotment:

Section

Date:

Condition: Dilapidated

Hundred : Mount Benson County : Robe

Architect: Builder:

L. G. A. : Lacepede

STATUS State Heritage List:

S.H.P. Region: 6

National Estate

A.M.G., Ref. Z: 54 N: 5907750 E: 394050

National Trust

HERITAGE SIGNIFICANCE

RECOMMENDATION: Local

Description:

Random rubble stonework with collapsed chimney on west elevation. Corrugated galvanized iron gable ended roof, replacing an original thatched roof. Casement windows with timber lintels and stone sills.

Refer to : LAC:050:401.

Report Text:

REFERENCES: R. Cockburn, "Pastoral Pioneers" Vol. II p. 21 M. Dunn, "A Man's Reach" p. 118

Verbal: Alan Dawson

PHOTOGRAPHS:

Slide No : 14/3 : 12 Film No Negative No: 30



REGION 6 : SOUTH EAST

Item No. : LAC:052

ITEM NAME: 'Rothalls's' House

Former or other names:

LOCATION:

TYPE OF ITEM:

Address: near Cape Jaffa

Hundred : Mount Benson

Description: House

Subject: 4.01

Allotment:

Section

Period:

Date:

Condition: Dilapidated

Architect: Builder:

County : Robe

L. G. A. : Lacepede

S. H. P. Region: 6

A.M.G., Ref. Z: 54 N: 5910100

E: 382450

STATUS State Heritage List:

National Estate

National Trust

HERITAGE SIGNIFICANCE

RECOMMENDATION: Local

Description:

Double fronted cottage of random rubble with single-paned sash windows, fanlight over central door. Raked verandah to hipped corrugated iron roof with brick chimney. Asbestos cement lean-to at rear.

Used 50 and 60 years ago for sending morse-code messages to the Cape Jaffa Lighthouse. Tops of pines cut off to clear the view.

Report Text:

REFERENCES:

Verbal: Allan Dawson

Mrs. Cliff Rothall

Date: 1983

PHOTOGRAPHS:

Slide No : 22/1 Film No : 23 Negative No: 15

REGION 6 : SOUTH EAST

Condition: Dilapidated

Item No. : LAC:053

ITEM NAME: 'Gibbs'' House Former or other names:

LOCATION:

TYPE OF ITEM:

Address: near Cape Jaffa

Description: House

Subject: 2.07

Allotment: Period:

Section : Date:

Hundred : Mount Benson Architect:
County : Robe Builder:

County : Robe L.G.A. : Lacepede

S. H. P. Region: 6

A.M.G., Ref. Z: 54 N: 5908250

E: 386700

STATUS State Heritage List:

National Estate : National Trust :

HERITAGE SIGNIFICANCE

RECOMMENDATION: Local

Description:

Random rubble double fronted cottage with bull nose verandah, and stone and asbestos cement lean-to at rear. Gabled corrugated iron roof with brick chimney. Double-paned sash windows at front, casement windows to rear and side.

Report Text:

REFERENCES:

Verbal:

PHOTOGRAPHS:

Slide No : 22/2 Film No : 23 Negative No: 16



REGION 6 : SOUTH EAST

Item No. : LAC:054

ITEM NAME: Cape Jaffa School

Former or other names:

LOCATION:

Allotment:

Section :

1

Address: near Cape Jaffa

TYPE OF ITEM: Description: School

Subject: 2.06

Period:

Date:

Condition: Fair

Hundred : Mount Benson Architect:
County : Robe Builder:

County : Robe L.G.A. : Lacept

A. : Lacepede

S. H. P. Region: 6

A.M.G., Ref. Z: 54 N: 5908150

E: 386650

STATUS State Heritage List:

National Estate : National Trust :

HERITAGE SIGNIFICANCE

RECOMMENDATION: Local

Description:

Single roomed building of random rubble with gabled corrugated iron roof. Timber lintels over four-paned casement and six-paned sash windows.

Report Text:

REFERENCES:

Verbal:

PHOTOGRAPHS:

Slide No : 22/3 Film No : 23 Negative No: 17

REGION 6 : SOUTH EAST

Item No. : LAC:055

ITEM NAME: Noolook Bark Mill

Former or other names:

LOCATION: TYPE OF ITEM:

Address: Kingston S.E.-Robe Rd. Description: Factory

Subject: 4.03

Allotment: Period: 1890-1900

Section : Date: 1890's Condition: Fair

Hundred : Mount Benson Architect:
County : Robe Builder:

L.G.A. : Lacepede

S.H.P. Region: 6 STATUS State Heritage List: A.M.G., Ref. Z: 54 N: 5904000 National Estate

E: 393000 National Trust

HERITAGE SIGNIFICANCE

RECOMMENDATION: Local

Description:

Large timber trussed corrugated iron shed with louvred windows and ridge ventilator.

'The Mount Benson and Cape Jaffa district was the natural habitat of the Black Wattle ... The bark of the tree yields a high percentage of tannin extract for the leather tanning industry ...' (K. Bermingham). Wattle trees were deliberately cultivated in the region when there was an export trade to Europe. Mills were established at Kingston and at Noolook; the latter was run by Paltridges, who also had a mill at Yankalilla. They closed early this century. The Noolook Mill became a shearing shed, but it still contains relics of its former use: a weighbridge, bagging apparatus, an elevator and a grinder.

Report Text:

REFERENCES: K. Bermingham, "Gateway to the South East" pp. 72, 73
M. Dunn, "A Man's Reach" pp. 75, 114, 115, 125, 126

Verbal: Allan Dawson

Mrs. Trevor Wyniat

PHOTOGRAPHS:

Slide No : 22/4
Film No : 23
Negative No: 18



REGION 6 : SOUTH EAST

Item No. : LAC:056

ITEM NAME: Noolook Bark Mill Office & Millkeeper's House

Former or other names:

LOCATION: TYPE OF ITEM:

Address: Kingston S.E.-Robe Rd. Description: Cottage

Subject: 4.03

Allotment: Period: 1890-1900

Section : Date: 1890's Condition: Fair

Hundred : Mount Benson Architect:
County : Robe Builder:

L.G.A. : Lacepede

S.H.P. Region: 6 STATUS State Heritage List:

A.M.G., Ref. Z: 54 N: 5904000 National Estate : E: 393000 National Trust :

HERITAGE SIGNIFICANCE

RECOMMENDATION: Local

Description:

Office - Squared random rubble with flat stone arches to openings. Gabled corrugated iron roof with finial.

House - Gabled random rubble cottage with stone and corrugated iron lean-to, small single-paned sash windows.

When 'Fred' Wright managed the Noolook Mill it was a refreshment stop for mail coach travellers on the Kingston-Robe road. Refer to : LAC:055:403

Report Text:

REFERENCES: K. Bermingham, "Gateway to the South East" p. 73

Verbal:

PHOTOGRAPHS:

Slide No : 22/5 Film No : 23 Negative No: 19



REGION 6 : SOUTH EAST

Item No. : LAC:057

ITEM NAME: 'Scott's' House

Former or other names: 'Fields''

LOCATION:

Address: off Kingston S.E.-Robe Description: House

Road

Allotment:

Section :

Hundred : Mount Benson

County : Robe

L.G.A. : Lacepede

S. H. P. Region: 6

A.M.G., Ref. Z: 54 N: 5901550

E: 392550

TYPE OF ITEM:

Subject: 2.07

Period: 1890-1900

Date: c. 1897 Condition: Dilapidated

Architect:

Builder:

STATUS State Heritage List:

National Estate

National Trust

HERITAGE SIGNIFICANCE

RECOMMENDATION: Local

Description:

Original building of random rubble, wattle and daub, exposed hand-adzed structural timbers, windows are presently holes in walls, ceiling and some walls lined with bituminous paper. Massive chimney/fireplace with stove. Timber-framed addition (now main house) at front.

'Closer settlement was achieved after the Lands Re-purchasing Bill of 1897 ... In 1897 for example, the "Mount Benson" Station was subdivided into smaller blocks on perpetual lease and a new community of selectors settled there.' (M. Dunn). Scott and Holmes came down together from Langhorne's Creek, Scott to build here and Holmes at "Cadara". The timber addition dates from 1938.

Report Text:

REFERENCES: M. Dunn, "A Man's Reach" p. 131

Verbal: Allan Dawson Mr. C.R. Field

PHOTOGRAPHS:

Slide No : 22/6 : 23 Film No Negative No: 20



REGION 6 : SOUTH EAST

Item No. : LAC:058

ITEM NAME: Homestead, "Cadara"

Former or other names:

LOCATION:

TYPE OF ITEM:

Address: off Kingston S.E.-Robe Description: Homestead

Road Subject: 4.01

Allotment: Period: 1890-1900

Section : Date: c.1897 Condition: Fair

Hundred : Mount Benson Architect:
County : Robe Builder:

L.G.A. : Lacepede

S.H.P. Region: 6 STATUS State Heritage List:

A.M.G., Ref. Z: 54 N: 5903300 National Estate : E: 387250 National Trust :

HERITAGE SIGNIFICANCE

RECOMMENDATION: Local

Description:

Double fronted random rubble cottage with stone and corrugated iron lean-to at rear and asbestos cement enclosed verandah at front. Hipped roof with stone chimneys, timber lintels over four-paned pivoting windows to main house.

Refer to : LAC:057:207.

Report Text:

REFERENCES: M. Dunn, "A Man's Reach" p. 131

Date: 1983

Verbal: Allan Dawson Mr. C.R. Field

PHOTOGRAPHS:

Slide No : 22/7 Film No : 23 Negative No: 21



REGION 6 : SOUTH EAST

Item No. : LAC:059

ITEM NAME: Clarke's Place Former or other names:

LOCATION:

TYPE OF ITEM:

Address: Noolook Forest

Description: Cottage

Subject: 2.07 Period:

Allotment:

Section :

Date:

Condition: Ruins

Hundred : Mount Benson

County : Robe

Architect: Builder:

L.G.A. : Lacepede

S. H. P. Region: 6

STATUS State Heritage List: National Estate

A.M.G., Ref. Z: 54 N: 5902150

National Trust

E: 396250

Date: 1983

HERITAGE SIGNIFICANCE

RECOMMENDATION: Local

Description:

Remains of a squared rubble cottage standing in the midst of a pine forest plantation, with young pines emerging from the living room and kitchen floors.

Report Text:

REFERENCES:

Verbal:

PHOTOGRAPHS:

Slide No : 22/17 Film No : 23 Negative No: 31



Item No. : LAC:060

ITEM NAME: Homestead, "Bowaka" and Stone Walls

Former or other names:

LOCATION:

Address: Reedy Creek,

via Kingston S.E.

Allotment:

Section : 39

Hundred : Bowaka County : Robe

L. G. A. : Lacepede

S. H. P. Region: 6

A.M.G., Ref. Z: 54 N: 5908275

E: 414275

TYPE OF ITEM:

Description: Homestead

Subject: 4.01

Period: 1850-1860

Date: 1851

Architect: Builder:

STATUS State Heritage List: Registered

National Estate : Listed

: Classified National Trust

Condition: Well Kept

HERITAGE SIGNIFICANCE

RECOMMENDATION: State

Description:

White painted random rubble stonework with flat sheet galvanized iron gable ended roof. Main roof extends into the verandah and has a timber tracery fascia board. Double hung sash windows along front facade with low sills (used to be French doors). Central French door with "M" above the door. Casement windows at the rear. Stone chimney part of wall structure. Symmetrical front elevation. Asbestos cement addition at rear of building.

Station founded in 1847 or before by John Hindmarsh and Henry Morris. They were joined by Thomas Morris, who took over in 1850 or 1851. Homestead built in fashionable U-plan. Government regulations encouraged Thomas Morris to sell the station in 1875 to the Hutchison and Dunn empire.

Report Text:

REFERENCES: R. Cockburn, "Pastoral Pioneers" Vol. II pp. 240, 241 M. Dunn, "A Man's Reach" pp. 21, 29, 30, 108

Verbal:

PHOTOGRAPHS:

Slide No : 10/59 Film No : 14 Negative No: 36



REGION 6 : SOUTH EAST

Item No. : LAC:061

ITEM NAME: Garage, "Bowaka" Former or other names: Kitchen

LOCATION:

Address: Reedy Creek,

via Kingston S.E.

Allotment:

Section : 39

Hundred : Bowaka County : Robe L. G. A. : Lacepede

S. H. P. Region: 6

A.M.G., Ref. Z: 54 N: 5908275

E: 414275

TYPE OF ITEM:

Description: Outbuilding

Subject: 4.01

Period:

Date:

Condition: Well Kept

Architect: Builder:

STATUS State Heritage List: Registered

National Estate : Listed

National Trust : Classified

HERITAGE SIGNIFICANCE

RECOMMENDATION: State

Description:

Random rubble stonework with 'false' quoins. Slate hipped roof. Timber gable infill panels using hand-split palings. Galvanized iron verandah addition. One room has hessian ceiling. Casement windows. Blocked in bread oven. Used to be kitchen, dining room and cook's quarters.

Refer to : LAC:060:401.

Report Text:

REFERENCES: R. Cockburn, "Pastoral Pioneers" Vol. II pp. 240, 241 M. Dunn, "A Man's Reach" pp. 21, 29, 30, 108.

Verbal:

PHOTOGRAPHS:

Slide No : 11/40 : 13 Film No Negative No: 2



Item No. : LAC:062

ITEM NAME: Outbuilding, "Bowaka" Former or other names: Stables

LOCATION:

TYPE OF ITEM:

Address: Reedy Creek,

Description: Outbuilding

via Kingston S.E.

Subject: 4.01

Allotment:

Period:

Section : 39

Date:

Hundred : Bowaka : Robe County

Architect:

: Lacepede L.G.A.

Builder:

S. H. P. Region: 6

STATUS

State Heritage List: Registered

Condition: Well Kept

A.M.G., Ref. Z: 54 N: 5908275

National Estate : Listed

E: 414275

National Trust

: Classified

HERITAGE SIGNIFICANCE

RECOMMENDATION: State

Description:

Random rubble stone walls with Mount Gambier limestone gables (new addition). New roof framing and corrugated galvanized iron roof. Slots in walls for defence against Aborigines.

Refer to : LAC:060:401.

Report Text:

REFERENCES: R. Cockburn, "Pastoral Pioneers" pp. 240, 241 M. Dunn, "A Man's Reach" pp. 21, 29, 30, 108

Date: 1983

Verbal:

PHOTOGRAPHS:

Slide No : 10/58 Film No : 14 Negative No: 35

Item No. : LAC:063

ITEM NAME: Shearing Shed, "Bowaka"

Former or other names:

LOCATION:

Address: Reedy Creek,

via Kingston S.E.

Allotment:

Section : 39

Hundred : Bowaka County : Robe

: Lacepede L. G. A.

S. H. P. Region: 6

A.M.G., Ref. Z: 54 N: 5908175

E: 414275

TYPE OF ITEM:

Description: Shearing Shed

Subject: 4.01

Period:

Date:

Architect: Builder:

STATUS State Heritage List: Registered

National Estate : Listed

National Trust : Classified

Condition: Fair

HERITAGE SIGNIFICANCE

RECOMMENDATION: State

Description:

Random rubble stonework with corrugated galvanized iron roof. Possibly built in two sections and used to be a 24 stand blade shed (remains of shutes).

Refer to : LAC:060:401.

Report Text:

REFERENCES: R. Cockburn, "Pastoral Pioneers" Vol. II pp. 240, 241 M. Dunn, "A Man's Reach" pp. 21, 29, 30, 108

Verbal:

PHOTOGRAPHS:

Slide No : 11/41 Film No : 13 Negative No: 3

Archival No:



DANVERS ARCHITECTS Date: 1983

Item No. : LAC:064

ITEM NAME: Part of the Coorong National Park (N5)

Former or other names:

LOCATION:

TYPE OF ITEM:

Address: off Kingston S.E.-

Description: National Park

Meningie Road

Subject: 1.05

Allotment:

Period: Date:

Section : See Description

Condition:

Hundred : Neville/Duffield County : Cardwell/MacDonnell

Architect: Builder:

L. G. A. : Lacepede

S. H. P. Region: 6

STATUS State Heritage List:

National Estate : Listed

A.M.G., Ref. Z: 54 N: 5980000

E: 385000

National Trust

HERITAGE SIGNIFICANCE

RECOMMENDATION: State

Description:

Total Approximate Area of National Park - 38,196 hectares.

Date of Establishment - 1966.

(Sanctuary declared over part of this area in 1914)

Section Nos. : 32, 47, 53, 56-9, 79-80/23, 29

(Neville)

(Duffield)

Report Text:

REFERENCES: National Parks and Wildlife Act : Reserves - South Australia Area Statement (As at June, 1982)

Verbal:

PHOTOGRAPHS: Slide No :

Film No Negative No:

REGION 6 : SOUTH EAST

Item No. : LAC:065

ITEM NAME: Part of the Gum Lagoon Conservation Park (C55)

Former or other names:

LOCATION:

Allotment:

TYPE OF ITEM:

Address: off "Cantara"-Keith

Description: Conservation Park

Road

Subject: 1.05 Period:

Section : 9,30

Date:

Hundred : Wells

Condition:

County : Buckingham L.G.A. : Lacepede

Architect: Builder:

S. H. P. Region: 6

STATUS State Heritage List:

A.M.G., Ref. Z: 54 N: 5984000

National Estate : Listed

E: 405000

National Trust .

HERITAGE SIGNIFICANCE

RECOMMENDATION: State

Description:

Total Approximate Area of Conservation Park - 4,000 hectares.

Date of Establishment - 1970.

Report Text:

REFERENCES: National Parks and Wildlife Act - Reserves - South Australia Area Statement (As at June, 1982)

Verbal:

PHOTOGRAPHS:

Slide No :

Film No

Negative No:

Archival No:

DANVERS ARCHITECTS Date: 1983

REGION 6 : SOUTH EAST

Item No. : LAC:066

ITEM NAME: Jip Jip Conservation Park (C28)

Former or other names:

LOCATION:

TYPE OF ITEM:

Address: off Kingston S.E.-

Description: Conservation Park

Bordertown Road

Subject: 1.05 Period:

Builder:

Architect:

Allotment: Section : 86

Date:

Condition:

Hundred : Peacock County : MacDonnell L.G.A.

: Lacepede

S. H. P. Region: 6

STATUS State Heritage List:

A.M.G., Ref. Z: 54 N: 5962000 E: 427000

National Estate : Listed .

National Trust

HERITAGE SIGNIFICANCE

RECOMMENDATION: State

Description:

Approximate Area of Conservation Park - 142 hectares.

Date of Establishment - 1967.

Report Text:

REFERENCES: National Parks and Wildlife Act : Reserves - South Australia Area Statement (As at June, 1982)

Verbal:

PHOTOGRAPHS:

Slide No :

Film No

Negative No:

Item No. : LAC:067

ITEM NAME: Desert Camp Conservation Park (C26)

Former or other names:

LOCATION:

Address: off Keith-Naracoorte Description: Conservation Park

> Road Subject: 1.05

Period: Allotment:

Condition: Section : 87,105 Date:

Hundred : Marcollat Architect: County : MacDonnell Builder:

: Lacepede L. G. A.

STATUS State Heritage List: S. H. P. Region: 6

A.M.G., Ref. Z: 54 N: 5962000 National Estate : Listed

E: 442000 National Trust

TYPE OF ITEM:

HERITAGE SIGNIFICANCE

RECOMMENDATION: State

Description:

Approximate Area of Conservation Park - 82 hectares.

Date of Establishment - 1967.

Report Text:

REFERENCES: National Parks and Wildlife Act : Reserves - South Australia Area Statement (As at June, 1982)

Verbal:

PHOTOGRAPHS:

Slide No :

Film No

Negative No:

Archival No:

DANVERS ARCHITECTS Date: 1983

REGION 6 : SOUTH EAST

Item No. : LAC:068

ITEM NAME: Mount Scott Conservation Park (C128)

Former or other names:

LOCATION:

TYPE OF ITEM:

Address: off Kingston S.E.-

Description: Conservation Park

STATUS State Heritage List:

Bordertown Road Subject: 1.05

Period:

Allotment: Section : 71

Architect:

Date:

Hundred : Murrabinna
County : MacDonnell
L.G.A. : Lacepede

cDonnell Builder:

S.H.P. Region: 6 A.M.G., Ref. Z: 54 N: 5925000

National Estate : Listed

Condition:

E: 417000 National Trust

HERITAGE SIGNIFICANCE

RECOMMENDATION: State

Description:

Approximate Area of Conservation Park - 1,238 hectares.

Date of Establishment - 1972.

Report Text:

REFERENCES: National Parks and Wildlife Act: Reserves - South Australia Area Statement (As at June, 1982)

Verbal:

PHOTOGRAPHS:

Slide No :

Film No :

Negative No: