District Council of NARACOORTE

HERITAGE SURVEY OF THE SOUTH EAST



DEPARTMENT OF ENVIRONMENT AND PLANNING

DANVERS ARCHITECTS

HERITAGE SURVEY OF THE SOUTH EAST

(REGION 6 - SOUTH AUSTRALIA)

PART TWO

8. D.C. NARACOORTE

ITEM IDENTIFICATION SHEET

Prepared for the Heritage Conservation Branch of the Department of Environment and Planning by Danvers Architects, Adelaide 1984.

| ITEM NO. | ITEM | SOURCE | SUBJECT | PERIOD | CURRENT STATUS | RECOMMEND- ATION |
|-------------|-----------------------------------------------|--------|---------|-----------|-------------------|---------------------|
| 1 | Struan House, "Struan" | * | 4.01 | 1860-1880 | SHR, NE,NT | ٨ |
| 2 | Second Homestead, "Struan" | # | 4.01 | | | A |
| 3 | Foreman's Cottage "Struan" | * | 4.01 | | | В |
| 4 | Old Mill Museum | # | 4.03 | 1860-1880 | SHR, NE,NT | A |
| 5 | Kybybolite House | * | 4.01 | 1860-1880 | SHR, NE,NT | A |
| 6 | Council Office & Front Fence | * | 3.03 | 1880-1890 | SHR, NE,NT | A |
| 7 | National Bank | * | 4.06 | 1860-1880 | SHR, NE,NT | Α |
| 8 | Blanche, Victoria & Alexandra Caves | * | 1.05 | | NT | ۸ |
| 9 | Seymour's Cottage | # | 2.07 | | | В |
| 10 | Weatherboard Cottag | e # | 2.02 | | | В |
| 11 | Homestead, "Moy Hall" | * | 4.01 | 1860-1880 | | A |
| 12 | Town Hall | # | 2.06 | 1860-1880 | NT | A |
| 13 | Homestead, "Lake Roy" | # | 4.01 | 1900-1915 | | Λ |
| 14 | St. Andrew's Presbyterian Church | # | 2.05 | 1860-1880 | SHR, NE, NT | A |
| 15 | Disused General Store, 'Beehive Corner' | * | 4.06 | 1860-1880 | NT | В |
| | | | | | | |

| ITEM NO. | ITEM | SOURCE | SUBJECT | PERIOD | CURRENT STATUS | RECOMMEND- ATION |
|-------------|----------------------------------------------|---------|---------|-----------|-------------------|---------------------|
| 16 | Homestead, "Wrattonbully" | # | 4.01 | -3-1 | | A* |
| 17 | Shearing Shed & Outbuildings, "Wrattonbully" | # | 4.01 | | | A* |
| 18 | Shearers' Quarters, "Wrattonbully" | # | 4.01 | | | A* |
| 19 | Naracoorte Hospital | # | 2.03 | 1860-1880 | NT | В |
| 20 | St. Thomas Aquinas Roman Catholic Church | # ch | 2.05 | 1937 | NT | В |
| 21 | Old District Council | 1 # | 3.03 | 1880-1890 | NT | A |
| 22 | National Trust Museu | um # | 2.06 | 1860-1880 | NT | A |
| 23 | Commercial Hotel | # | 4.06 | 1860-1880 | NT | В |
| 24 | St. Paul's Church of England | # | 2.05 | 1860-1880 | NT | A |
| 25 | Weatherboard Cottage | . # | 2.02 | | NT | В |
| 26 | Homestead, "Hynam" | # | 4.01 | 1860-1880 | NT | В |
| 27 | Shearing Shed, "Hynem" | # | 4.01 | 1860-1880 | NE, NT | A |
| 28 | Cottage | # | 2.02 | | NT | В |
| 29 | Weatherboard House | # | 2.02 | | | В |
| 30 | Derelict Homestead, "Binnum" | # | 4.01 | 1860-1880 | NT | A |
| 31 | Shearing Shed | # | 4.01 | | | A |
| 32 | Anglican Rectory | # | 2.05 | | NT | В |
| 33 | Naracoorte Clinic | # | 2.07 | 1880-1890 | NT | A |

^{*} Nos. 16-18 to be considered for registration collectively.

| ITEM NO. | ITEM | SOURCE | SUBJECT | PERIOD | CURRENT | RECOMMEND- ATION |
|-------------|------------------------------------------------------|--------|---------|-----------|---------|---------------------|
| 34 | Homestead, "Morambro" | # | 4.01 | | NT | Α . |
| 35 | Shearing Shed, "Morambro" | # | 4.01 | | | A |
| 36 | Naracoorte Hotel | # | 4.06 | | NT | В |
| 37 | Homestead, "Killanoola" | # | 4.01 | 1836-1850 | | В |
| 38 | Shearing Shed, "Killanoola" | * | 4.01 | | | В |
| 39 | Shearers' Quarters, "Killanoola" | # | 4.01 | | | В |
| 40 | Outbuilding, "Killanoola" | # | 4.01 | | | В |
| 41 | Homestead, "Naracoorte Station | . # | 4.01 | 1890-1900 | NT | A* |
| 42 | Two Storey Building "Naracoorte Station | | 4.01 | | | A* |
| 43 | Cottage, "Naracoorte Station | . # | 4.01 | | | A* |
| 44 | Cottage, "Naracoorte Station | . # | 4.01 | | | A× |
| 45 | Sunday School, St. Andrews Presbyterian Church | | 2.05 | 1850-1860 | | A |
| 46 | Homestead, "Kay Park" | # | 4.01 | 1860-1880 | | В |
| 47 | Cottage | # | 2.07 | | | В |
| 48 | "La Eurana House" | # | 2.07 | | | В |
| 49 | Talapar Conservation Park | # | 1.05 | | NE | A |

^{*} Nos. 41-44 to be considered for registration collectively.


| ITEM NO. | ITEM | SOURCE | SUBJECT | PERIOD | CURRENT | RECOMMEND- ATION |
|-------------|---------------------------------------|--------|---------|--------|---------|---------------------|
| 50 | Grass Tree Conservation Park | # | 105 | | NE | A |
| 51 | Mullinger Swamp Conservation Park | # | 105 | | NE | A |
| 52 | Hacks Lagoon Conservation Park | * | 105 | | NE | A |
| 53 | Mary Seymour Conservation Park | # | 105 | | | A |
| 54 | Bool Lagoon Game Reserve | * | 105 | | NE | A |
| 55 | Naracoorte Caves Conservation Park | * | 105 | | NE | A |

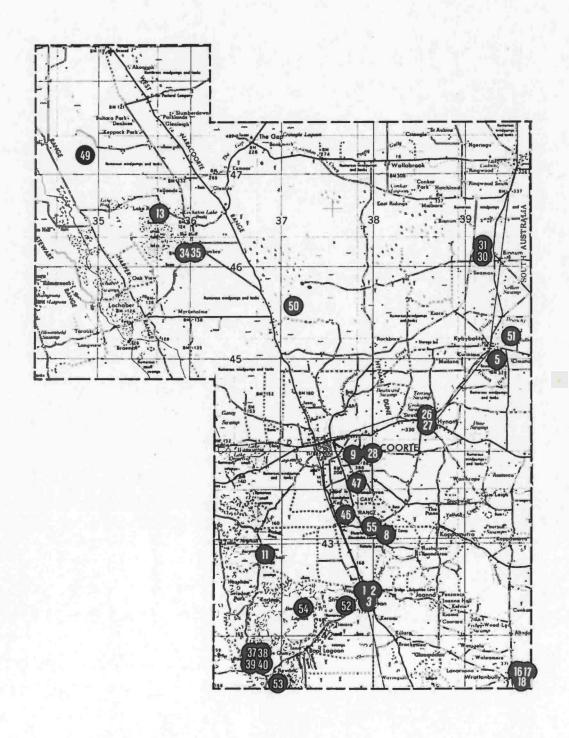


NARACOORTE

LOCATION OF HERITAGE ITEMS AND AREAS DEPARTMENT OF ENVIRONMENT AND PLANNING HERITAGE CONSERVATION BRANCH REGION 6 HERITAGE SURVEY

Danvers Architects 1983





NARACOORTE LGA LOCATION OF HERITAGE ITEMS AND AREAS DEPARTMENT OF ENVIRONMENT AND PLANNING HERITAGE CONSERVATION BRANCH REGION 6 HERITAGE SURVEY Danvers Architects 1983 Scale 0 5 10 15 20

Item No. : NAR:001

ITEM NAME: Struan House, "Struan"

Former or other names:

LOCATION:

Address: Naracoorte-Penola

Road, Struan

Allotment:

Section : 335

Hundred : Robertson

County : Robe

L. G. A. : Naracoorte

S. H. P. Region: 6

A.M.G., Ref. Z: 54 N: 5894500

E: 481350

TYPE OF ITEM:

Description: House

Subject: 4.01

Period: 1860-1880

Date: 1873-1875 Condition: Well Kept Architect: William T. Gore/G. Pannell

Builder: Henry Smith and Thomas Agar

STATUS State Heritage List: Registered

National Estate : Listed

: Classified National Trust

HERITAGE SIGNIFICANCE

RECOMMENDATION: State

Description:

Random coursed sandstone with limestone quoins and surrounds. Corrugated galvanized iron hipped roof and single storey return verandah. Three storey tower over main entrance - random coursed sandstone and limestone quoins and surrounds. The house is divided into the main house with the servants' quarters attached to the south elevation. The verandah is raised and has Mclean's patent columns and elegant lacework. Surrounding the main entrance, under the tower, is ornamental masonry, consisting of pilasters, bases, capitals, and brackets. This entrance is reached by a flight of slate steps. On the left hand side of the tower is an elegant bay window. The interior has several marble fireplaces and the main entrance vestibule has a multi-coloured tiled floor. The staircase is freestanding. Struan House has an Italianate style, using the three orders of Greek architecture, Doric; Ionic; and Corinthian.

The two storey house was built by John Robertson and was opened by a grand ball on January 27th., 1876. It was estimated to cost 10,000 pounds. Motivation for its magnificence is said to have included a determination to outrival all other homesteads in the region. Report Text:

REFERENCES: J. Murdoch & H. Parker, "History of Naracoorte" pp. 49-52 "Struan House Centenary - 1876-1976" Folio (Naracoorte N.T.)

Verbal: Norman Wayne, D. of A.

PHOTOGRAPHS:

Slide No : 6/18

Film No : 17

Negative No: 12

Archival No: B10016 (c. 1879)



REGION 6 : SOUTH EAST

Item No. : NAR:002

ITEM NAME: Second Homestead, "Struan"

Former or other names:

LOCATION:

Address: Naracoorte-Penola

Road, Struan

Allotment:

Section : 335

Hundred : Robertson

County : Robe

L.G.A. : Naracoorte

S. H. P. Region: 6

A.M.G., Ref. Z: 54 N: 5894500

E: 481350

TYPE OF ITEM:

Description: Homestead

Subject: 4.01

Period:

Date: Condition: Well Kept

Architect: Builder:

STATUS State Heritage List: Registered

National Estate : National Trust :

HERITAGE SIGNIFICANCE

RECOMMENDATION: State

Description:

Random coursed stonework with corrugated galvanized iron sweeping hipped roof extending into a verandah. Raised verandah has scolloped timber eaves. Multi-paned double hung sash windows either side of arched front door. Basement rooms entered from outside. Simple and elegant 'farmhouse' of Colonial Georgian proportions, with influences from Eastern states of Australia.

Built by John Robertson to replace the first 'hut' he lived in, upon his marriage to Susan Frazer and the coming of his family.

Report Text:

REFERENCES: J. Murdoch & H. Parker, "History of Naracoorte" pp. 49-52
"Struan House Centenary - 1876-1976" Folio (Naracoorte N.T.)

Verbal: Norman Wayne, D. of A.

PHOTOGRAPHS:

Slide No : 6/19 Film No : 4 Negative No: 27



Item No. : NAR:003

ITEM NAME: Foreman's Cottage, "Struan"

Former or other names:

LOCATION:

TYPE OF ITEM:

Address: Naracoorte-Penola

Description: Cottage

Road, Struan

Subject: 4.01

Allotment:

Period:

Section :

Date:

Hundred Robertson

Architect:

County : Robe L.G.A. : Naracoorte Builder:

S. H. P. Region: 6

STATUS State Heritage List:

A.M.G., Ref. Z: 54 N: 5894500

National Estate

E: 491256

National Trust

Condition: Fair

E: 481250

RECOMMENDATION: Local

HERITAGE SIGNIFICANCE

Description:

Random rubble stonework with corrugated galvanized iron gable ended roof and raked verandah. Random rubble stone chimney on side of cottage. Double hung sash windows. Symmetrical front elevation.

Refer to :NAR:001:401.

Report Text:

REFERENCES:

Verbal: Norman Wayne, D. of A.

PHOTOGRAPHS:

Slide No : 5/24

Film No : 5

Negative No: 28



Item No. : NAR:004

ITEM NAME: Old Mill Museum

Former or other names: Old Flour Mill

LOCATION:

Address: 73 & 74 MacDonnell

Street, Naracoorte

Allotment: 84 and Pt. 73 & 89

Section : c

Hundred : Naracoorte

County : Robe

L.G.A. : Naracoorte

S. H. P. Region: 6

A.M.G., Ref. Z: 54 N: 5909400

E: 476320

TYPE OF ITEM:

Description: Factory

Subject: 4.03

Period: 1860-1880

Date: 1870 Condition: Well Kept

Architect:

Builder: Henry Smith and Thomas Agar

STATUS State Heritage List: Registered

National Estate : Listed

National Trust : Classified

HERITAGE SIGNIFICANCE

RECOMMENDATION: State

Description:

Painted random coursed limestone walls with dressed quoins. Corrugated galvanized iron gable ended roof with protruding attic room. Double hung sash windows. Timber extension at rear of building. Three storey building of Georgian proportions.

Built for David Simpson and 'still the only three-storeyed building in the town.' (J. Murdoch and H. Parker). Endured commercial vicissitudes till 1888 when bought by J. & G. Thomson. Business was good in later years, and grain would be brought from as far away as Robe, Kingston and Goroke (Vic.). J. Thomson also had a mill at Wolseley by 1909. The Naracoorte mill ceased business in the 1930's.

Report Text:

REFERENCES: J. Murdoch & H. Parker, "History of Naracoorte"(1974) p. 114
"Cyclopedia of South Australia" Vol. II p. 978

Verbal:

PHOTOGRAPHS:

Slide No : 6/1 Film No : 4

Negative No: 10



Item No. : NAR:005

ITEM NAME: Kybybolite House

Former or other names:

LOCATION:

Address: Kybybolite Research

Station, Kybybolite

Allotment:

Section : Pt. 530 Hundred : Binnum

County : MacDonnell L.G.A. : Naraccorte

S. H. P. Region: 6

A.M.G., Ref. Z: 54 N: 5918300

E: 493300

TYPE OF ITEM:

Description: Homestead

Subject: 4.01

Period: 1860-1880

Date: c. 1864 Condition: Fair

Architect: Builder:

STATUS State Heritage List: Registered

National Estate : Listed
National Trust : Classified

HERITAGE SIGNIFICANCE

RECOMMENDATION: State

Description:

Random coursed sandstone with dressed quoins and string course. Corrugated galvanized iron hipped roof and single storey hipped concave verandah. In 1965 the Public Buildings Department replaced black slates on main roof with iron. Double hung sash windows. Rear verandah partly built in with asbestos cement lightweight construction. Attractive simple garden surrounded by hedges.

James Affleck came from Victoria in the 1850's and built the house in about 1861. Upon his death in 1875, the property transferred to George Harris and then transferred to Richard Kiddle in 1890. In 1905 the State Government bought the property for closer settlement. The house is at present unoccupied and is part of the Kybybolite Research Station, which has gained an international reputation for the quality of its work in pasture improvement, especially by the use of superphosphate.

Report Text:

REFERENCES: J. Murdoch & H. Parker, "History of Naracoorte" pp. 58, 59
National Trust of South Australia Notes - File No. 552

Verbal: Kevin Arnold, D. of A.

PHOTOGRAPHS:

Slide No : 3/27

Film No : 3 Negative No: 35



Item No. : NAR:006

ITEM NAME: Council Office and Front Fence

Former or other names: Commericial Bank of South Australia

LOCATION:

Address: De Garis Place,

Naracoorte

Allotment:

Section

Hundred : Naracoorte

County : Robe

L.G.A. : Naracoorte

S. H. P. Region: 6

A.M.G., Ref. Z: 54 N: 5909800

E: 476850

TYPE OF ITEM:

Description: Council Offices

Subject: 3.03

Period: 1880-1890

Date: 1884

Condition: Well Kept

Architect: Builder:

STATUS State Heritage List: Registered

> National Estate : Listed National Trust : Classified

HERITAGE SIGNIFICANCE

RECOMMENDATION: State

Description:

Random coursed limestone with elaborate dressed quoins, surrounds and parapet. Rock faced plinth. Detailed decorative stonework 'capitals' below parapet frieze. Elegant screen arched screen door to main entrance foyer/porch. Stone plumes above parapet. Double hung sash windows, some with semicircular fanlights. Intricate wrought iron front fence. Classical building with symmetrical front elevation.

Built in 1884 for the Commercial Bank of South Australia, to be used as bank and residence. Soon went out of business. Bought as a private home by Park Laurie, who named it 'Windera'. Passed to Lucas De Garis, and the the Council bought it from his family in 1964.

Report Text:

REFERENCES: J. Murdoch & H. Parker, "History of Naracoorte" pp. 81, 120

Verbal:

PHOTOGRAPHS:

Slide No : 3/33 Film No : 4 Negative No: 6



Item No. : NAR:007 ITEM NAME: National Bank Former or other names:

LOCATION:

Address: 81-83 Smith Street,

Naracoorte

Allotment: 11 Section : c

Hundred : Naracoorte

County : Robe

L.G.A. : Naracoorte

S. H. P. Region: 6

A.M.G., Ref. Z: 54 N: 5909800

E: 476950

TYPE OF ITEM:

Description: Bank Subject: 4.06

Period: 1860-1880

Date: 1873 Condition: Well Kept

Architect: Builder:

STATUS State Heritage List: Registered

National Estate : Listed
National Trust : Classified

HERITAGE SIGNIFICANCE

RECOMMENDATION: State

Description:

Random coursed limestone with green painted quoins, surrounds and string course. Corrugated galvanized iron hipped roof. Elaborate dressed stone detailing around Smith Street entance with small overhanging parapet above door. Door has semicircular fanlight and sidelights. Two storey building with Georgian proportions and Classical detailing.

The National Bank established a branch in Naracoorte in 1867 and the present building was erected in 1873. This building was remodelled in about 1956, when the present single storey banking chamber was added to the southern side.

Report Text:

REFERENCES: J. Murdoch & H. Parker, "History of Naracoorte" p. 81
National Trust of South Australia Notes - File No. 539

Verbal:

PHOTOGRAPHS:

Slide No : 3/35 Film No : 4 Negative No: 8

Archival No: B12081 (1907-11)



Item No. : NAR:008

ITEM NAME: Blanche, Victoria and Alexandra Caves, Naracoorte Caves
Former or other names:

LOCATION: TYPE OF ITEM:

Address: off Naracoorte-Penola Description: Fossil Caves

Road Subject: 1.05

Allotment: Period:

Section : Date: Condition:

Hundred : Jessie Architect:
County : Robe Builder:

L.G.A. : Naracoorte

S.H.P. Region: 6 STATUS State Heritage List: Nominated

A.M.G., Ref. Z: 54 N: 5901000 National Estate : E: 482000 National Trust :

HERITAGE SIGNIFICANCE

RECOMMENDATION: State

Description:

The first chamber of the Blanche Cave was used by Aborigines and the cave is taken to have become known to Europeans in 1849. It soon became a tourist attraction, and the first chamber a venue for public events such as picnics. The Cave was also celebtrated for the discovery of the 'petrified blackfellow', soon stolen. Blanche Cave's use till recently as a community hall is evident in the surviving wooden furniture.

William Reddan, caretaker of the Caves Reserve, discovered the Victoria and Alexandra Caves, in 1894 and 1908 respectively. In 1969 the Victoria revealed an extension with a huge fossil deposit of world importance.

Report Text:

REFERENCES: J. Murdoch & H. Parker, "History of Naracoorte" pp. 90, 122-124

Verbal:

PHOTOGRAPHS: Slide No : Film No : Negative No:

Item No. : NAR:009

ITEM NAME: Seymour's Cottage

Former or other names: Crawford's Cottage

LOCATION:

Address: near Racecourse,

Naracoorte

Allotment:

Section

Hundred : Naracoorte

County

: Robe L.G.A. : Naracoorte

S. H. P. Region: 6

A.M.G., Ref. Z: 54 N: 5908700

E: 479150

TYPE OF ITEM:

Description: Cottage

Subject: 2.07

Period:

Date:

Architect: Builder:

STATUS State Heritage List: Rejected

Condition: Fair

National Estate

National Trust

HERITAGE SIGNIFICANCE

RECOMMENDATION: Local

Description:

Dressed random coursed Mount Gambier stone walls, segmental stone arch with keystone to six-paned double hung windows and door with fanlight over. Concave hipped verandah with timber posts, lattice work and horizontal tiimber boarding to verandah. Corrugated iron lean-to at rear. Dressed stone chimney, scalloped barge board.

Report Text:

REFERENCES:

Verbal:

PHOTOGRAPHS: Slide No Film No : 21 Negative No: 8

Condition: Well Kept

South Australian Heritage Act 1978-80:

Item No. : NAR:010

ITEM NAME: Weatherboard Cottage

Former or other names:

LOCATION:

TYPE OF ITEM:

Address: Jenkins Terrace,

Description: Cottage

Naracoorte

Subject: 2.02

Allotment:

Period:

Section

Date:

Hundred : Naracoorte

Architect:

County : Robe Builder:

L. G. A. : Naracoorte

S. H. P. Region: 6

STATUS State Heritage List: National Estate

A.M.G., Ref. Z: 54 N: 5909880

National Trust

E: 477680

Date: 1983

HERITAGE SIGNIFICANCE

RECOMMENDATION: Local

Description:

Weatherboard construction with corrugated galvanized iron M-shaped gable ended roof and hipped verandah. Stone chimneys. Double hung sash windows. Symmetrical front elevation.

Report Text:

REFERENCES:

Verbal:

PHOTOGRAPHS:

Slide No : 6/12 Film No : 4 Negative No: 21

Item No. : NAR:011

ITEM NAME: Homestead, "Moy Hall"

Former or other names:

TYPE OF ITEM: LOCATION:

Description: Homestead Address: Moy Hall Road

Subject: 4.01

Period: 1860-1880 Allotment:

Condition: Fair Section : Date: 1867

Hundred : Robertson Architect:

: Robe County Builder: Henry Smith and Thomas Agar L.G.A. : Naracoorte

S. H. P. Region: 6 STATUS State Heritage List:

A.M.G., Ref. Z: 54 N: 5898500 National Estate E: 470600 National Trust

HERITAGE SIGNIFICANCE

RECOMMENDATION: State

Description:

Random coursed stonework with sandstone quoins. Corrugated galvanized iron hipped roof and hipped two storey verandah. Extensive single storey additions to rear of two storey section. Pressed metal two storey lift well adjacent to northern end of verandah. The stonework of the house is painted white with yellow and green painted woodwork. Three weatherboard cottages within the back garden precincts, one with stone chimney.

The station was founded by Alexander Stewart, but would seem to have been named by its second owner William MacIntosh, after the seat of the MacIntoshs in Scotland. In 1860 it was bought by William Robertson, a close relative of the "Struan" Robertsons. The two properties were renowned for their social and sporting acitivities. The homestead was built of sandstone from a quarry on the northern side of Naracoorte, and soon after its opening in 1867, allegedly saw Australia's first coursing event. The station was once described as 'the best station, for its size, north of Mount Gambier.' (R. Cockburn). On William Robertson's death in 1897, "Moy Hall" passed to Miss Annie Robertson, for whom the lift well was installed when she was elderly and infirm. Report Text:

REFERENCES: R. Cockburn, "Pastoral Pioneers" Vol. I pp. 166, 167, 203 J. Murdoch & H. Parker, "History of Naracoorte" p. 56

Verbal: Mr. C. Copping

PHOTOGRAPHS:

Slide No : 6/26 Film No : 4 Negative No: 32



Item No. : NAR:012 ITEM NAME: Town Hall

Former or other names: Institute

LOCATION:

Address: Smith Street,

Naracoorte

Allotment:

Section :

Hundred : Naracoorte

County : Robe

L.G.A. : Naracoorte

S. H. P. Region: 6

A.M.G., Ref. Z: 54 N: 5909840

E: 476940

TYPE OF ITEM:

Description: Meeting Rooms

Subject: 2.06 Period: 1860-1880

Date: 1876 - Condition: Well Kept

Architect: Builder:

STATUS State Heritage List:

National Estate

National Trust : Classified

HERITAGE SIGNIFICANCE

RECOMMENDATION: State

Description:

Painted random coursed limestone (front elevation) with dressed quoins and surrounds. Quoins stepped around openings. Ground floor opening have semicircular openings, whilst first floor are square headed. Windows on ground floor are bi-partite and doors have semicircular fanlights. First floor have double hung sash windows. Parapet wall has Italianate balusters. Corrugated galvanized roof behind parapet. Triangular pediment along parapet above main entrance. Small porch with stone overhanging parapet wall above secondary entrance.

The Foundation Stone of the Institute was laid in 1876 by John Robertson, of Struan, and the first part of the building (ground floor reading room and library) was opened in the same year. A few months later, the first floor Hall was opened. The cost of the project was 1,500 pounds, of which 500 pounds was a Government subsidy. In 1878 a stage was built in the Hall and in 1897 an earthquake caused the ceiling and parapet to collapse. In 1913-14 a new hall was built on the land adjacent to the western side of the building.

Report Text:

REFERENCES: J. Murdoch & H. Parker, "History of Naracoorte" pp. 140-142 National Trust of South Australia Notes - File No. 532

Verbal:

PHOTOGRAPHS:

Slide No : 6/9
Film No : 4
Negative No: 15

Archival No: B1388 (1923) B10019 (1879)

DANVERS ARCHITECTS Date: 1983



REGION 6 : SOUTH EAST

Item No. : NAR:)13

ITEM NAME: Homestead, "Lake Roy"

Former or other names:

LOCATION:

TYPE OF ITEM:

Address: off Naracoorte-Keith

Description: Homestead

Road

Subject: 4.01

Allotment:

Period: 1900-1915 Condition: Well Kept

Section :

Date: 1908

Hundred : Glen Roy

Architect:

County : MacDonnell

Builder:

L. G. A. : Naracoorte S.H.P. Region: 6

STATUS State Heritage List:

A.M.G., Ref. Z: 54 N: 5933000

National Estate

E: 460150

National Trust

HERITAGE SIGNIFICANCE

RECOMMENDATION: State

Description:

Random coursed sandstone with dressed limestone quoins. Corrugated galvanized iron hipped roof extending into verandahs. Tower, over main entrance, with pressed metal clad spire and upper open deck. Small parapet wall adjacent to tower with crenallations. Enclosed conservatory at rear and sunken billiard room below sitting room, with light wells. Verandah has timber brackets and tiled floor. Bay windows on north and east elevations. Interior rooms at rear, adjacent to kitchen, recently altered into large family/living area. Garden has circular driveway and fountain pond.

"Padthaway" and "Lake Roy" Stations were being run in tandem by the Lawson family. "Lake Roy" homestead was built for Alan Bell Lawson while his mother was still alive at "Padthaway". It became the headquarters of the two stations.

Report Text:

REFERENCES:

Verbal: Mr. & Mrs. A. Lawson

PHOTOGRAPHS:

Slide No : 3/24 Film No : 3 Negative No: 32



REGION 6 : SOUTH EAST

Item No. : NAR:014

ITEM NAME: St. Andrew's Presbyterian Church

Former or other names:

LOCATION:

Address: Church Street,

Naracoorte

Allotment: 7A

Section :

: Naracoorte **Hundred**

County : Robe

: Naracoorte L. G. A.

S. H. P. Region: 6

A.M.G., Ref. Z: 54 N: 5909550

E: 476900

TYPE OF ITEM:

Description: Church

Subject: 2.05

Period: 1860-1880

Date: 1874

Condition: Well Kept

Architect: Builder:

STATUS State Heritage List: Registered

: Listed National Estate

National Trust : Classified

HERITAGE SIGNIFICANCE

RECOMMENDATION: State

Description:

Random coursed stonework with stone quoins and dressed surrounds. Steeply pitched slate roof. Flat sheet iron clad spire (30.00 metres high). Pointed arched Gothic stained glass windows. Entrance porch has red dolomite columns. Small butresses top spire and east elevation. Typical Gothic style church with Gothic detailing top windows and doors.

Known at first, like its predecessor of 1858, as 'The Kirk'. Benefitted much from the generosity of the Robertsons. Building restored in the mid-1950's, after the steeple had been condemned.

Report Text:

REFERENCES: Rev. R.W. MacLean, "The Story of the First One Hundred Years' J. Murdoch & H. Parker, "History of Naracoorte" pp. 134, 135

Verbal:

PHOTOGRAPHS:

Slide No : 6/6 : 4 21 Film No Negative No: 14 1

Archival No: B8944 (c.1898)

B8945 (c. 1898) B10825 (187-)

DANVERS ARCHITECTS Date: 1983



REGION 6 : SOUTH EAST

South Australian Heritage Act 1978-80:

Item No. : NAR:015

ITEM NAME: Disused General Store, 'Beehive Corner'

Former or other names: Russ' Store/Limbert's Central Store

TYPE OF ITEM: LOCATION:

Address: MacDonnell Street. Description: Shop Subject: 4.06 Naracoorte

Period: 1860-1880

Allotment:

Section Date: 1870's Condition: Dilapidated

Hundred : Naracoorte Architect: Builder: County : Robe

: Naracoorte L. G. A.

S. H. P. Region: 6 STATUS State Heritage List: A.M.G., Ref. Z: 54 N: 5909440 National Estate

E: 476320 National Trust : Recorded

HERITAGE SIGNIFICANCE

RECOMMENDATION: Local

Description:

Building divided into two distinct sections.

West Section - Random coursed limestone with dressed surrounds to windows and door. Corrugated galvanized iron hipped roof. Rendered stonework to a height of about 1.00 metre. Door has fanlight and sidelights. Double hung sash windows.

East Section - Random coursed limestone side walls with asbestos cement infill panel on front elevation. Elaborate parapet with Italianate balusters and central parapet arch with stone urn on a stepped pedestal. Double hung sash windows in asbestos cement infill panel. Corrugated galvanized iron hipped roof behind parapet wall.

Both the west and east section have symmetrical fron elevations.

Built by A. Limbert in the early 1870's. In this century it was the 'Rivoli Cinema'.

Report Text:

REFERENCES: National Trust of South Australia Notes - File Nos. 566 & 634 J. Murdoch and H. Parker, "History of Naracoorte" p. 19

Verbal:

PHOTOGRAPHS:

: 6/16, 17 Slide No

Film No : 4 Negative No: 25



South Australian REGION 6 : Heritage Act 1978-80: SOUTH EAST

Item No. : NAR:016

ITEM NAME: Homestead, "Wrattonbully"

Former or other names:

LOCATION:

Address: near Wrattonbully

Allotment:

Section :

Hundred : Joanna County : Robe

L.G.A. : Naracoorte

S. H. P. Region: 6

A.M.G., Ref. Z: 54 N: 5886050

E: 496250

TYPE OF ITEM:

Description: Homestead

Subject: 4.01

Period:

Date: Condition: Well Kept

Architect: Builder:

STATUS State Heritage List:

National Estate
National Trust

HERITAGE SIGNIFICANCE

RECOMMENDATION: State

Description:

Old section of random coursed rubble with renewed metal framed windows and timber framed doorway., with sidelights and fanlight. Newer section is more elaborate with hexagonal bay windows, double curved corrugated iron verandah roof with cast iron lacework between corbelled timber posts. Stone corbels to corners and stucco surrounds to doors and windows.

"Wrattonbully" was allied to "Struan". Some time after the death of John Robertson in 1880, the estate was divided among his children, "Wrattonbully" going to his third son James, who held it till 1927. The front, and later, part of the homestead, had '1896' written over a door.

Report Text:

REFERENCES: J. Murdoch and H. Parker, "History of Naracocorte" p. 51

Verbal: Neil Davies

PHOTOGRAPHS: Slide No :

Film No : 21 Negative No: 11,12



REGION 6 : SOUTH EAST

Item No. : NAR:017

ITEM NAME: Shearing Shed & Outbuildings, "Wrattonbully"

Former or other names:

LOCATION:

Address: near Wrattonbully

Allotment:

Section :

Hundred : Joanna County : Robe

L.G.A. : Naracoorte

S. H. P. Region: 6

A.M.G., Ref. Z: 54 N: 5886050

E: 496250

TYPE OF ITEM:

Description: Shearing Shed

Subject: 4.01

Period:

Date:

e: Condition: Ruins

Architect: Builder:

STATUS State Heritage List:

National Estate : National Trust :

HERITAGE SIGNIFICANCE

RECOMMENDATION: State

Description:

Shearing Shed - Hipped roofed building with random rubble walls, 9-paned and louvred windows, semicircular arched doorway at end.

Half of roof removed and most of internal timbers for use

in newly built woolshed.

Outbuilding - Hipped roof with ventilated ridge and regular openings to

stone walls.

The woolshed has graffiti back to 1870. It lost its roof in a storm of March, 1983, and was immediately plundered for a new woolshed. Refer to :NAR:016:401.

Report Text:

REFERENCES: J. Murdoch and H. Parker, "History of Naracoorte" p. 51

Verbal: Neil Davies

PHOTOGRAPHS: Slide No :

Film No : 21 Negative No: 10,13

Archival No:

DANVERS ARCHITECTS Date: 1983



Condition: Dilapidated

South Australian Heritage Act 1978-80:

Item No. : NAR:018

ITEM NAME: Shearers' Quarters, "Wrattonbully"

Former or other names:

LOCATION:

TYPE OF ITEM:

Address: near Wrattonbully

Description: Outbuilding

Subject: 4.01

Period:

Builder:

Allotment: Section

L. G. A.

Date:

Hundred : Joanna Architect:

County : Robe

: Naracoorte

S. H. P. Region: 6

A.M.G., Ref. Z: 54 N: 5886050

E: 496250

STATUS State Heritage List:

National Estate

National Trust

HERITAGE SIGNIFICANCE

RECOMMENDATION: State

Description:

Two storey squared rubble sheaers' quarters with solid chimney to one en (upper section rebuilt?). Segmental arched windows with keystones over six-paned sash windows at ground level and four-paned casement windows to upper storey. Six paned fanlight over ledge and brace door. Stone and asbestos cement lean-to.

Refer to : NAR:016:401.

Report Text:

REFERENCES: J. Murdoch & H. Parker, "History of Naracoorte" p. 51

Date: 1983

Verbal: Neil Davies

PHOTOGRAPHS: Slide No : Film No : 21 Negative No: 14



REGION 6 : SOUTH EAST

Item No. : NAR:019

ITEM NAME: Naracoorte Hospital

Former or other names:

LOCATION:

Address: Jenkins Terrace,

Naracoorte

Allotment:

Section : c

Hundred : Naracoorte

County : Robe

L.G.A. : Naracoorte

S. H. P. Region: 6

A.M.G., Ref. Z: 54 N: 5908600

E: 477080

TYPE OF ITEM:

Description: Hospital

Subject: 2.03

Period: 1860-1880

Date: 1879 Condition: Well Kept

Architect: H. Trenter

Builder: Malcolm, Platt and Campbell

STATUS State Heritage List:

National Estate :

National Trust : Recorded

HERITAGE SIGNIFICANCE

RECOMMENDATION: Local

Description:

Random coursed sandstone with undressed stone quoins. Corrugated galvanized iron gable ended roof and concave verandah along the west elevation. Verandah is supported on timber colomuns with lacework. Adjacent to main entrance verandah has a shallow gable with finial. The west elevation was symmetrical before additions were added to the northern end (Besser block wing) and southern end. Main roof gables have pediment above verandah roof line, coinciding with the windows and pediment above front door. Double hung sash windows. Dressed stone chimneys.

In 1877 the State Government presented a 20 acre (8.00 hectare) site and 500 pounds to subsidize the building of a hospital in Naracoorte. A prize was offered for the best architectural design and this was won by H. Trenter. The Foundation Stone was laid by Mrs. John Robertson on February 16th., 1878 and by April 1st., 1879 the building was completed but remained empty for two years until an accident ward was established. There have been a whole complex of buildings added to the site over the years.

Report Text:

REFERENCES: J. Murdoch & H. Parker, "History of Naracoorte" pp. 106-110

Verbal:

PHOTOGRAPHS:

Slide No : 6/11 Film No : 4

Negative No: 19,20

Archival No: B9357 (187-)

B10017 (187-) B15860 (n.d.)

DANVERS ARCHITECTS Date: 1983



REGION 6 : SOUTH EAST

Item No. : NAR:020

ITEM NAME: St. Thomas Aquinas Roman Catholic Church

Former or other names:

LOCATION:

Address: off Gordon Street,

Naracoorte

Allotment:

Section :

Hundred : Naracoorte

County : Robe

L.G.A. : Naracoorte

S. H. P. Region: 6

A.M.G., Ref. Z: 54 N: 5909680

E: 477140

TYPE OF ITEM:

Description: Church

Subject: 2.05 Period: 1937

P61100: 132

Date: 1937 Condition: Well Kept

Architect: Builder:

STATUS State Heritage List:

National Estate

National Trust : Recorded

HERITAGE SIGNIFICANCE

RECOMMENDATION: Local

Description:

Random coursed rock-faced limestone with red tiled gable ended roof. Buttresses and semicircular arched windoiws along side elevations. Small porch adjacent to front elevation with a porch towards the left hand end of side elevation. Elegant rose window above porch on front elevation.

Report Text:

REFERENCES: National Trust of South Australia Notes - File No. 540

Date: 1983

Verbal:

PHOTOGRAPHS:

Slide No : 6/4,5

Film No : 4

Negative No: 13



REGION 6 : SOUTH EAST

Item No. : NAR:021

ITEM NAME: Old District Council Chambers

Former or other names:

LOCATION:

TYPE OF ITEM:

Address: Junction of Ormerod & Description: Council Offices

McRae Sts., Naracoorte Subject: 3.03

Section :

Period: 1880-1890

Date: 1884 Condition: Well Kept

Hundred : Naracoorte

Architect:

: Robe County

Builder:

L.G.A. : Naracoorte

S. H. P. Region: 6

STATUS State Heritage List:

A.M.G., Ref. Z: 54 N: 5909860

National Estate

E: 476820

National Trust : Recorded

HERITAGE SIGNIFICANCE

RECOMMENDATION: State

Description:

Painted random coursed limestone with painted dressed quoins to corners and openings. Corrugated galvanized iron gable ended roof. Semicircular arched windows and door with stepped quoins. Door has semicircular fanlight. Double hung sash windows. The two plane trees outside the front elevation were planted to commemorate the Coronaation of King Edward VII.

The District Council of Naracoorte was proclaimed in 1870. Meetings were held in William MacIntosh's office, and then in the Institute. Council Chambers were built in 1884, in a time of prosperity. The Chamber 'although reduced in size by later alterations, was a gracious and lovely room' (J. Murdoch and H. Parker). In 1957-58 extensions were made.

Report Text:

REFERENCES: J. Murdoch & H. Parker, "History of Naracoorte" pp. 20, 119

Date: 1983

Verbal:

PHOTOGRAPHS:

Slide No : 3/36 Film No

Negative No: 9



REGION 6 : SOUTH EAST

Item No. : NAR:022

ITEM NAME: National Trust Museum
Former or other names: Public School

LOCATION:

Address: Rolland Street,

Naracoorte

Allotment: Section :

Hundred : Naracoorte

County : Robe

L.G.A. : Naracoorte

S. H. P. Region: 6

A.M.G., Ref. Z: 54 N: 5909700

E: 477320

TYPE OF ITEM:

Description: School

Subject: 2.06

Period: 1860-1880

Date: 1879 Condition: Well Kept Architect: Col. Arch. - Edward J. Woods

Builder: Thomas Campbell

STATUS State Heritage List:

National Estate

National Trust : Recorded

HERITAGE SIGNIFICANCE

RECOMMENDATION: State

Description:

Random coursed stonework with stone quoins to windows, doors and corners. Corrugated galvanized iron hipped and half hipped roof. Tall thin pointed arched windows in gabled front, below half hipped roof, also double hung sash windows on other section of front elevation.

Designed to accommodate 80 pupils. Additional rooms were built in 1896, and in 1913 the school was completely remodelled and enlarged.

Report Text:

REFERENCES: J. Murdoch & H. Parker, "History of Naracoorte" p. 100 National Trust of South Australia Notes - File No. 528

Verbal:

PHOTOGRAPHS:

Slide No : 6/7 Film No : 4 Negative No: 16

Archival No: B8946 (c. 1881)

Item No. : NAR:023

ITEM NAME: Commercial Hotel

Former or other names: Bushman's Arms

LOCATION:

TYPE OF ITEM:

Address: Cnr. of Robertson &

Description: Hotel

McRae Sts., Naracoorte Subject: 4.06

Allotment:

Period: 1860-1880

Section :

Hundred : Naracoorte

Date: c. 1861

Builder: Henry Smith and Thomas Agar

County : Robe Architect:

: Naracoorte L. G. A.

STATUS State Heritage List:

S. H. P. Region: 6

National Estate

A.M.G., Ref. Z: 54 N: 5909680

National Trust

: Recorded

Condition: Well Kept

E: 476920

RECOMMENDATION: Local

HERITAGE SIGNIFICANCE

Description:

Painted rendered stonework with dressed stone surrounds and quoins. Corrugated galvanized iron hipped roof and raked verandah on north elevation. Double hung sash windows on ground and first floor levels. Built in several stages.

The first licence was granted in 1861 and the hotel was then known as the 'Bushman's Arms'. It was a single storey building, built and operated by Henry Smith and Thomas Agar. They later rebuilt the hotel in a more elaborate style and renamed it the 'Commercial Hotel'. Side wings were later added to either side of the hotel and a second storey was added in 1900.

Report Text:

REFERENCES: J. Murdoch & H. Parker, "History of Naracoorte" p. 76 National Trust of South Australia Notes - File No. 551

Verbal:

PHOTOGRAPHS:

Slide No : 6/2 Film No : 4 Negative No: 11

Archival No: B8933 (1875-77)

B8974 (1875-77)

B8996 (1875-77)

DANVERS ARCHITECTS Date: 1983



REGION 6 : SOUTH EAST

South Australian Heritage Act 1978-80:

Item No. : NAR:024

ITEM NAME: St. Paul's Church of England

Former or other names:

LOCATION: TYPE OF ITEM:

Address: Junction of Gordon & Description: Church

Laurie Sts., NaracoorteSubject: 2.05

Allotment: Period: 1860-1880

Section : Date: 1880 Condition: Well Kept

Hundred : Naracoorte Architect:

County : Robe Builder: John Lobban

L.G.A. : Naracoorte

S.H.P. Region: 6 STATUS State Heritage List:

A.M.G., Ref. Z: 54 N: 5909680 National Estate :

E: 477180 National Trust : Recorded

HERITAGE SIGNIFICANCE

RECOMMENDATION: State

Description:

Random coursed stonework with dressed light stone quoins. Corrugated galvanized iron gable ended roof. Square bell tower and entrance porch with crenallated parapet wall and stone string course. Pointed arched Gothic stained glass windows along side elevation with small transcept at rear of building.

The Foundation Stone of the church was laid by Thomas D. Seymour on May 29th., 1880 and the first service was conducted in late October of 1880. The church was consecrated on June 14th., 1883, by the Bishop of Adelaide, Rev. G.W. Kennion. In the late 1960's sympathetic extensions were made using stones from about 14 old buildings that had been demolished in the district.

Report Text:

REFERENCES: J. Murdoch & H. Parker, "History of Naracoorte" pp. 136, 137
National Trust of South Australia Notes - File No. 541

Verbal:

PHOTOGRAPHS:

Slide No : 6/3 Film No : 4 Negative No: 12



REGION 6 : SOUTH EAST

Item No. : NAR:025

ITEM NAME: Weatherboard Cottage

Former or other names:

LOCATION:

Address: 22 Hinckley Street,

Naracoorte

Allotment:

Section

Hundred : Naracoorte

County : Robe

L. G. A. : Naracoorte

S. H. P. Region: 6

A.M.G., Ref. Z: 54 N: 5909820

E: 477560

TYPE OF ITEM:

Description: Cottage

Subject: 2.02

Period:

Date:

Condition: Well Kept

Architect: Builder:

STATUS State Heritage List:

National Estate

National Trust : Recorded

HERITAGE SIGNIFICANCE

RECOMMENDATION: Local

Description:

Weatherboard construction with corrugated galvanized iron gable ended roof and raked verandah. Front elevation has one double hung sash window and one larger sliding window. Stone chimney on side elevation.

Report Text:

REFERENCES:

Verbal:

PHOTOGRAPHS:

Slide No : 6/14

Negative No: 23

Film No

: 4

Date: 1983



Item No. : NAR:026

ITEM NAME: Homestead, "Hynam"

Former or other names:

LOCATION:

TYPE OF ITEM:

Address: Naracoorte-Hynam Road Description: Homestead

Subject: 4.01

Period: 1860-1880

Date: Pre 1866 Condition: Well Kept

Architect:

Builder:

Allotment: Section :

L.G.A.

Hundred : Jessie County : Robe

: Naracoorte

S. H. P. Region: 6

A.M.G., Ref. Z: 54 N: 5911800

E: 486700

STATUS State Heritage List:

National Estate

National Trust : Recorded

HERITAGE SIGNIFICANCE

RECOMMENDATION: Local

Description:

Random coursed limestone and stone quoins. Red tiled hipped roof with painted corrugated galvanized iron hipped verandah. Double hung sash windows, and some bay windows. Dressed stone chinmeys.

The original owners were Adam Smith, John Oliver and William Brown. Adam Smith took up residence on the property in 1846 and (following the death of Brown in 1845) Smith and Oliver had formed a partnership which lasted until 1850, when Oliver took up "Morambro" and Smith became the sole owner of "Hynam". "Hynam" remained in the ownership of the Smith family until 1909, when the State Government bought the land for closer settlement, but the homestead portion remained in the family.

Report Text:

REFERENCES: J. Murdoch & H. Parker, "History of Naracoorte" pp. 53, 54 National Trust of South Australia Notes - File No. 536

Verbal:

PHOTOGRAPHS:

Slide No : 3/25

Film No : 3

Negative No: 33



Item No. : NAR:027

ITEM NAME: Shearing Shed, "Hynam"

Former or other names:

LOCATION:

Address: Naracoorte-Hynam Rd.,

Hynam

Allotment: Section :

Hundred : Jessie : Robe County

L.G.A. : Naracoorte

S. H. P. Region: 6

A.M.G., Ref. Z: 54 N: 5911650

E: 486650

TYPE OF ITEM:

Description: Shearing Shed

Subject: 4.01

Period: 1860-1880

Date: Pre 1866 Condition: Well Kept

Architect: Builder:

STATUS State Heritage List: Rejected

National Estate : Listed National Trust : Classified

HERITAGE SIGNIFICANCE

RECOMMENDATION: State

Description:

Random rubble stonework with dressed stonne quoins at corners and openings. Stone lintels over openings. Corrugated galvanized iron hipped roof with timber trusses and timber columns supporting the trusses. Arched door adjacent to wool room. Multi-paned windows with multi-paned fanlights. Interior has exposed stone walls with timber floors.

Adam Smith took up land in the Hynam district in 1846 and became one of the founders of the town of Naracoorte. The shearing shed was built before 1866, when a travelling reporter from "The Register" mentioned it. "Hynam" has remained in the Smith family for five generations and they are the present owners.

Report Text:

REFERENCES: J. Murdoch & H. Parker. "History of Naracoorte" pp. 53, 54 State Heritage Unit Item Evaluation Sheet - No. 6532-10158

Verbal:

PHOTOGRAPHS:

Slide No : 3/26 Film No : 3 Negative No: 34



Item No. : NAR:028 ITEM NAME: Cottage Former or other names:

LOCATION:

Address: Elderslie Road,

near Naracoorte

Allotment:

Section :

Hundred : Naracoorte

County : Robe

L.G.A. : Naracoorte

S. H. P. Region: 6

A.M.G., Ref. Z: 54 N: 5908500

E: 481000

Date: 1983

TYPE OF ITEM:

Description: Cottage

Subject: 2.02

Period:

Date: Condition: Dilapidated

Architect: Builder:

STATUS State Heritage List:

National Estate

National Trust : Filed

HERITAGE SIGNIFICANCE

RECOMMENDATION: Local

Description:

Double fronted squared rubble cottage with double paned sash windows and three-paned casement windows at rear. Squared stone chimney to gabled end of roof, coping and string course to front parapet wall. Raked verandah roof with scalloped barge, timber rail between posts with asbestos cement infill. Similar cottage corner to corner at rear.

Report Text:

REFERENCES:

Verbal:

PHOTOGRAPHS: Slide No : Film No : 21 Negative No: 9

REGION 6 : SOUTH EAST

South Australian Heritage Act 1978-80:

Item No. : NAR:029

ITEM NAME: Weatherboard House

Former or other names:

LOCATION:

Address: 15 Jenkins Terrace.

Naracoorte

Allotment:

Section

Hundred : Naracoorte

County : Robe

: Naracoorte L. G. A.

S. H. P. Region: 6

A.M.G., Ref. Z: 54 N: 5909940

E: 477700

TYPE OF ITEM:

Description: House

Subject: 2.02

Period:

Date:

Condition: Well Kept

Architect:

Builder:

STATUS State Heritage List:

National Estate

National Trust

HERITAGE SIGNIFICANCE

RECOMMENDATION: Local

Description:

Weatherboard construction with corrugated galvanized iron hipped roof and hipped verandah returning down both sides of the building. Double hung sash windows. Stone chimneys. Symmetrical front elevation.

Report Text:

REFERENCES:

Verbal:

PHOTOGRAPHS:

Slide No : 6/13 Film No : 4

Negative No: 22

Archival No:

DANVERS ARCHITECTS Date: 1983

Item No. : NAR:030

ITEM NAME: Derelict Homestead, "Binnum"

Former or other names:

LOCATION:

Address: off Binnum-Frances

Road, near Binnum

Allotment:

Section :

Hundred : Binnum
County : MacDonnell
L.G.A. : Naracoorte

S. H. P. Region: 6

A.M.G., Ref. Z: 54 N: 5928850

E: 492950

TYPE OF ITEM:

Description: Homestead

Subject: 4.01

Period: 1860-1880

Date: c. 1860 Condition: Ruins

Architect: Builder:

STATUS State Heritage List:

National Estate

National Trust : Filed

HERITAGE SIGNIFICANCE

RECOMMENDATION: State

Description:

Derelict building comprising of brick, stone and timber walls. Collapsed corrugated galvanized iron roof with timber shingles under roof. Stone and circular brick chimneys. Pointed arched doorways. Weatherboard section still relatively intact with corrugated galvanized iron hipped roof and casement windows.

"Binnum" Station was part of the holdings, on both sides of the border, of the 'swell squatter' Henry Jones and his brother Derwas. They reached the area about 1844, and later prospered by selling stock to the Ballaral diggings. Henry married in the 1850's the cultivated Frances. 'He lavished every luxury upon [her] ... She had a new home, built from bricks made from swamp clay of the property [an unsuitable material], the timber also being sawn on the place. Both the interior and exterior were finished in imported cedar.' (J. Murdoch and H. Parker) "Binnum" was known throughout South Australia and Victoria for its hospitality. Henry succumbed to his debts in the mid-1870's and lost the property.

Report Text:

REFERENCES: R. Cockburn, "Pastoral Pioneers" Vol. II pp. 30, 31

J. Murdoch and H. Parker, "History of Naracoorte" pp. 60-63

Verbal:

PHOTOGRAPHS:

Slide No : 2/20

Film No : 5

Negative No: 2



REGION 6 : SOUTH EAST

Item No. : NAR:031

ITEM NAME: Shearing Shed

Former or other names: Shearing Shed, "Binnum"

LOCATION:

TYPE OF ITEM:

Address: off Binnum-Frances

Description: Shearing Shed

Road, near Binnum

Subject: 4.01

Allotment:

Section :

Date: Condition: Fair

Hundred : Binnum County : MacDonnell Architect: Builder:

Period:

L.G.A. : Naracoorte

S. H. P. Region: 6

STATUS State Heritage List:
National Estate:

A.M.G., Ref. Z: 54 N: 5929150

National Trust

E: 493250

RECOMMENDATION: State

HERITAGE SIGNIFICANCE

Description:
Random rubble stonework with block stone quoins and some pointing.
Corrugated galvanized iron M-shaped roof. Two storey wool room - to suit double height woolpress (Random rubble stonework with corrugated galvanized iron gable ened roof). Multi-paned hopper windows and some

windows with wooden louvres. Arched stonework over openings.

The curiosities of the woolshed may also reflect the taste of Henry and Frances Jones.

Report Text:

REFERENCES: R. Cockburn, "Pastoral Pioneers" Vol. II pp. 30, 31

Date: 1983

J. Murdoch and H. Parker, "History of Naracoorte" pp. 60-63

Verbal:

PHOTOGRAPHS:

Slide No : 2/19

Film No : 5

Negative No: 3



REGION 6 : SOUTH EAST

Item No. : NAR:032

ITEM NAME: Anglican Rectory

Former or other names:

LOCATION:

Address: Rectory Place,

Naracoorte

Allotment:

Section

Hund red : Naracoorte

County : Robe

L. G. A. : Naracoorte

S.H.P. Region: 6

A.M.G., Ref. Z: 54 N: 5909500

E: 477860

TYPE OF ITEM:

Description: House

Subject: 2.05

Period:

Date:

Condition: Well Kept

Architect: Builder:

STATUS State Heritage List:

National Estate

National Trust : Filed

HERITAGE SIGNIFICANCE

RECOMMENDATION: Local

Description:

Random rubble stonework with dressed stone quoins and plinth. Corrugated galvanized iron hipped and gable ended roof and concave verandah. Gable end has a triangular section of stucco and half timbering. Double hung sash windows and dressed stone chimneys.

Report Text:

REFERENCES:

Verbal:

PHOTOGRAPHS:

Slide No : 6/8

Film No : 4

Negative No: 17



REGION 6 : SOUTH EAST

Item No. : NAR:033

ITEM NAME: Naracoorte Clinic

Former or other names: 'Buona Vista'

LOCATION:

TYPE OF

Address: Jenkins Terrace,

Naracoorte

Allotment:

Section :

Hundred : Naracoorte

County : Robe

L.G.A. : Naracoorte

S. H. P. Region: 6

A.M.G., Ref. Z: 54 N: 5909220

E: 477300

TYPE OF ITEM:

Description: House

Subject: 2.07

Period: 1880-1890

Date: c. 1880's Condition: Well Kept

Architect: T.H. Smeaton

Builder:

STATUS State Heritage List:

National Estate :

National Trust : Filed

HERITAGE SIGNIFICANCE

RECOMMENDATION: Local

Description:

Random coursed stonework with dressed stone quoins and surrounds.

Corrugated galvanized iron gable ended roof with bull nose verandah.

Verandah has elegant lacework. Double hung sash windows and corner bay window. Gable ends have triangular stuccoed sections. Dressed stone chimneys.

Built for Alexander Wallace, who arrived in Naracoorte in 1885 to found a law firm.

Report Text:

REFERENCES: J. Murdoch & H. Parker, "History of Naracoorte" p. 80 "Cyclopedia of South Australia" Vol. II p. 976

Verbal:

PHOTOGRAPHS:

Slide No : 6/10

Film No : 4

Negative No: 18



Item No. : NAR:034

ITEM NAME: Homestead, "Morambro"

Former or other names:

LOCATION:

TYPE OF ITEM:

Address: off Naracoorte-Keith

Subject: 4.01

Road

Period:

Allotment: Section :

Date:

Condition: Well Kept

Hundred : Glen Roy County : MacDonnell

Architect: Builder:

L. G. A. : Naracoorte

S. H. P. Region: 6

STATUS State Heritage List: National Estate :

A.M.G., Ref. Z: 54 N: 5928600 E: 463300

National Trust : Recorded

HERITAGE SIGNIFICANCE

RECOMMENDATION: State

Description: Homestead

Description:

Random coursed stonework with vermiculated quoins. Corrugated galvanized iron hipped roof and hipped return verandah. Intricate and elegant lacework to verandah. Large bay windows to drawing room and dining room. Double hung sash windows and dressed stone chimneys. Front part of the house is basically divided into a wide entrance hall and two large rooms (drawing room and dining room) running perpendicular to each other. The rear section of the house is of much simpler design Behind the house is the maids' quarters - a simple random rubble stone building with a corrugated galvanized iron gable ended roof extending into a raked verandah and casement windows.

"Morambro" was taken up by Sanders and Pepperel in 1845 and by the early 1870's the lease was held by the Olivers. The property was sold in 1876 to Hutchison and Dunn, when it consisted of 29,000 acres (11,750 hectares) of freehold land, and 97,000 acres (39,250 hectares) of leasehold land. In 1903 the 'Morambro Syndicate' from Millicent made a huge profit speculating in the Station's land. The larger, and later, part of the homestead was perhaps built in 1905. Report Text:

REFERENCES: R. Cockburn, "Pastoral Pioneers" I pp. 170,199 II p. 87 J. Murdoch & H. Parker, "History of Naracoorte" p. 57

Verbal: Mrs. B.B. Sandow

PHOTOGRAPHS:

Slide No : 3/21, 22

Film No : 3

Negative No: 29,30



REGION 6 : SOUTH EAST

Item No. : NAR:035

ITEM NAME: Shearing Shed, "Morambro"

Former or other names:

LOCATION:

Address: off Naracoorte-Keith

Road

Allotment:

Section

Hundred : Glen Roy County : MacDonnell L.G.A. : Naracoorte

S. H. P. Region: 6

A.M.G., Ref. Z: 54 N: 5928600

E: 463600

TYPE OF ITEM:

Description: Shearing Shed

Subject: 4.01

Period:

Date:

Condition: Well Kept

Architect:

Builder:

STATUS State Heritage List:

National Estate

National Trust

HERITAGE SIGNIFICANCE

RECOMMENDATION: State

Description:

Random rubble stonework with stone quoins. Corrugated galvanized iron hipped and skillion roof. Timber lintels over openings. Semicircular arched door adjacent to wool room in the tail of the 'T'. Timber framing to sheep outlets.

Refer to : NAR: 034:401.

Report Text:

REFERENCES: R. Cockburn, "Pastoral Pioneers" I pp. 170, 199 II p. 87 J. Murdoch and H. Parker, "History of Naracoorte" p. 57

Verbal: Mrs. B.B. Sandow

PHOTOGRAPHS:

Slide No : 3/23 Film No : 3

Negative No: 31



Item No. : NAR:036

ITEM NAME: Naracoorte Hotel

Former or other names:

LOCATION:

Address: Ormerod Street,

Naracoorte

Allotment:

Section

Hundred : Naracoorte

County : Robe

: Naracoorte L. G. A.

S. H. P. Region: 6

A.M.G., Ref. Z: 54 N: 5909920

E: 477060

TYPE OF ITEM:

Description: Hotel

Subject: 4.06

Period:

Date:

Condition: Well Kept

Architect: Builder:

STATUS State Heritage List:

National Estate

: Filed National Trust

HERITAGE SIGNIFICANCE

RECOMMENDATION: Local

Description:

Painted random coursed stonework with white painted quoins to windows. Corrugated galvanized iron gable ended roof and raked two storey verandal with small gables. First floor balcony on front elevation has iron balustrading. Double hung sash windows and dressed stone chimneys. Built in several sections.

Original licence granted in 1850 under the name of the "Merino Inn', wit William MacIntosh as landlord till 1854. Following a succession of landlords, the hotel/inn was empty from 1864 to 1868, when Mrs. MacDonald took it over and renamed the hotel/inn the 'Naracoorte Hotel'. At about this time several additions were built, including a two storey section at the rear and assembly rooms. The front portion of the hotel was rebuilt in the 1880's, under the ownership of Fred Harris, and in 1904 the second storey was added to the front elevation.

Report Text:

REFERENCES: J. Murdoch & H. Parker, "History of Naracoorte" pp. 75, 76

Verbal:

PHOTOGRAPHS:

Slide No : 3/34

Film No : 4

Negative No: 7



Item No. : NAR:037

ITEM NAME: Homestead, "Killanoola"

Former or other names:

LOCATION:

Address: off Naracoorte-Penola

Road

Allotment:

Section :

Hundred : Robertson

County : Robe

L. G. A. : Naracoorte

S. H. P. Region: 6

A.M.G., Ref. Z: 54 N: 5887500

E: 470300

TYPE OF ITEM:

Description: Homestead

Subject: 4.01

Period: 1836-1850

Date: 1847 -Condition: Well Kept

Architect: Builder:

STATUS State Heritage List:

National Estate

National Trust

HERITAGE SIGNIFICANCE

RECOMMENDATION: State (Original Cottage)

Description:

Random coursed stonework with corrugated galvanized iron gable ended and hipped roof, extending into a hipped verandah. French doors open onto a raised verandah. Stone cottage incorporated and attached to main building. Cottage has timber shingles under its iron roof. Stone half cellar in garden.

Run taken up in 1846 after Thomas Seymour's pioneering crossing of the Ninety Mile Desert with R.H. Rhodes. Thomas soon joined by his brothers and father Henry. "Killanoola" suffered from flooding. Henry added to his holdings "Mount Benson" Station, which had the problem of 'coast disease'; by alternating stock between the holdings the Seymours maintained their flocks and herds. Much of "Killanoola" was taken by T.S. Ryder in the 1890's, but the homestead portion remained with the Seymour family until recently. The cottage of 1847 survives, with a house from the turn of the century.

Report Text:

REFERENCES: R. Cockburn, "Pastoral Pioneers" Vol. II p. 85

J. Murdoch & H. Parker, "History of Naracoorte" p. 64

Verbal: Peter De Garis

PHOTOGRAPHS:

Slide No : 6/20, 21

Film No : 4

Negative No: 28



REGION 6 : SOUTH EAST

South Australian Heritage Act 1978-80:

Item No. : NAR:038

ITEM NAME: Shearing Shed, "Killanoola"

Former or other names:

LOCATION:

TYPE OF ITEM:

Address: off Naracoorte-Penola

Description: Shearing shed

Road

Subject: 4.01

Allotment:

Period:

Section :

Date:

Condition: Fair

Hundred : Robertson

Architect: Builder:

County : Robe

L. G. A. : Naracoorte

S.H.P. Region: 6

STATUS State Heritage List:

A.M.G., Ref. Z: 54 N: 5886950

National Estate

National Trust

E: 470350

HERITAGE SIGNIFICANCE

RECOMMENDATION: Local

Description:

Random rubble stonework and corrugated galvanized iron additions. Corrugated galvanized iron gable ended roof.

Refer to : NAR: 037:401.

Report Text:

REFERENCES: R. Cockburn, "Pastoral Pioneers" Vol. II p. 85


J. Murdoch & H. Parker, "History of Naracoorte" p. 64

Verbal: Peter De Garis

PHOTOGRAPHS:

Slide No : 6/25 Film No : 4

Negative No: 31



REGION 6 : SOUTH EAST

Item No. : NAR:039

ITEM NAME: Shearers' Quarters, "Killanoola"

Former or other names:

LOCATION:

Address: off Naracoorte-Penola

Road

Allotment:

Section

Hundred : Robertson

County : Robe

L.G.A. : Naracoorte

S.H.P. Region: 6

A.M.G., Ref. Z: 54 N: 5887050

E: 470400

TYPE OF ITEM:

Description: Outbuilding

Subject: 4.01

Period:

Date:

Architect:

Builder:

STATUS State Heritage List:

National Estate

Condition: Fair

National Trust

HERITAGE SIGNIFICANCE

RECOMMENDATION: Local

Description:

Random coursed stonework with Mount Gambier limestone quoins. Corrugated galvanized iron hipped roof. Multi-paned double hung sash windows.

Not the earilest shearers' quarters, of which a chimney is still visible. Refer to : NAR:037:401.

Report Text:

REFERENCES: R. Cockburn, "Pastoral Pioneers" Vol. II p. 85

J. Murdoch & H. Parker, "History of Naracoorte" p. 64

Verbal: Peter De Garis

PHOTOGRAPHS:

Slide No : 6/23, 24

Film No : 4 Negative No: 30

REGION 6 : SOUTH EAST

Item No. : NAR:040

ITEM NAME: Outbuilding, "Killanoola" Former or other names: Blacksmith's Shop

LOCATION:

TYPE OF ITEM:

Address: off Naracoorte-Penola

Description: Outbuilding

Road

Subject: 4.01 Period:

Allotment: Section

Dates

Condition: Dilapidated

Hund red : Robertson Architect:

County : Robe

Builder:

L.G.A. : Naracoorte

STATUS State Heritage List:

S. H. P. Region: 6

National Estate

A.M.G., Ref. Z: 54 N: 5887500

National Trust

E: 470250

HERITAGE SIGNIFICANCE

RECOMMENDATION: Local

Description:

Random rubble stonework with timber lintels above openings. Corrugated galvanized iron hipped roof over timber shingles. Stone addition on rear of building (bitch's box).

Refer to : NAR:037:401.

Report Text:

REFERENCES:

Verbal: Peter De Garis

PHOTOGRAPHS:

Slide No : 6/22

Film No : 4

Negative No: 29

Archival No:



Date: 1983

REGION 6 : SOUTH EAST

Item No. : NAR:041

ITEM NAME: Homestead, "Naraccorte Station"

Former or other names:

LOCATION:

Address: off Stewart Street,

Naracoorte

Allotment: Section

Hundred : Naracoorte

County : Robe

L.G.A. : Naracoorte

S. H. P. Region: 6

A.M.G., Ref. Z: 54 N: 5910100

E: 475650

TYPE OF ITEM:

Description: Homestead

Subject: 4.01

Period: 1890-1900

Date: 1891

Condition: Well Kept

Architect:

Builder: Platt and Marshall

STATUS State Heritage List:

National Estate

National Trust : Recorded

HERITAGE SIGNIFICANCE

RECOMMENDATION: State

Description:

Random coursed stonework with painted dressed stone quoins. Corrugated galvanized iron hipped roof and concave hipped verandah. Verandah has simple lacework. Double hung sash windows and front door has fanlight and sidelights. Symmetrical dressed stone chimneys. Symmetrical front elevation.

In 1842 George Ormerod took up the "Naracoorte Run" and built a hut on the banks of the Naracoorte Creek. A portion of the property was sold to William MacIntosh in 1845, who then established the town of Kincraig. By the mid 1850's Ormerod sold the remainder of the land to MacIntosh and in about 1862 it was sold to Thomas Magarey. Magarey built the present homestead.

Report Text:

REFERENCES: R. Cockburn, "Pastoral Pioneers" I pp. 166, 167 II p. . 20, 150 J. Murdoch & H. Parker, "History of Naracoorte" pp. 47, 48

Verbal:

PHOTOGRAPHS: Slide No : Film No : 4 Negative No: 37



REGION 6 : SOUTH EAST

South Australian Heritage Act 1978-80:

Item No. : NAR:042

ITEM NAME: Two Storey Building, "Naracoorte Station"

Former or other names:

LOCATION:

Address: off Stewart Street,

Naracoorte

Allotment:

Section :

Hundred : Naracoorte

County : Robe

L.G.A. : Naracoorte

S. H. P. Region: 6

A.M.G., Ref. Z: 54 N: 5910100

E: 475650

TYPE OF ITEM:

Description: Outbuilding

Subject: 4.01

Period:

Date:

Condition: Well Kept

Architect: Builder:

STATUS State Heritage List:

National Estate

National Trust

HERITAGE SIGNIFICANCE

RECOMMENDATION: State

Description:

Random coursed stonework with painted dressed stone quoins. Corrugated galvanized iron hipped roof. Multi-paned double hung sash windows. Doors on main elevation have pointed stone arches. Stone lintels above windows. Rendered plinth on front elevation. Symmetrical front elevation of Georgian proportions.

Refer to : NAR:041:401.

Report Text:

REFERENCES: R. Cockburn, "Pastoral Pioneers" I pp. 166, 167 II pp. 20, 150 J. Murdoch & H. Parker, "History of Naracoorte" pp. 47, 48

Verbal:

PHOTOGRAPHS: Slide No Film No Negative No: 35



REGION 6 : SOUTH EAST

Condition: Dilapidated

Item No. : NAR:043

ITEM NAME: Cottage, "Naracoorte Station"

Former or other names:

LOCATION:

TYPE OF ITEM:

Address: off Stewart Street,

Description: Cottage

Naracoorte

Subject: 4.01

Allotment:

Period: Date:

Section Hundred : Naracoorte

: Robe

Architect:

County L. G. A. : Naracoorte

Builder:

S. H. P. Region: 6

STATUS

State Heritage List: National Estate

A.M.G., Ref. Z: 54 N: 5910100

E: 475650

National Trust

HERITAGE SIGNIFICANCE

RECOMMENDATION: State

Description:

White painted random rubble stonework. Corrugated galvanized iron hipped roof extending into a raked verandah. Large stone chimney on north elevation. Possibly the first homestead/house on the land.

Refer to : NAR:041:401.

Report Text:

REFERENCES: R. Cockburn, "Pastoral Pioneers" I pp. 166, 167 II pp. 20, 150 J. Murdoch & H. Parker, "History of Naracoorte" pp. 47, 48

Date: 1983

Verbal:

PHOTOGRAPHS: Slide No : Film No : 4 Negative No: 34



REGION 6 : SOUTH EAST

Item No. : NAR:044

ITEM NAME: Cottage, "Naracoorte Station"

Former or other names:

LOCATION:

TYPE OF ITEM:

Address: off Stewart Street,

Description: Cottage Subject: 4.01

Naracoorte

Period:

Allotment: Section

Date:

Condition: Well Kept

Hundred : Naracoorte Architect:

: Robe County

Builder:

L. G. A. : Naracoorte

STATUS State Heritage List:

S. H. P. Region: 6

National Estate

National Trust

A.M.G., Ref. Z: 54 N: 5910100

E: 475650

HERITAGE SIGNIFICANCE

RECOMMENDATION: State

Description:

Random coursed stonework with painted stone quoins. Corrugated galvanized iron hipped roof. Multi-paned double hung sash windows. Symmetrical front elevation. Symmetrical dressed stone chimneys. Linked to main homestead.

Refer to : NAR:041:401.

Report Text:

REFERENCES: R. Cockburn, "Pastoral Pioneers" I pp. 166, 167 II pp. 20, 150 J. Murdoch & H. Parker, "History of Naracoorte" pp. 47, 48

Verbal:

PHOTOGRAPHS: Slide No : Film No : 4 Negative No: 36



Item No. : NAR:045

ITEM NAME: Sunday School, St. Andrews Presbyterian Church

Former or other names:

LOCATION:

Address: Church Street,

Naracoorte

Allotment:

Section :

Hundred : Naracoorte

County : Robe

: Naracoorte L.G.A.

S. H. P. Region: 6

A.M.G., Ref. Z: 54 N: 5909480

E: 476820

TYPE OF ITEM:

Description: School

Subject: 2.05

Period: 1850-1860

Date: 1858 - Condition: Well Kept

Architect: Builder:

STATUS State Heritage List:

National Estate

National Trust

HERITAGE SIGNIFICANCE

RECOMMENDATION: State

Description:

Stone walls of varying finishes from random rubble to square tuckpointed rubble with stone plinth. Stone segmental arch window to front, flat stone arches and timber lintel arches, pointed arched doorway with fanlight over door, single pnaed double hung windows. Gabled corrugated iron roof with timber finials.

'A vote was taken to see which denomination could provide a majority in terms of adherents and financial backing for obtaining a permanent minister. The Presbyterians, numbering in their ranks most of the landholders, had the majority [over the Anglicans]' (J. Murdoch & H. Parker) Thus it came about that Naracoorte's first church building was Presbyterian. William MacIntosh had given the land. It became a Sunday School after the much larger church of 1874 was built. The church of 185 is itself incorporated into the additions of 1905, 1928 and 1963.

Report Text:

REFERENCES: Rev. R.W. McLean, "The Story of the First One Hundred Years" J. Murdoch & H. Parker, "History of Naracoorte" p. 134

Verbal:

PHOTOGRAPHS: Slide No : Film No : 21 Negative No: 2



REGION 6 : SOUTH EAST

Item No. : NAR:046

ITEM NAME: Homestead, "Kay Park"

Former or other names:

LOCATION:

Address: Caves Road.

near Naracoorte

Allotment:

Section :

Hundred : Naracoorte

County : Robe

L.G.A. : Naracoorte

S. H. P. Region: 6

A.M.G., Ref. Z: 54 N: 5903150

E: 479200

TYPE OF ITEM:

Description: Homestead

Subject: 4.01

Period: 1860-1880

Date: Pre 1880 Condition: Well Kept

Architect: Builder:

STATUS State Heritage List:

National Estate : National Trust :

HERITAGE SIGNIFICANCE

RECOMMENDATION: Local

Description:

Several gabled roof sections all of painted random rubble, stone chimneys to older gabled walls at rear. New raked verandah with lacework supported on round galvanized iron posts. Stucco surrounds to triple front windows, octangonal multi-paned bay windows to side., six-paned double hung sash windows to rear section, fanlight over front door.

Property taken up by grandfather of present owner in 1880, when the front rooms of house already existed, built by or for a Mr. Davison. Present additions date largely from 1914. Original Naracoorte Racecourse was on property.

Report Text:

REFERENCES:

Verbal: Mrs. Dorothy Kay

PHOTOGRAPHS: Slide No :

Film No : 21

Negative No: 3,4,5



REGION 6 : SOUTH EAST

Item No. : NAR:047 ITEM NAME: Cottage Former or other names:

LOCATION:

Address: Old Cave Road,

near Naracoorte

Allotment:

Section :

Hundred : Naracoorte

County : Robe L. G. A. : Naracoorte

S. H. P. Region: 6

A.M.G., Ref. Z: 54 N: 5906250

E: 479000

TYPE OF ITEM:

Description: Cottage

Subject: 2.07

Period:

Dates

Condition: Dilapidated

Architect: Builder:

STATUS State Heritage List:

National Estate

National Trust

HERITAGE SIGNIFICANCE

RECOMMENDATION: Local

Description:

Small weatherboard cottage with rubble stone wall to gable end with dressed stone chimney. Raked verandah on tube stell posts with skillion roofed addition at rear. Six-paned double hung windows.

Report Text:

REFERENCES:

Verbal:

PHOTOGRAPHS: Slide No Film No : 21 Negative No: 6



REGION 6 : SOUTH EAST

Item No. : NAR:048

ITEM NAME: "La Eurana House"

Former or other names:

LOCATION:

Address: 32 Robertson Street.

Naracoorte

Allotment:

Section :

Hundred : Naracoorte

County : Robe

L. G. A. : Naracoorte

S. H. P. Region: 6

A.M.G., Ref. Z: 54 N: 5909740

E: 477000

TYPE OF ITEM:

Description: House

Subject: 2.07

Period:

Date:

Condition: Well Kept

Architect: Builder:

STATUS State Heritage List:

National Estate National Trust

HERITAGE SIGNIFICANCE

RECOMMENDATION: Local

Description:

Random coursed limestone with dressed stone quoins at corners and around windows and doors. Corrugated galvanized iron gable ended roof and single storey concave raised verandah. Verandah is reached by a flight of slate steps. Rendered plinth. Front door has fanlight and sidelights. Double hung sash windows. Dressed stone chimneys.

Report Text:

REFERENCES:

Verbal:

PHOTOGRAPHS:

Slide No : 6/15 : 4 Film No Negative No: 24



REGION 6 : SOUTH EAST

Item No. : NAR:049

ITEM NAME: Talapar Conservation Park (C158)

Former or other names:

LOCATION:

TYPE OF ITEM:

Address: off Naracoorte-Keith

Description: Conservation Park

Road

Subject: 1.05

Allotment:

Period:

Section : 373-4,402 Hundred : Glen Roy Date: Condition:

County : MacDonnell L.G.A. : Naracoorte Architect: Builder:

S.H.P. Region: 6

STATUS State Heritage List:

A.M.G., Ref. Z: 54 N: 5936000

National Estate : Listed

E: 452000

National Trust :

HERITAGE SIGNIFICANCE

RECOMMENDATION: State

Description:

Approximate Area of Conservation Park - 494 hectares.

Date of Establishment - 1977.

Report Text:

REFERENCES: National Parks and Wildlife Act : Reserves - South Australia Area Statement (As at June, 1982)

Verbal:

PHOTOGRAPHS:

Slide No :

Film No :

Negative No:

REGION 6 : SOUTH EAST

Item No. : NAR:050

ITEM NAME: Grass Tree Conservation Park (C127)

Former or other names:

LOCATION:

TYPE OF ITEM:

Builder:

Address: off Naracoorte-Keith

Description: Conservation Park

Subject: 1.05 Road

Period:

Allotment: Section : 451 Date:

Condition: Hundred : Hynam Architect:

County : MacDonnell

L. G. A. : Naracoorte

STATUS S. H. P. Region: 6 State Heritage List:

A.M.G., Ref. Z: 54 N: 5922000 National Estate : Listed

National Trust E: 473000

HERITAGE SIGNIFICANCE

RECOMMENDATION: State

Description:

Approximate Area of Conservation Park - 16 hectares.

Date of Establishment - 1972.

Report Text:

REFERENCES: National Parks and wildlife Act : Reserves - South Australia Area Statement (As at June, 1982)

Verbal:

PHOTOGRAPHS:

Slide No

Film No

Negative No:

REGION 6 : SOUTH EAST

Item No. : NAR: 051

ITEM NAME: Mullinger Swamp Conservation Park

Former or other names:

LOCATION:

TYPE OF ITEM:

Address: Kybybolite-Frances

Description: Conservation Park

Road, near Kybybolite

Subject: 1.05

Allotment:

Period:

Section : 681

Date: Condition:

Hundred : Binnum
County : MacDonnell
L.G.A. : Naracoorte

Architect: Builder:

S. H. P. Region: 6

STATUS State Heritage List:

A.M.G., Ref. Z: 54 N: 5921250

National Estate : Listed

E: 497000

National Trust :

HERITAGE SIGNIFICANCE

RECOMMENDATION: State

Description:

Approximate Area of Conservation Park - 14 hectares.

Date of Establishment - 1976.

Report Text:

REFERENCES: National Parks and Wildlife Act : Reserves - South Australia Area Statement (As at June, 1982)

Verbal:

PHOTOGRAPHS:

Slide No :

Film No :

Negative No:

REGION 6 : SOUTH EAST

Item No. : NAR:052

ITEM NAME: Hacks Lagoon Conservation Park (C126)

Former or other names:

LOCATION: TYPE OF ITEM:

Address: off Naracoorte-Penola Description: Conservation Park

Road, near Struan Subject: 1.05

Allotment: Period:

Section : 249 Date: Condition:

Hundred : Robertson Architect:
County : Robe Builder:

L.G.A. : Naracoorte

S.H.P. Region: 6 STATUS State Heritage List:

A.M.G., Ref. Z: 54 N: 5894000 National Estate : Listed

E: 475000 National Trust :

HERITAGE SIGNIFICANCE

RECOMMENDATION: State

Description:

Approximate Area of Conservation Park - 193 hectares.

Date of Establishment - 1967.

Refer to : NAR: 054:105 (Bool Lagoon Game Reserve (G2)).

Report Text:

REFERENCES: National Parks and Wildlife Act : Reserves - South Australia Area Statement (As at June, 1982)

A.C. Robinson & G.M. Rowberry, "National Parks" in M. Tyler et al, NATURAL HISTORY OF THE SOUTH EAST pp. 231-232

Verbal:

PHOTOGRAPHS:

Slide No :

Film No :

Negative No:

REGION 6 : SOUTH EAST

Item No. : NAR:053

ITEM NAME: Mary Seymour Conservation Park (C169)

Former or other names:

LOCATION: TYPE OF ITEM:

Address: off Naracoorte-Penola Description: Conservation Park

Road, near Struan Subject: 1.05

Allotment: Period:

Section: 199, 200, 365 Date: Condition:

Hundred : Robertson Architect:
County : Robe Builder:

L.G.A. : Naracoorte

S.H.P. Region: 6 STATUS State Heritage List: A.M.G., Ref. Z: 54 N: 5887000 National Estate

E: 473000 National Trust

HERITAGE SIGNIFICANCE

RECOMMENDATION: State

Description:

Approximate Area of Conservation Park - 339 hectares.

Date of Establishment - 1980.

The Mary Seymour Conservation Park consists of two areas; low lying scrubland and forested undulating ranges. The low lying areas, which are subject to inundation, are covered with Prickly Tea-tree (Melaleuca neglecta), Silver Banksia and Needlebush (Hakea nodosa), whilst the range areas have Brown Stringybark and Pink Gum, with an understorey of Bracken and Yacca. The park has an area of swamp which is surrounded by River Red Gum, South Australian Blue Gum and Pink Gum. Within this are twenty nine varieties of waterbirds have been recorded, of which 22 are known to use the area for breeding. These include the Brolga, three species of Rails, the Australiasian Bittern and the Whiskered Tern. This use of the park for breeding by waterbirds makes it the third most important wetland area in the South East.

Report Text:

REFERENCES: National Parks and Wildlife Act: Reserves - South Australia Area Statement (As at June, 1982)

A.C. Robinson & G.M. Rowberry, "National Parks" in M. Tyler et al, NATURAL HISTORY IN THE SOUTH EAST p. 231

Verbal:

PHOTOGRAPHS:

Slide No

Film No :

Negative No:

Item No. : NAR:054

ITEM NAME: Bool Lagoon Game Reserve (G2)

Former or other names:

LOCATION: TYPE OF ITEM:

Address: off Naracoorte-Penola Description: Game Reserve

Road, near Struan Subject: 1.05

Allotment: Period:

Section: 223-4, 323, 356 Date: Condition:

Hundred : Robertson Architect:
County : Robe Builder:

L.G.A. : Naracoorte

S.H.P. Region: 6 STATUS State Heritage List:

A.M.G., Ref. Z: 54 N: 5892000 National Estate : Listed

E: 473000 National Trust :

HERITAGE SIGNIFICANCE

RECOMMENDATION: State

Description:

Approximate Area of Game Reserve - 2,690 hectares.

Date of Establishment - 1967.

This Game Reserve together with the Hacks Lagoon Conservation Park constitute the largest area of swampland in the South East. The area is covered by a series of saucer-shaped lakes, which are bounded by high banks, called lunettes. The vegetation that exists in this open swamp-land includes areas of Water Ribbons, Reeds and Bullrushes, with an area of Saltwater Paperbark. This area also regulates the flow of floodwaters down the Mosquito Creek, with the construction of inlet and outlet drains. The lagoons of this area are designed to be a drought refuge for waterbirds in south-eastern Australia and are now the only area where large numbers of Brolgas can be seen. Within the area seventy-five species of waterbirds have been recorded, of which 63% use the area for breeding and in good years 10,000 Ibis breed in the Paperbark area. The Bool Lagoon Game Reserve is also used for duck shooting and conflicts have occurred between the duck shooters and the conservation requirements of the Game Reserve.

Report Text:

REFERENCES: National Parks and Wildlife Act: Reserves - South Australia Area Statement (As at June, 1982)

A.C. Robinson & G.M. Rowberry, "National Parks" in M. Tylevet al, NATURAL HISTORY OF THE SOUTH EAST pp. 231-232

Verbal:

PHOTOGRAPHS:

Slide No :

Film No :

Negative No:

Item No. : NAR:055

ITEM NAME: Naracoorte Caves Conservation Park (C82)

Former or other names:

LOCATION:

Road

Allotment:

Section : See Description Hundred : See Description

County : Robe

L. G. A. : Naracoorte

S. H. P. Region: 6

A.M.G., Ref. Z: 54 N: 5901000

E: 482000

TYPE OF ITEM:

Address: off Naracoorte-Penola Description: Conservation Park

Subject: 1.05

Period:

Date: Condition:

Architect: Builder:

STATUS State Heritage List:

National Estate : Listed

National Trust

HERITAGE SIGNIFICANCE

RECOMMENDATION: State

Description:

Approximate Area of Conservation Park - 285 hectares.

Date of Establishment - 1917.

Section Nos. : 466,647/392,395-8,487,499,502-4/358

Hundreds : Jessie/Joanna/Robertson

The Naracoorte Caves Conservation Park covers an area containing 16 of about 60 known caves in the Cave Range, which extends some 25 km. The major caves include the Blanche Cave, the Victoria Cave, the Alexandra Cave, the Bat Cave and the Cable Cave. The park is covered by extensive areas of natural vegetation, including an open scrubland of Dryland Tea-tree, an open forest of Brown Stringybark and a River Red Gum woodland along the path of the Mosquito Creek. The fauna of the park includes populations of the Sugar Glider (Petaurus breviceps), the Forest Raven (Corvus tasmanicus) and the Brush-tailed Phascogale (Phascogale tapoatafa). This last mammal is know very rare in South Australia. Refer also to : NAR:008:105.

Report Text:

REFERENCES: National Parks and Wildlife Act : Reserves - South Australia Area Statement (As at June, 1982)

A.C. Robinson & G.M. Rowberry, "National Parks" in M. Tyler et al, NATURAL HISTORY OF THE SOUTH EAST pp. 232-233

Verbal:

PHOTOGRAPHS:

Slide No

Film No

Negative No: